

Plants and plant communities of Strangford Lough islands

Jake Dalzell



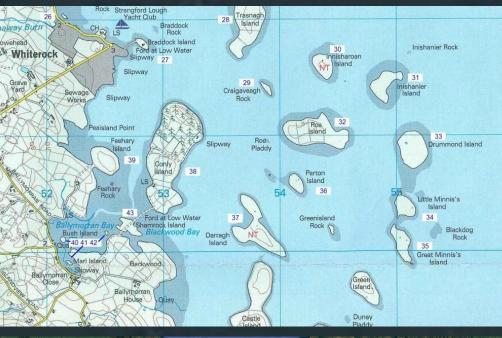


Darragh: H7b with Erica cinerea, Zygaena filipendulae nectaring on Achillea ptarmica, Macroglossum larva on Galium.

Introduction

- Strangford Lough is a large sea lough in Vice-county H38 (Down), in the North-East of Ireland. Formed by glaciation, it has many iconic drumlin islands.
- These are of conservation importance, especially for their grassland and saltmarsh, and for birds and seals. However, the flora is poorly studied, if at all.
- Agricultural improvement on the mainland has led to these islands becoming refugia for many grassland species (such as Linum catharticum, Euphrasia nemorosa).
- I recorded the plants and NVC plant communities of eleven islands around the townland of Ballymorran, which can be grouped by what grazes them:

	None	Craigaveagh, Parton, Shamro
	Geese	Inisharoan
	Sheep	Green
	Geese, Sheep	Inishanier, Roe
	Geese, Cattle	Drummond, the Minnis's
	Sheep, Cattle	Darragh
/	Rock Strangford Lough	/ July 10 The Control of the Control





Methods

Surveying

- Plants were recorded in March, July, August, and September of 2022.
- Each island was visited at least once between July and September.

Mapping

- Between July and September, the islands were surveyed with 2×2m quadrats following the NVC.
- These data and satellite imagery were used to classify and map the plant communities on each island.

Species richness and area

- The number of plant taxa (species-level and above) present on each island was calculated. Uncertain IDs were excluded.
- The area of each island was measured using Google Earth.
- Analysis was done in R and plots produced with the ggplot2 package.
- Maps were created in GIMP.



Kayaking

- Accessibility is likely one of the reasons these islands have been under-studied.
- I kayaked out to the islands, which is much cheaper, easier, and lower-impact than using any other kind of boat.
- I brought my notebooks, field guides, camera, food, and other equipment out in a drybag which fits behind the seat.
- This is a great way to do fieldwork I'd recommend it! Many other islands could be surveyed this way without the need for a larger boat.

Area and Species richness

• Species richness correlates with the area of the island, with a linear relationship when the values are log-transformed (fig. 1; $R^2 = 0.8356$, $F_{1.9} = 45.74$, p < 0.0001). Residual



Fig. 1: log-log graph of island species richness and area

variance is undoubtedly at least partially caused by differences in grazing, although the sample size is too small to test these effects. It would be particularly interesting to see whether Darragh is an outlier for its size, and whether sheep-grazed islands are significantly less diverse.



Plantago, Centaurea and Potentilla on Great Minnis


Plant communities on the islands

- are interspersed with bramble and blackthorn scrub, and the ground flora in grassland (MG5e). Darragh.
- On the islands where geese graze and other quite odd, possibly due to high soil nitrogen lower saltmarsh. sphondylium, Oenanthe crocata, and elatius and Holcus lanatus also abundant.



Persicaria maculosa and Rorippa palustris on Drummond

- The islands are dominated by grassland, This grassland community appears to mostly with MG1 and MG5 being prominent. These correspond to the Centaurea nigra subcommunity of *Arrhenatherum elatius*
- some of this is quite rich, especially on Saltmarsh is also present on some of the islands; on Shamrock there is a very clear gradation from *Festuca arundinacea*birds nest, the plant communities can be dominated MG12 through the upper and
- and selective grazing by geese. The sward The ponds have a wide range of plants here is open and dominated by *Heracleum* growing in water and mud, with *Persicaria* maculosa often dominant.
- Centaurea nigra, with Arrhenatherum There are also iris beds and rush pasture, with Juncus acutiflorus commonly present.



Darragh island management

- the Lough (Lister & Alexander, 1999). This impacting flowering and seed production. species-rich grassland and prevent succession to scrub, which was seen as a threat at the time.
- Since the management plan was published, the goats have been removed and replaced • With changes in management, scrub could with sheep, which are present all year round. Winter cattle grazing has continued.
- Darragh Island (fig. 3) is owned by the With current management, brambles and National Trust and has a management plan bracken have continued to invade the which was published in 1999, following species-rich grassland. Many grassland biological surveys of Trust-owned land on species are selectively grazed by sheep,
- plan recommended the continuation of Orchis mascula was last seen in the 1980s winter cattle grazing "with a few goats (Brown, pers. comm. August 2022). There present all year" in order to maintain has been a similar decline in Dactylorhiza fuchsii between 2016 and 2022, from tens of flowering individuals to none (personal observation). Selective grazing by sheep seems a likely culprit.
 - be reduced without harming grassland plants.



Fig. 2: plant communities of Roe Island. Scale bar = 100m.

Conservation on the islands

- The majority of the islands are part of the Strangford Lough (Part 3) ASSI and are managed for species-rich grassland and birds to varying degrees of success. However, most of Roe Island (fig. 2) is not part of any ASSI and is ignored as a species-rich grassland in Down.
- Livestock farming on the islands is entirely dependent upon the National Trust to ferry animals. This service aims to "control the growth of scrub and providing excellent habitat for local wildfowl and migrating birds to thrive" (National Trust, 2020). However, current management on many of the islands is suboptimal for species-rich grassland and other habitats.
- Several of the islands, particularly Roe and Green, are dominated by species-poor Holcus and Arrhenatherum swards to the exclusion of other
- Changing grazing regimes to encourage grassland species would benefit the wildlife of all of the islands greatly. Undertaking regular monitoring and making evidence-based conservation decisions would be a fantastic change to their management.

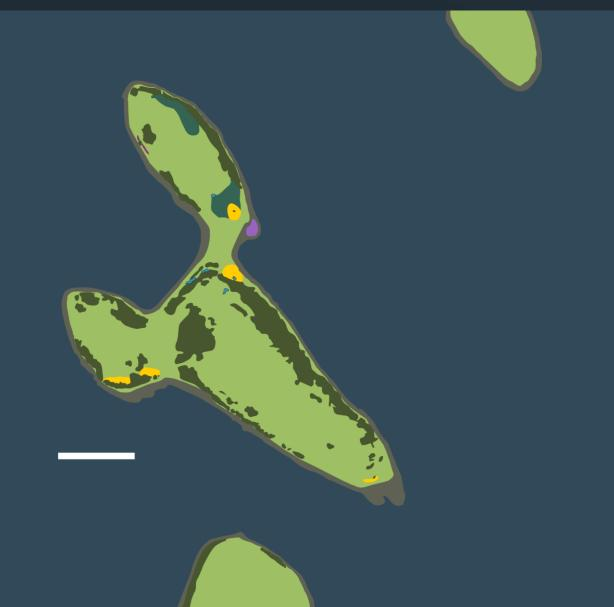


Fig. 3: plant communities of Darragh Island. Scale bar = 100m.