Berwickshire

BSBI

Botanical Site Register

Provisional edition 2011

Michael E Braithwaite

As Vice-county Recorder for the Botanical Society of the British Isles

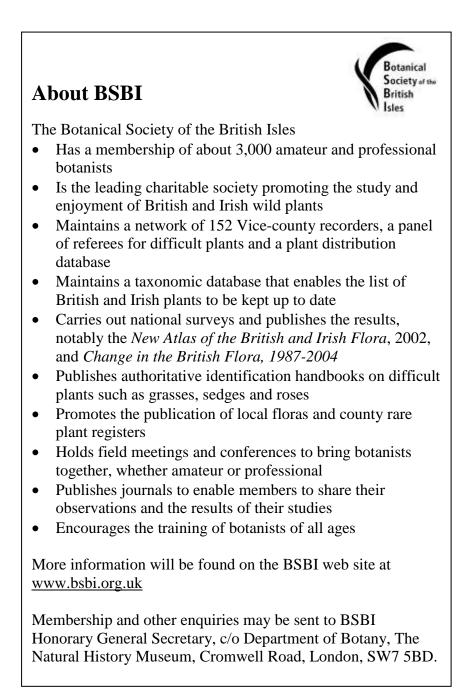
A definitive edition was completed in 2013, incorporating fieldwork for 2012 and 2013 and adding detailed OS maps of the individual sites. For OS copyright reasons, this edition is only available as a printed book. At this date a few copies remain available for issue on application to the author. MEB – 11 June 2020

Privately circulated by M E Braithwaite,

Clarilaw Farmhouse, Clarilaw, Hawick, Roxburghshire, TD9 8PT

Text and compilation © M E Braithwaite 2011

Printed by Printondemand-worldwide, Peterborough, PE2 6WA



Contents

	Page
Introduction	5
Explanatory Notes	6
Overview of the botanical interest of Berwickshire	10
Hectad summary	12
Maps summarising the data in the Site register	13
Hectad maps with location of botanical sites	15
Hectad descriptions and Site register	39
Table of the site frequency of rare or scarce species	290
Table of the frequency of axiophytes at 1km scale	296
Table of extinct species	298
Table of SSSIs	300
CRPR errors	301
Circulation list	302
Index of Sites	303
Index of Hectads	308

Acknowledgements

Access

The writer acknowledges with deep gratitude the remarkable tolerance he has enjoyed in his recording activities from landowners and land managers. Permission for access has been sought and granted for in-bye land away from footpaths but has been enjoyed as a privilege on more open land. The inclusion of records from a site must not be taken as an open invitation to visit.

Recorders

This botanical site register would not have been possible without the contributions of generations of fellow botanists. Those who have helped in recent years include my wife Paddy, Luke Gaskell and Dr David Long. Neighbouring vice-county recorders who have contributed include Dr Roderick Corner and David McCosh. Jackie Muscott has often been accompanied on her visits by fellow members of the Edinburgh Natural History Society. The Berwickshire Naturalists' Club has also given valuable support. A number of visiting botanists have studied the aquatic flora of the river Tweed. The most recent of these have been Richard Lansdown and Timothy Pankhurst with Jane Croft and Dr Christopher Preston slightly earlier and before them Dr Nigel Holmes. Christopher Badenoch was very active across Berwickshire as a whole in the 1970's and 1980's as was Dr Albert Long as vice-county recorder in the 1950's and 1960's. This is not the place to celebrate earlier botanists except to record the outstanding contribution of Dr George Johnston in his two nineteenth century Floras and by inspiring so many fellow naturalists.

Introduction

The circulation of this County Botanical Site Register (CBSR) for the Vice-county of Berwickshire VC 81 is part of a national initiative by BSBI to disseminate key plant data for conservation purposes.

The concept of a County Rare Plant Register (CRPR) has been widely accepted and a sizable minority of vice-counties now have one. All known populations of rare or scarce species are listed by species. A printed CRPR is very useful to Vice-county Recorders and other active recorders but rather less so for conservation as so many queries are site-related rather than species-related. So the next step is to supplement the CRPR with an Excel table of the data. This can be used in various ways. The table itself can be sorted by site as well as by species but the table can also be linked to Google Earth so that markers for all populations of rare or scarce species at a site are displayed against an air photograph. That makes the CRPR a more accessible resource, especially if the user supplements what is seen on the computer screen with the relevant species accounts in a printed version.

Such a project is enough for many of us BSBI Vice-county Recorders for the present, but I have had a CRPR for a few years, have started a new cycle of recording in Berwickshire and have felt myself short-changed. What I need before I revisit a site of known botanical interest is a table of what I should be looking out for, so I can re-record the rare or scarce species populations in as much detail as before, or in greater detail. So each year I have decided which hectads (10km squares) to resurvey in the coming season and have prepared the tables I need for each site. The tables for each hectad have been updated at the end of the recording season. I have developed a system to do this and have liked the result, refining the concept by stages. Although the resurvey was only a little over half complete at the end of 2010, I felt a need to push through the project to completion on a provisional basis while I had momentum and this CBSR is the result.

I have added various extras to make the hectad descriptions and site register more interesting and plan to add more overall analysis for the vice-county as a whole in a later edition when the resurvey cycle is complete. I detail the contents of the CBSR in the explanatory notes that follow. A CD with a PDF of this CBSR is supplied with this book. It excludes the Ordnance Survey maps for copyright reasons. The CD also contains an Excel table of the underlying data in the tables of rare or scarce species. Although I retain the copyright of the text, I encourage the use of this resource on paper or electronically for conservation and research purposes as long as its source is acknowledged as '*Berwickshire BSBI Botanical Site Register*, M E Braithwaite, 2011'.

It is hoped that this CBSR taken together with the *Berwickshire Rare Plant Register 2004* will also be of scientific value as contributions to our knowledge of the flora of Berwickshire.

Michael Braithwaite

March 2011

Explanatory Notes

Hectad descriptions and Site register for each hectad (index at back of book) contain

- Descriptive account
- > Table of sites of botanical interest, with those of significant interest highlighted in bold
- Site accounts (see below) with species tables and species lists
- Accounts for populations of rare or scarce species that do not fall within sites of botanical interest, divided between arable habitats and others.
- > Map of sites (all hectad maps are grouped together).

Site accounts contain

- Monad GRs to define the site roughly
- Site rating, based on botanical interest only (see below)
- Summary of habitats. The habitats are described informally without adhering to any prescribed classification
- Table of populations of rare or scarce species (see below)
- List of charophytes with similar detail
- List of selected axiophytes (habitat indicator species) with 6 fig GRs
- List of other axiophytes
- List of intrusive neophytes
- List of former rare or scarce species with GR, date of last record and recorder
- ▶ List of former charophytes with GR, date of last record and recorder.

Tables of populations of rare or scarce species contain

- Column 'S' indicates by an asterisk * where a population falls in a SSSI. As site boundaries do not necessarily coincide with SSSI boundaries this category may apply to some populations within a site but not to others
- Species. Introduced populations are shown by enclosing the species name in square brackets []. Archaeophytes are shown as introduced if strongly associated with gardens
- Population size, where known
- All 6 fig GRs are listed for each rare or scarce species to define populations at 100m scale. All grid references in Berwickshire fall within the 100km square NT, so NT is omitted
- 10m scale detail, where known, is added using a 2-digit 10m cell convention. Thus the grid reference NT63264259 is listed as 632425, cell 69. Up to three cells are listed per 6 fig GR If there are more than three, the number of cells is given in the population column
- > Year last recorded
- Recorder (see below)
- ➢ Comment

Arable Weeds

Arable species do not fall neatly into sites, not least because they may only flower and fruit when cropping is suitable. They are dealt with as a separate group for each hectad.

Coverage

Coverage is far from complete. No attempt has been made at any period in time to record a species list for every monad (1km square) in Berwickshire. Instead a sample approach has been adopted, focussing particularly on sites that appeared likely to hold habitats of interest. The 1987-1999 survey was much less intensive than the yet-incomplete resurvey in 2007-2010. One of the consequences of sample coverage is that the lists of axiophytes for some sites may be very incomplete, giving a false impression of low botanical interest. Such bias is countered to some extent by enhancing the site rating to reflect a best guess of their true botanical interest.

Site boundaries

No attempt has been made to define site boundaries rigorously as they are difficult and potentially contentious, not least because many sites are a series of good habitat patches within much less favourable habitat.

Some consistency has been sought in dividing the more open parts of the countryside into sites of botanical interest. Most sites are less than 1km² in area and the more or less linear sites are often around 2km in length. The coast and riversides may be divided into 1km or 2km sections bounded by 1km grid lines. Large sites, such as St Abbs Head and Dogden Moss, are divided into sections. Where a site spans two hectads the hectad boundary is respected, so the site will be listed in both hectads. Some sites are left as two sections, one for each hectad, but where this would be absurd the detail is brought together in one of the hectads leaving just a cross reference in the other hectad.

Towns and villages are listed as sites, though their botanical interest is almost always rated as fragmentary, as they may be refugia for scarce arable weeds and other archaeophytes.

Site ratings

Sites are rated between 0 and 5 as follows:

Habitat outstanding ♥♥♥♥ Habitat excellent ♥♥♥ Habitat fine ♥♥♥ Habitat good ♥♥ Habitat moderately good ♥ Habitat fragmentary Habitat lost

The site ratings can only be a rough guide. It can be invidious to try to compare a very species-rich site that is so small that it is intrinsically difficult to conserve with a relatively species-poor site that contains a large area of habitat in good condition. Species-richness, size and cohesion as a landscape feature are some of the factors that have been taken into account in the ratings.

Species selection

- Rare or scarce species are as defined in the CRPR. Subspecies are distinguished but not varieties. Hybrids are only included where they disperse vegetatively to such an extent that they behave much as species do. All nationally rare or scarce species are included together with locally rare or scarce species, defined as occurring in ten or fewer sites in Berwickshire or likely to decline to that frequency in the near future
- Some rare or scarce species are now known from many more sites than when they were classified as such in the CRPR. *Euphrasia micrantha* is one of these, as it has been found to have recently become abundant alongside some forestry tracks. As this is an ongoing survey, no revisions to status have yet been made, but a summary table is supplied of the number of sites in which each species is now known
- Microspecies of the genera *Hieracium*, *Rubus* and *Taraxacum* are excluded. The hectad descriptions mention some of the sites that are rich in *Hieracia*
- All charophytes (stoneworts) present in Berwickshire qualify as rare or scarce. They are listed separately from the vascular plants
- Axiophytes are those species that are good indicators of individual habitats of conservation concern, rather than generalists present in a variety of habitats. Very widespread species such as *Calluna vulgaris* are excluded
- Selected axiophytes are those axiophytes that I and fellow botanists have recorded mainly at 100m scale rather than 1km scale because they seem to us to be notable for various reasons, usually because they are relatively scarce both in Berwickshire and nationally. These include the species treated in full in the CRPR but classified as Not Berwickshire Scarce or as Berwickshire Fine
- The selection of the list of intrusive neophytes is subjective. Some intrusive neophytes are only a problem in some sites. For example *Rosa rugosa* is sometimes a problem at the coast but seldom inland.

Nomenclature

Vascular plants follow the *New Atlas of the British Flora*, 2002, which in turn follows Stace's *New Flora of the British Isles*, 2nd edition 1997. Synonyms with Stace's *New Flora of the British Isles*, 3rd edition 2010 are given in the summary tables. Charophytes follow Bryant, Stewart and Stace 2002. Latin names are used throughout as the format adopted makes it impracticable to add English names. English names are listed in the Berwickshire CRPR 2004.

Status

- Native species are included
- Archaeophytes, species thought not to be native in Berwickshire but to have been present in the county before 1500, are included. Many arable weeds fall in this category
- Neophytes, species thought to have only been present in Berwickshire since 1500 or later, are usually excluded, though some are mentioned in the hectad descriptions
- > Casual occurrences of qualifying species are included with appropriate comment
- Planted or sown occurrences of qualifying species are included with appropriate comment. These are mainly trees and shrubs with some sowings of wildflower mixes.
- There is no clean division between these classes for individual species. Some species usually or always occur as casuals, for others the former native distribution is almost wholly obscured by introductions. As far as possible, populations with problematic status have appropriate comment added.

Date-classes included in the tables of rare or scarce populations and lists of axiophytes

- For hectads that have been resurveyed in 2007-2010, records before 1987 are generally excluded. For these hectads, populations that were recorded in 1987-1999 but not refound in 2007-2010 are treated subjectively. Some are relegated to former populations while others are retained, being those which are considered likely to have been overlooked or which were not revisited. A few much older records are retained with an explanatory comment
- For hectads last systematically surveyed in 1987-1999 there is much more variation. Records from 1979-1986, or earlier, may be retained where there has not been more recent coverage. However many populations of rare or scarce species were resurveyed across the vice-county as a whole in 2000-2004 in preparation for the CRPR, so the number of older records retained is relatively modest
- > The same principles are applied to the lists of axiophytes, but less rigorously.

Recorders

In the tables of rare or scarce species for each site there is a column for initials of the recorders. Those who have contributed large numbers of records are identified below, for all others the surnames are added in the comment column. In the case of field meetings of clubs and societies, the initials of leader is given wherever possible as well as the initials of the club or society. Records attributed to the Scottish Wildlife Trust refer to survey teams contracted by SWT.

Initials	Recorder
AGL	Dr Albert Long
BNC	Berwickshire Naturalists' Club
BSBI	Botanical Society of the British Isles
COB	Christopher Badenoch
DGL	Dr David Long
DJMcC	David McCosh
ENHS	Edinburgh Natural History Society
LWG	Luke Gaskell
MEB	Michael Braithwaite
NTHH	Dr Nigel Holmes
PFB	Patricia Braithwaite
RVL	Richard Lansdown
RWMC	Dr Roderick Corner
SWT	Scottish Wildlife Trust
TJP	Timothy Pankhurst

Definitions of scale

- NT defines the 100km square in the National Grid in which Berwickshire falls
- Hectad 10km square in the National Grid
- Monad 1km square in the National Grid
- 6 fig GR 100m square in the National Grid
- 8 fig GR 10m square in the National Grid

10m cell – linked to a 6 fig GR, defined by the fourth and eighth numeral in an 8 fig GR

Overview of the Botanical Interest of Berwickshire

The hectad descriptions in this CBSR give very detailed accounts of the scarcer species present in the vice-county but there is only modest landscape-scale description of the countryside. I do not seek to expand on that here as this CBSR is not intended to be a full Flora of Berwickshire, it is a register of the localities of individual species with its objectives limited accordingly. Nevertheless a few words by way of an overview seem desirable (a slightly fuller account was published in *The Botanist in Berwickshire*, 1990, pp 7-12). The maps summarising the data in the site register should be referred to conjunction with this overview.

Berwickshire is not a county with a rich flora by national or international criteria. But it has much countryside that a botanist can find it rewarding to visit and I would argue that it is an excellent study area for those seeking to sample the issues faced by our British flora in the face of man's depredations.

Berwickshire is situated approximately in the centre of Britain in a north-to-south direction, and so escapes the bias implicit in studies of botanically-rich counties in the south of England and in the highlands of Scotland. Moreover it has a good range of broad habitats. The well-represented habitats are arable land; the aquatic and riparian communities of rivers, ponds and reservoirs; sea cliffs and sea braes; improved, neutral and acid grassland; moorland; the ruderal habitats of villages and small towns, roads and railways; the wetland communities of bogs, mires, flushes and wet grassland; and, finally, both broadleaved and conifer woodland. The only under-represented habitats are typical Scottish lochs; saltmarsh and sand dunes; calcareous grassland; the ruderal habitats of cities; and montane communities; though all these have some representation. Some habitats are in such dire condition today in relation to the native flora that they could be thought of as under-represented, but that is where the excellent historical record comes in. The wellchronicled history of change is a most valuable character of Berwickshire's flora. Study of this history is essential if the present day habitats, with their often surprising miscellany of species, are to be understood. The dire state of some habitats is not peculiar to Berwickshire. For that reason the historical records are given prominence in the site accounts of this CBSR. The sources of the historical records are listed in the Berwickshire Rare Plant Register 2004.

In some habitats, particularly the riversides, neophytes now make up a significant element in the flora. Only a handful of species are involved in this change and they have been noted in the hectad descriptions. These prominent neophytes are not necessarily the most intrusive neophytes, indeed some of them, such as *Scrophularia umbrosa* and *Symphytum tuberosum*, are often thought of as relatively scarce native species. The most intrusive species have been singled out for individual mention in the site accounts. Their adverse significance varies a good deal in from site to site. Thus the increasingly popular *Rosa rugosa* is seen as a problem species at the coast where it self-seeds into sand, but it is not yet a problem inland as it does not seem to self-seed when planted in hedges.

The most notable botanical features of Berwickshire are its rocky coastline most famous for St Abbs Head, the river Tweed and its tributaries, the grouse moors of the Lammermuirs, a marvellous raised bog at Dogden Moss with its accompanying glacial kaims (or eskers), the sadly declining wet woodland at Gordon Moss, oakwoods at Abbey St Bathans and Gaitheugh and, for the discerning, the skeletal grasslands on the outcrops of the intrusive rocks of the Kelso Traps.

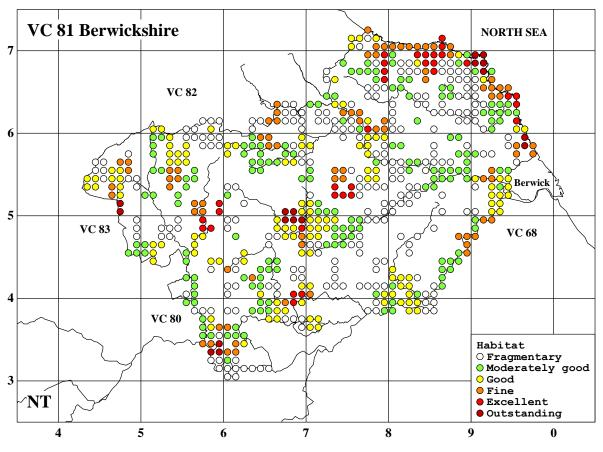
At species level the most notable for me are *Helianthemum nummularium* as the county flower for its abundance on a variety of rock formations, *Astragalus danicus* for its abundance at St Abbs Head, *Potamogeton x bottnicus* and *Ranunculus x kelchoensis* as two specialist components of the rich aquatic flora of the river Tweed, *Sedum villosum* as the highlight of moderately acidic flush communities in the Lammermuirs, *Trichophorum cespitosum subsp. cespitosum* at Dogden Moss, *Corallorhiza trifida* at Gordon Moss, *Sorbus rupicola* and *Convallaria majalis* at Gaitheugh and *Dianthus deltoides* as the declining talisman of the grasslands on the Kelso traps now only impressive at Hareheugh Craigs.

Some excellent botanical features deserve wider recognition, including statutory protection. Hareheugh Craigs has already been mentioned, but I also wish to draw attention to Longmuir Moss with its fen and raised bog, Lumsdaine Dean and Dowlaw Moss with their mosaic of grassland and wetland communities, Cromwells with its wood pasture that is home to *Crepis mollis*, the Wheel Burn as the premier example of the base-rich flush communities in the Lammermuirs and a series of flush communities in Hells Cleugh and adjacent cleughs set in some of the better managed moorland. If arable weeds are thought of as a conservation priority, attention could be directed at the abundance of *Galeopsis speciosa* in the Gordon area, sometimes with a diversity of *Fumaria* species.

Hectad Summary

GR	Hectad	Highest point	Highest point metres	Lowest point metres	Lowest point	Monads in VC	Sites with moderately good habitat at least in part	All sites listed (excluding sundry)
NT44	Whitlaw	Lauder Common	378	236	Whitlaw, burn	10	1	2
NT45	Oxton	Hartside	468		Oxton, Leader	45	6	11
	Kelphope Rig	Kelphope Rig	454		Kelphope Rig	[0.1]	0	0
NT53		Black Hill	314		Dryburgh, Tweed	19	8	12
	Lauder	Inchkeith Hill	368		Carolside, Leader	78	10	15
NT55		Seenes Law	513		Lauderhaugh, Leader	100	11	13
NT56	Meikle Says Law	Meikle Says Law	532	330	Lammerlaw Burn	7	2	4
NT63	Mertoun	Brotherstone Hill	266	49	Dalcove, Tweed	47	14	22
NT64	Gordon	Knock Hill	272	131	Mark's Bridge, Eden	100	20	32
NT65	Longformacus	Blythe Edge	470	187	Longformacus, Dye	100	13	18
NT66	Cranshaws	Meikle Law	451	174	Smiddyhill, Whiteadder	16	1	7
NT73	Birgham	Newton Don	85	18	Birgham Haugh, Tweed	9	3	6
NT74	Greenlaw	Kyles Hill	285	82	Bogend, Blackadder	99	11	26
NT75	Duns	Hardens Hill	360	75	Cumledge, Whiteadder	100	10	25
NT76	Abbey St Bathans	Heart Law, slopes of	365	45	Pease Bridge, burn	79	18	34
NT77	Cockburnspath		140	0	North Sea	8	5	8
NT83	Coldstream	Homebank	52	8	Coldstream, Tweed at	5	2	7
NT84	Swinton	Hirsel Law	95	3	Blount Bank, Tweed	81	10	19
NT85	Chirnside	Bunkle Edge	233	20	Hutton Hall, Whiteadder	100	9	23
NT86	Grantshouse	Drakemire Strips	268	0	North Sea	99	18	40
NT87	Dowlaw	Telegraph Hill	174	0	North Sea	6	10	10
NT94	Fishwick	Horndean, near	54	2	Fishwick, Tweed	3	3	3
NT95	Paxton	Lamberton Moor	215	0	North Sea	53	12	22
NT96	Eyemouth	Ayton Hill	195	0	North Sea	38	19	23
Total	Berwickshire VC 81	Meikle Says Law	532	0	North Sea	1,202	216	382

Maps summarising the data in the Site register

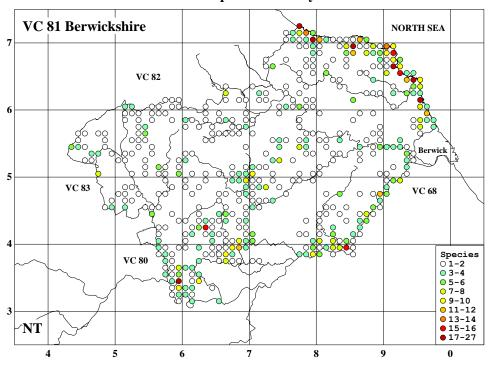


Sites of Botanical Interest

[The maps in this section have ben prepared using DMAP © Dr Alan Morton]

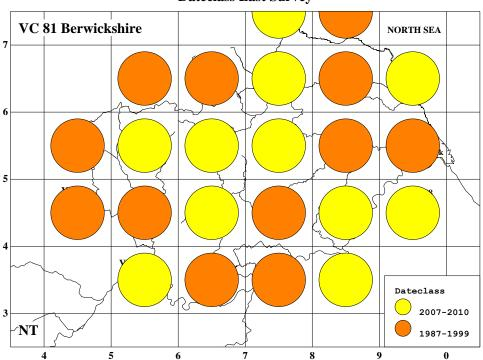
The map of sites of botanical interest gives a flattering impression of the extent of good habitat. This is an effect of the 1km recording scale. If even a small corner of a site falls in a monad it is coloured with the grade of the site as a whole.

Nevertheless the main areas of botanical interest stand out clearly. From east to west these are: the whole of the coastal strip with adjacent inland habitat at Lumsdaine Dean NT86 and Pease Dean NT76, the oakwoods at Abbey St Bathans NT76, the wetland complex around Hells Cleugh near Duns NT75, Killmade Burn NT66, the grasslands of the Dye Water NT55, Dogden Moss, Fangrist Burn and Greenlaw Dean NT64, Hareheugh Craigs NT63 and NT64, Cromwells, Wheel Burn and the Blythe Water NT54 and NT55, the juniper and *Sedum villosum* flushes of the hill burns in NT55, Gledswood and Gaitheugh NT53, Longmuir Moss NT45. The river corridors also stand out, but their botanical interest is rather dispersed, with notable examples at Fishwick Mains on the Tweed NT94 and Tibbie Fowler's Glen on the Whiteadder NT95.



Rare or Scarce Species Diversity 1987-2010

The map of rare or scarce species diversity gives a good perspective on the paucity of species-rich botanical habitat in Berwickshire. Nevertheless criteria that dismiss species of high conservation interest soley because they are not scarce is bound to lead to contradictions. Compared to the map of sites of botanical interest the river corridors score higher as do the grasslands on the Kelso Traps in NT63 and NT64, but the preeminence of the coastal strip is even more strongly emphasised.



Dateclass Last Survey

This map is fundamental to an understanding of the limitations of this provisional edition of the Berwickshire CBSR. Eleven hectads have been extensively resurveyed in the last four years, while twelve have only been resurveyed since 1999 for a limited number of target species and sites.

Hectad maps with location of botanical sites

Explanatory Note - Copyright

The maps in the paper copies are Crown Copyright: Ordnance Survey and were reproduced there under Licence Number PU 100034184. This licence allows limited use only so these maps are omitted in this electronic copy.

NT44 Whitlaw

	NT44 - Sites with at least moderately good habitat		
Ref	Site	GR - NT	
1	Lauder Common	4845, 4945, 4946	

NT45 Oxton

	NT45 - Sites with at least moderately good habitat		
Ref	Site	GR - NT	
1	Clints Hill	4353, 4354, 4453, 4454	
3	Threeburnford, nameless burn near	4652, 4653	
5	Raughty Burn	4654, 4655, 4754, 4755	
6	Longmuir Moss (VC 81 part, also VC 82)	4750, 4751	
7	Airhouse Wood and Quarry	4752, 4753	
8	Headshaw Haugh	4756, 4855, 4856	

NT53 Earlston

NT53 - Sites with at least moderately good habitat				
Ref S	Site	GR - NT		
1 (Carolside, south section	5539, 5639		
2 I	Leaderfoot to above Redpath, Leader Water	5735, 5736, 5835		
3 (Cowdenknowes	5737		
5 (Gledswood	5734, 5834,		
6 (Gaitheugh (Gateheugh)	5833, 5933, 5934		
8 I	Black Hill	5836, 5837		
10 H	Bemersyde Hill, Scott's View	5933, 5934		
12 F	Redpath Moss (part NT63)	5936, 6036		

NT54 Lauder

	NT54 - Sites with at least moderately good habitat (note that Kedslie, west of the Leader Water, is in VC 81)		
Ref	Site	GR - NT	
1	Lauder Common, east section, Muircleugh	5045, 5046, 5146	
2	Lauder Burn	5144, 5145, 5146, 5246	
7	Carolside, north section	5640	
8	Chapel on Leader	5542, 5641, 5642	
9	Whitslaid	5544	
10	Boon Bridge	5545	
11	Boondreigh Water, Dod Mill	5645, 5646, 5647, 5747, 5848	
12	Blythe Water	5748, 5749, 5848	
13	Pyatshaw Meadow, by Brunta Burn, Blythe Water	5848	
15	Pickie Moss	5844, 5944	

NT55 Carfraemill

	NT55 - Sites with at least moderately good habitat			
Ref	Site	GR - NT		
1	Carfraemill, Leader Water near	5052, 5152		
2	Addinston Hill, wet meadow north of	5155		
3	Kelphope Burn	5157, 5158, 5159		
4	Crib Law, south section	5259		
5	Soonhope Burn, lower section	5255, 5354, 5355		
6	Soonhope Burn, upper section	5356, 5357, 5358, 5359		
7	Whalplaw Burn, lower section	5354, 5355, 5454, 5455		
8	Whalplaw Burn, upper section	5456, 5457, 5556, 5557, 5558		
9	Earnscleugh Water	5451, 5452, 5553, 5554, 5654,		
		5655		
11	Wheel Burn, Blythe Water	5650, 5651, 5750, 5751		
13	Cromwells, Brunta Burn	5950, 5951		

NT56 Meikle Says Law

NT56 - Sites with at least moderately good habitat			
Ref	Ref Site GR – NT		
1	Lammerlaw Burn, Crib Law, north section	5160, 5260	
4	Wester Black Burn	5860	

NT63 Mertoun

	NT63 - Sites with at least moderately good habitat		
Ref	Site	GR - NT	
1	Mertoun Bridge, Tweedside west of	6032	
5	Bemersyde Moss	6033, 6133, 6134	
6	Whitrig Bog	6234, 6235	
7	Butchercote Craigs	6234	
8	Brotherstone Hill	6035, 6036, 6135, 6136	
9	Brotherstone Moss (VC 81 part, also VC 80)	6136	
10	Redpath Moss (see NT53)	6036	
13	Mincie Moss	6338	
14	Mellerstain Policies, Eden Water	6438, 6439, 6538, 6539, 6639	
15	Muckle Thairn, Little Thairn	6537, 6637	
17	Girrick, Blinkbonny	6637, 6638, 6639, 6738	
18	Lurgie Loch	6739	
21	Hareheugh Craigs (see NT64)	6839	
22	Hareheugh Craigs, craig near (see NT64)	6939	

NT64 Gordon

	NT64 - Sites with at least moderately good habitat				
Ref	Site	GR - NT			
2	Everett Moss	6043			
6	Sheriffmoor Plantation	6147			
8	Gordon Bogs, central section, Gordon Moss SSSI	6342			
9	Gordon Bogs, central section, outwith SSSI	6242, 6342, 6442			
10	Corsbie Fen	6244, 6245			
11	Gordon Bogs, east section, north of Lightfield	6341, 6441			
12	Lightfield Moor, south of Lightfield	6440, 6441			
13	Bonarparte's Covert	6440			
14	Gordon Meadow	6443			
17	Gordon Community Woodland, south of old	6543, 6544, 6643, 6644			
10	railway				
18	Gordon Community Woodland, north of old railway	6544, 6644			
22	Halliburton, Blackadder Water near	6648, 6747, 6748, 6847, 6848			
23	Dogden Moss, west section	6749, 6849			
24	Dogden Moss, east section	6949			
25	Hareheugh Craigs (part NT63)	6839, 6840, 6940			
26	Hareheugh Craigs, craig near (part NT63)	6939, 6940			
29	Hume Craigs, west section	6941			
30	Rumbleton Burn (part NT74)	6945, 7045			
31	Greenlaw Dean, main section	6946, 6947, 6948			
32	Fangrist Burn	6948, 6949			

NT65 Longformacus

	NT65 - Sites with at least moderately good habitat			
Ref	Site	GR – NT		
1	Boondreigh Burn, upper section	6052		
2	Dye Water Cleughs	6057, 6058, 6158		
5	Byrecleugh	6257, 6258, 6358, 6359		
6	Watch Water, upper section	6355, 6356, 6455, 6456, 6556		
7	Trottingshaw, Nuns' Bank	6457, 6458, 6558		
8	Horseupcleugh	6459, 6558, 6559, 6658		
9	Watch Water Reservoir	6556, 6656		
10	Dye Water, Rathburne to Wrunklaw	6658, 6757, 6758, 6857		
11	Dogden Moss, north edge	6750, 6850		
12	Watch Water, Rathburne to Watch Reservoir	6756, 6856		
14	Greenlaw Kaims and Burns, west section	6950, 6951		
15	Dirrington Great Law, west section	6954		
18	Crook Burn, Dyeshaugh, west section	6958, 6959		

NT66 Cranshaws

	NT66 - Sites with at least moderately good habitat (note that The Bell is not in VC 81)	
Ref	Site	GR - NT
2	Killmade Burn, Rough Cleugh (VC 81 part, also	6561, 6661, 6662, 6663
	VC 82)	

NT73 Birgham

	NT73 - Sites with at least moderately good habitat		
Ref	Site	GR - NT	
1	Newton Don	7036, 7037, 7136, 7137	
4	Birgham Haugh	7938	
6	Birgham Wood (part NT74, NT84)	7939, 7940, 8040	

NT74 Greenlaw

	NT74 - Sites with at least moderately good habitat		
Ref	Site	GR - NT	
1	Hume Mill	7040	
2	Hume Castle	7041	
3	Hume Craigs, east section	7041	
4	Rumbleton Burn (see NT64)	7045	
7	Greenlaw Moor, Flourishwalls Burn, Hule Moss,	7047, 7048, 7049, 7147, 7148,	
	Kyles Hill	7149, 7248, 7249, 7349	
11	Lintmill Bridge	7246, 7346, 7446, 7447	
12	Marchmont, Howe Burn, upper section	7347, 7348, 7448, 7548, 7549,	
		7649	
16	Sisterpath	7547, 7548, 7648	
20	Bishop's Bog (Fernyrig Bog)	7840	
23	Birgham Wood (see NT73)	7940	
24	Horse Bog	7940	

NT75 Duns

	NT75 - Sites with at least moderately good habitat		
Ref	Site	GR - NT	
1	Greenlaw Kaims and Burns, east section	7050, 7051	
4	Crook Burn, Dyeshaugh, east section	7058	
6	Greenlaw Moor and Kyles Hill, north section	7050, 7051, 7150, 7151, 7250,	
		7250, 7350	
7	Dirrington Great Law, east section	7054, 7055	
8	Langtonlees	7352, 7353, 7452, 7552, 7553	
10	Hells Cleugh	7354, 7355, 7454, 7455	
17	Duns Castle	7754, 7755, 7854, 7855	
18	Cockburn Mill	7658, 7757, 7758, 7759	
20	Preston Bridge	7856	
22	Hoardweel	7859, 7959	

NT76 Abbey St Bathans

Ref	Site	$\mathbf{GR} - \mathbf{NT}$
1	Blackford Rig, Philip Burn	7063, 7163
5	Little Dod, Eye Water below	7366
6	Hoprigshiels Wood	7468
12	Frampath Burn	7461
15	Ellerburn Wood	7660, 7661
16	Crooked Bank, Laughing Law	7264, 7363, 7364
17	Brush Wood, Godscroft Wood	7363, 7463
18	Bankend Wood	7462, 7562
19	Shannabank Wood	7562, 7661, 7662
21	Butterwell Wood	7661, 7761
22	Retreat Wood	7760
23	Wild Wood	7760
24	Elba Wood	7860
	Aikyside Wood	7860, 7960, 7961
27	Ecclaw Hill	7567
28	Edmond's Dean, Bowshiel Dean	7667, 7767, 7768, 7866, 7867 7967
33	Pease Dean, upper section, Penmanshiel Wood	7966, 7967, 7968, 7969
24	Wood Tower Dean, upper section	7769, 7869

NT77 Cockburnspath

	NT77 - Sites with at least moderately good habitat		
Ref	Site	GR - NT	
1	Dunglass Dean (VC 81 part, also VC 82)	7570, 7571, 7671, 7772	
4	Ramsheugh Bay, Reed Point	7772	
5	Cove, Cove Harbour	7871	
6	Pease Dean, lower section, Tower Dean, lower section	7870, 7970	
8	Pease Bay, Ewelairs	7871, 7970	

NT83 Coldstream

[Map omitted for copyright reasons]

NT83 - Sites with at least moderately good habitat

(note the small field 'The Scots Acre' south of the Tweed near Lees Haugh that falls in Scotland and VC 81)		
Ref	Site	GR - NT
1	Carham, Tweed opposite	8038, 8039
2	Fireburnmill, Tweed near	8139, 8238, 8239, 8338, 8339

NT84 Swinton

	NT84 - Sites with at least moderately good habitat		
Ref	Site	GR - NT	
1	Lithtillum Loch	8040, 8041	
3	Birgham Wood (see NT73)	8040	
4	Rough Haugh, Wylie Cleugh	8042, 8043, 8142	
6	The Hirsel	8240, 8340	
7	Hirsel Lake	8240	
8	Hirsel Woods	8141, 8241, 8242	
16	Tweedmill	8644, 8743, 8744	
17	Milne Graden	8644, 8743, 8744	
18	Ladykirk House, near	8844, 8845	
19	Ladykirk, Blount Bank	8847, 8945, 8946, 8947	

NT85 Chirnside

NT85 - Sites with at least moderately good habitat		
Ref	Site	GR - NT
4	Bunkle Wood	8058, 8158
7	Edrom, Blanerne	8255, 8256, 8356
8	Kelloe, Blackadder Mount, Allanbank	8453, 8553, 8554, 8654
11	Ninewells	8555, 8655
16	Allanton Bridge, Whitehall, Bluestoneford	8654, 8754, 8755, 8855
18	Bite-about Wood	8855
19	Causewaybank Sandpit	8759, 8859
20	Lazybeds Plantation	8857, 8956, 8957
22	Edington Mill	8954, 8955

NT86 Grantshouse

NT86 - Sites with at least moderately good habitat		
Ref	Site	GR - NT
2	Grantshouse	8065, 8165
3	Redclues Cleugh	8068
4	Old Cambus Townhead	8068, 8069
6	Winding Burn, Howpark Burn	8166, 8266
8	Atton Dean	8264
10	Greenburn Plantation	8361
13	Harly Darlies	8368, 8369
14	Drone Moss	8466, 8467
15	Dowlaw Moss	8369, 8468, 8469
19	Long Moss, Coldingham Common	8567, 8568
20	Lumsdaine Dean	8569, 8669
21	Lowries Knowes	8569
23	Press Castle, Grange Plantation	8664, 8665, 8764, 8765
28	Rough Heugh	8769
32	Westerside	8868, 8968
33	Westerside Dean	8869
39	Coldingham Loch	8968
40	Earnsheugh	8969

NT87 Dowlaw

	NT87 - Sites with at least moderately good habitat		
Ref	Site	GR - NT	
1	Old Cambus Quarry	8070	
2	St Helen's Church, below	8070	
3	Siccar Point	8170	
4	Redheugh	8270	
5	Lansey Bank, Midden Craig	8370	
6	Rammel Cove	8470	
7	Telegraph Hill	8570	
8	Fast Castle	8670, 8671	
9	Dowlaw Dean	8670	
10	Brander Heugh	8770	

NT94 Fishwick Mains

NT94 - Sites with at least moderately good habitat		
Ref	Site	GR – NT
1	Blount Bank, Blount Island	9047 (also 8947)
2	Frockham Brae, Horndean	9048, 9049
3	Fishwick Mains, riverside below, St Thomas's	9149, 9249
	Island	

NT95 Paxton

[Map omitted for copyright reasons]

	NT95 - Sites with at least moder	ately good habitat
Ref	Site	GR - NT
3	Foulden Braes	9054, 9154
4	Edington Hill Covert	9057
5	Foulden Dean	9154, 9254, 9255
8	Union Bridge	9250, 9350, 9351
9	Paxton House	9251, 9252, 9351, 9352, 9452
10	Clarabad Wood	9253, 9254, 9354
12	Tibbie Fowler's Glen, Witches Cleugh	9354, 9453, 9454
13	Edrington Castle, Cawderstanes	9352, 9353, 9452, 9453, 9454
14	Lambsmill Burn, Edrington House	9354, 9355, 9454, 9455
18	Lamberton Moor	9557, 9558
20	Lamberton Undercliff	9757, 9758
21	Lamberton Shiels, shore below, Hilton Bay, Catcairn Bushes	9658, 9659

NT96 Eyemouth

[Map omitted for copyright reasons]

	NT96 - Sites with at least mod	lerately good habitat
Ref	Site	GR - NT
4	Millar's Moss	9067, 9068
6	Coldingham Bay	9166
7	St Abbs Village, Northfield	9167, 9168, 9266, 9267
8	St Abbs Head NNR, Starney Bay	9167
9	St Abbs Head NNR, St Abbs Head	9168, 9169
10	St Abbs Head NNR, Petticowick	9068, 9069
11	West in Thirle, Broadhaven Bay	9068, 9069
12	Ayton, Ayton Castle, Eye Water	9260, 9261, 9361
13	Linthill, Ale Water near, Little Dean	9162, 9262, 9263
14	Old Linthill, Ale Water, Eye Water	9362, 9462
15	Eyemouth, Eyemouth Fort, Hairy Ness	9363, 9364, 9365, 9463, 9464, 9465
16	Killiedraught Bay	9364, 9465
17	Fleurs Dean, Linkim Kip	9165, 9264, 9265
18	Linkim Shore, Yellow Craig	9265, 9266, 9365
19	Chester Hill	9560
	Burnmouth, south	9560, 9660
21	Burnmouth, north	9561
22	Fancove Head	9562
23	Gunsgreen	9464, 9563, 9564

Hectad Descriptions and Site Register

NT44 Whitlaw (Systematic sample survey 1997, further samples to 2009)

Hectad Description

Overview

Only 10% of the hectad NT44 is in Berwickshire. It lies between 236m near Whitlaw and 378m at Lauder Common. It lies on acid Silurian rocks and the vegetation is moorland at Lauder Common and grassland with small blocks of forestry at Whitlaw. Three small burns converge at Whitlaw farm. The B6362 crosses Lauder Common.

Habitats

The **heather moorland** at Lauder Common is managed for grazing and is less frequently burnt than the grouse moors of the Lammermuirs. This has allowed modest patches of *Sphagnum* to survive with small colonies of *Drosera rotundifolia*, *Narthecium ossifragum* and *Vaccinium oxycoccus*. *Euphrasia micrantha* and *Viola lutea* occur where grass and heather meet. Flushes support *Equisetum sylvaticum* and *Parnassia palustris*.

The **burnsides** above Whitlaw have patches of botanical interest with *Viola lutea* and a reasonable diversity of grassland and wetland axiophytes together with a few woodland species near the farm.

The sides of the B6362 have *Spergularia marina* and other roadside halophytes are likely to have colonised in recent years.

Index of Sites NT44 Whitlaw

GR - NT	Ref	Site	Habitats
4845, 4945, 4946	1	Lauder Common, west section	Heather moorland
4947, 4948, 4949	2	Whitlaw, above	Burnsides, acid grassland

Site Register NT44 Whitlaw

1. Lauder Common, west section 4845, 4945, 4946, Habitat moderately good in part ♥

Heather moorland

S	Taxon	Popul ⁿ	GR-NT	10m	Date	Rec ^{der}	Comment
	Drosera rotundifolia		495456		2003	Anon	Consultant
		Small	493461		2006	JTM	Mercer, Dr J T & Mrs A
	Euphrasia micrantha		484456		1997	MEB	
	Lycopodium clavatum	Two	495458	67	2009	MEB	By rough track
		Three	496457	08, 35	2009	MEB	By rough track
		Two	497455	43	2009	MEB	By rough track
	Vaccinium oxycoccos		495456		2003	Anon	Consultant

Selected axiophytes: *Equisetum sylvaticum*, 495456, *Narthecium ossifragum*, 493456, 494454, 495455, 495456, *Parnassia palustris*, 485453, 487453, 495456, 487453, 495456, *Viola lutea*, 4845, 495456

Other axiophytes: Briza media, Crepis paludosa, Dryopteris carthusiana, Erica tetralix, Galium uliginosum, Luzula pilosa, Lychnis flos-cuculi, Potentilla palustris, Thymus polytrichus, Triglochin palustre

2. Whitlaw, above 4947, 4948, 4949, Habitat fragmentary

Burnsides, acid grassland

Selected axiophytes: Equisetum sylvaticum, 491477, Geranium sylvaticum, 491477, Viola lutea, 494491

Other axiophytes: Aira caryophyllea, Ajuga reptans, Briza media, Cardamine amara, Carex disticha, Conopodium majus, Crepis paludosa, Dactylorhiza maculata, Dactylorhiza purpurella, Festuca pratensis, Galium uliginosum, Helictotrichon pratense, Linum catharticum, Luzula pilosa, Lychnis flos-cuculi, Lysimachia nemorum, Oreopteris limbosperma, Ranunculus bulbosus, Sanicula europaea, Thymus polytrichus

NT45 Oxton (Systematic sample survey 1997, further samples to 2009)

Hectad Description

Overview

45% of the hectad NT45 is in Berwickshire. It lies between 207m near Oxton and 468m at Hartside Hill. There is a small area around Oxton with productive farmland on the Old Red Sandstone and from here the Leader Water can be followed to its source at Longmuir Moss. The rest is hill land which lies on acid Silurian rocks. There is improved and semi-improved grassland with wind farms at Dun Law and Carfrae Common. Part of the large area of conifer forestry on Hartside Hill is now being cleared for a further wind farm. The main areas of moorland are on Clints Hill and at Headshaw Heugh.

The track of the former Lauder Light Railway runs from Oxton to Threeburnford with associated old quarries at Airhouse Wood. The A68 trunk road crosses the hectad.

Habitats

Although the **native woodland** is fragmentary it includes fine juniper scrub at Headshaw Haugh, Raughty Burn, Airhouse Quarry and by a nameless burn below Threeburnford as well as decrepit birchwood at Airhouse Wood. The juniper at Headshaw Heugh lies on steep banks with *Erica cinerea* and *Calluna* and was associated with *Melampyrum pratense* in 1997 but this species was not refound in 2004. Flushes near the burn have colonies of *Pedicularis palustris* and *Pinguicula vulgaris*. The botanical interest continues for some distance up the Headshaw Burn. By the Raughty Burn the botanical interest is localised with the juniper largely in a dense colony on a knowe with *Helianthemum nummularium*. Airhouse Wood has small relict colonies of *Cirsium heterophyllum*, *Geranium sylvaticum*, *Gymnocarpion dryopteris*, *Ranunculus auricomus*, *Rosa pimpinellifolia* and *Viola lutea* among the birches. The quarry area adjacent has a substantial colony of juniper.

The nameless burn near Threeburnford is a fine site with a mix of interesting habitats. The juniper lies in a cleugh with *Helianthemum nummularium* and *Populus tremula*. This area has recently been fenced and planted with more juniper and a variety of other 'native species', some of which would never have occurred there naturally. A little upstream there are a series of fine **calcareous flushes** by the burn with *Dactylorhiza incarnata, Eleocharis quinqueflora, Euphrasia scottica* and *Trollius europaeus*. Steep heathy and **grassland** banks nearby have a fine colony of *Viola lutea*. Above Hartside there are similar grassy banks by the burnsides with *Koeleria macrantha*, but the habitat is fragmentary.

The key **wetland** site is Longmuir Moss on the boundary with Midlothian. This is a valley mire with a raised bog on the southern half and a fen area to the north with a little willow carr. There is also an area of base-rich grassland on a knowe by the east side. The raised bog is in good condition and where it grades into fen there is ground water movement that supports a colony of the rare Northern Deergrass *Trichophorum cespitosum subsp. cespitosum* amongst the *Sphagnum* with *Salix phyllicifolia* nearby. The fen proper is very species-rich and has a large colony of *Carex diandra* at its only station in Berwickshire. *Listera cordata* and *Pyrola minor* occur in the willow carr. *Botrychium lunaria* and *Viola lutea* are present on the knowe.

Further wetland occurs along the Mountmill Burn with *Carex paniculata* and *Geranium sylvaticum*, but the habitat is fragmentary.

Clints Hill is an attractive area of **moorland** with screes at the west end but the specific botanical interest is very localised by small burns on the north side where crags support one young bush of juniper with *Listera cordata* below and where flushes support *Sagina nodosa* and *Selaginella selaginoides*. There are small backwaters by the Armet Water at the foot of the hill with aquatic species of acidic waters including the charophyte *Nitella flexilis/opaca agg.*.

The **forestry** at Hartside Hill has access roads with a wide stony ditch at the margin, hewn from the hillside. Here a remarkable community has developed over several kilometres with abundant clubmosses. *Lycopodium clavatum* is the principal species present but *Diphasiastrum alpinum* is well scattered and a single plant of *Huperzia selago* has been found. *Euphrasia micrantha* is abundant in the same habitat.

In **ruderal** habitats around Oxton village *Papaver dubium subsp. lecoqii* is sometimes seen. This is thought to have been introduced with the railway. **Arable weeds** include *Galeopsis speciosa* near Threeburnford.

The A68 has the usual **roadside** halophytes. A lay-by at Red Brae has a stony bank hewn from the hillside with abundant lichens. Here *Lycopodium clavatum* and *Diphasiastrum alpinum* have colonised.

GR - NT	Ref	Site	Habitats
4353, 4354, 4453,	1	Clints Hill	Burnsides, flushes, moorland
4454			
4454, 4455, 4456,	2	Hartside Forestry	Conifer plantations
4554, 4555, 4556			
4652, 4653	3	Threeburnford, nameless burn near	Juniper scrub, burnsides, flushes
4653, 4753	4	Hartside	Burnsides
4654, 4655, 4754,	5	Raughty Burn	Juniper scrub, burnsides
4755			
4750, 4751	6	Longmuir Moss (VC 81 part, also VC 83)	Valley mire and grassland
4752, 4753	7	Airhouse Wood and Quarry	Juniper scrub, birchwood
4756, 4855, 4856	8	Headshaw Haugh	Juniper scrub, burnsides,
			moorland
4854, 4954	9	Mountmill Burn	Burnsides
4857	10	Headshaw Burn	Burnsides, flushes, moorland
4953	11	Oxton	Ruderal, burnsides
45	12	Sundry	Arable habitats
45	13	Sundry	Sundry habitats

Index of Sites NT45 Oxton

Site Register NT45 Oxton

1. Clints Hill, 4353, 4354, 4453, 4454, Habitat good in part ♥♥

Burnsides, flushes, moorland

S	Rare or scarce species	Popul ⁿ	GR-NT	10m	Date	Rec ^{der}	Comment
	Carex dioica	Large	433542		1985	MEB	
	Euphrasia scottica		433541		2004	MEB	
	Listera cordata	Large	434540		1990	DGL	In Sphagnum under Calluna
	Sagina nodosa		433542		1985	MEB	
	Selaginella selaginoides	3x3m	433541	94	2004	MEB	

Charophytes: Nitella flexilis/opaca agg., 431539, 1997, MEB, oxbow in Arnet Water, fertile, modest colony

Selected axiophytes: *Festuca filiformis*, 431539, *Juniperus communis*, 434540, one bush, *Pinguicula vulgaris*, 433541

Other axiophytes: Achillea ptarmica, Ajuga reptans, Briza media, Carex disticha, Carex flacca, Carex hostiana, Carex pulicaris, Carex viridula subsp. brachyrrhyncha, Crepis paludosa, Galium uliginosum, Geum rivale, Linum catharticum, Luzula pilosa, Lychnis flos-cuculi, Oreopteris limbosperma, Potentilla palustris, Stellaria holostea, Thymus polytrichus, Triglochin palustre, Valeriana dioica

2. Hartside Forestry, 4454, 4455, 4456, 4554, 4555, 4556, Habitat fragmentary Conifer plantations

S	Rare or scarce species	Popul ⁿ	GR-NT	10m	Date	Rec ^{der}	Comment
	Diphasiastrum alpinum	Eleven 100m cells	4454		2007	MEB	Forestry trackside
		Six	448555		2007	MEB	Forestry trackside
		Three 100m cells	4554		2007	MEB	Forestry trackside
		One	450568	55	2007	MEB	Forestry trackside
	Euphrasia micrantha	Very large	4454		2009	MEB, ENHS	Forestry trackside
		Very large	4455		2009	MEB, ENHS	Forestry trackside
		Very large	4456		2009	MEB, ENHS	Forestry trackside
	Huperzia selago	One	445543	39	2009	MEB, ENHS	Forestry trackside
	Lycopodium clavatum	Ten 100m cells	4454		2007	MEB	Forestry trackside
		Eight 100m cells	4455		2007	MEB	Forestry trackside
		Eight 100m cells	4456		2007	MEB	Forestry trackside
		Five 100m cells	4554		2007	MEB	Forestry trackside
		Eleven 100m cells	4556		2007	MEB	Forestry trackside

Selected axiophytes: Carex curta, 447567, [Salix pentandra], 445558, planted

Other axiophytes: Achillea ptarmica, Briza media, Callitriche hamulata, Carex disticha, Carex pulicaris, Crepis paludosa, Galium uliginosum, Linum catharticum, Luzula pilosa, Lychnis flos-cuculi, Lysimachia nemorum, Oreopteris limbosperma, Stellaria holostea, Thymus polytrichus, Triglochin palustre, Veronica scutellata

Former rare or scarce species: *Sedum villosum*, 4456, 1974, C O Badenoch, *Trientalis europaea*, 4454, 1873, A Kelly, abundant

3. Threeburnford, nameless burn near, 4652, 4653, Habitat fine ♥♥♥

Juniper scrub, burnsides, flushes

S	Rare or scarce species	Popul ⁿ	GR-NT	10m	Date	Rec ^{der}	Comment
	Dactylorhiza incarnata		463529		2004	LWG	
	Eleocharis quinqueflora		465530	26	2004	MEB	
	Euphrasia scottica		464530	62	2004	MEB	
	Rosa pimpinellifolia		4652		2004	LWG	
	Trollius europaeus	Small	464530	62	2004	MEB	
			466529		2004	LWG	

Selected axiophytes: *Carex paniculata*, 463529, *Geranium sylvaticum*, 4652, *Helianthemum nummularium*, 465529, 468527, *Juniperus communis*, 465529, 466528, 466529, 467528, 467529, 468527, 468528, 111 bushes, *Parnassia palustris*, 464530, *Pedicularis palustris*, 465530, *Pinguicula vulgaris*, 465530, *Populus tremula*, 466529, [*Salix pentandra*, 4652, planted], *Salix repens*, 4652, *Viola lutea*, 453521, 463528, 464529, 464538, 466528

Other axiophytes: Achillea ptarmica, Aira caryophyllea, Ajuga reptans, Alchemilla filicaulis subsp. vestita, Anemone nemorosa, Briza media, Carex caryophyllea, Carex disticha, Carex flacca, Carex hostiana, Carex pulicaris, Carex viridula subsp. brachyrrhyncha, Conopodium majus, Crepis paludosa, Dactylorhiza fuchsii, Dactylorhiza maculata, Dactylorhiza purpurella, Festuca pratensis, Galium uliginosum, Geum rivale, Helictotrichon pratense, Leontodon hispidus, Linum catharticum, Lychnis flos-cuculi, Potentilla palustris, Rhinanthus minor, Stellaria holostea, Thymus polytrichus, Trifolium medium, Triglochin palustre, Valeriana dioica, Veronica scutellata

Former rare or scarce species: *Coeloglossum viride*, 4652, 1876, R Renton, *Gentianella campestris*, 4652, 1876, R Renton

4. Hartside, 4653, 4753, Habitat fragmentary

Burnsides

Other axiophytes: Aira caryophyllea, Crepis paludosa, Helictotrichon pratense, Koeleria macrantha, Mercurialis perennis, Oreopteris limbosperma, Stellaria holostea, Trifolium medium, Valeriana officinalis, Achillea ptarmica

Intrusive neophytes: Symphoricarpos albus, 4653

Former rare or scarce species: [Geranium lucidum], 4653, 1873, A Kelly, behind the cottages, introduction

5. Raughty Burn, 4654, 4655, 4754, 4755, Habitat good **VV**

Juniper scrub, burnsides

Selected axiophytes: *Helianthemum nummularium*, 469543, 470543, *Juniperus communis*, 463546, 468541, 468542, 468543, 469543, 469544, 469553, 470540, 470541, 470543, 470551, 381 bushes

Other axiophytes: Briza media, Carex caryophyllea, Carex flacca, Crepis paludosa, Geum rivale, Helictotrichon pratense, Leontodon hispidus, Lychnis flos-cuculi, Lysimachia nemorum, Stellaria holostea, Thymus polytrichus, Trifolium medium

6. Longmuir Moss (VC 81 part, also VC 83), 4750, 4751, Habitat outstanding ♥♥♥♥♥

Valley mire and grassland

S	Rare or scarce species	Popul ⁿ	GR-NT	10m	Date	Rec ^{der}	Comment
	Botrychium lunaria		473509		1995	RMcB	McBeath, bank near
	Carex diandra	Large	472509		1988	MEB	
						et al	
	Drosera rotundifolia		472505		1988	MEB	
	Listera cordata	Two	472508		1990	DA	Adamson
	Lycopodium clavatum	Two	473509		1990	MEB	Dry bank with Calluna
	Pyrola minor		4750		1995	DGL	
	Salix phylicifolia		472505		1988	MEB	
	Trichophorum		471504	98	2000	MEB	Raised bog
	cespitosum nothosubsp.						
	foersteri						
	Trichophorum		471504	84	2000	MEB	Edge of raised bog
	cespitosum subsp.						
	cespitosum						

Selected axiophytes: *Carex curta*, 4750, *Carex paniculata*, 4750, 472511, *Menyanthes trifoliata*, 472508, *Narthecium ossifragum*, 472505, *Parnassia palustris*, 472508, *Pedicularis palustris*, 472507, *Salix pentandra*, 472508, 472511, *Salix repens*, 4750, *Viola lutea*, 472501, 473508

Other axiophytes: Achillea ptarmica, Briza media, Carex caryophyllea, Carex disticha, Carex flacca, Carex pulicaris, Carex viridula subsp. brachyrrhyncha, Conopodium majus, Crepis paludosa, Dactylorhiza fuchsii, Dactylorhiza maculata, Dactylorhiza purpurella, Dryopteris carthusiana, Erica tetralix, Galium uliginosum, Geum rivale, Linum catharticum, Lychnis flos-cuculi, Potentilla palustris, Rhinanthus minor, Senecio aquaticus, Thymus polytrichus, Trifolium medium, Triglochin palustre, Valeriana dioica, Veronica scutellata

7. Airhouse Wood and Quarry, 4752, 4753, Habitat good in part ♥♥ Juniper scrub, birchwood

S	Rare or scarce species	Popul ⁿ	GR-NT	10m	Date	Rec ^{der}	Comment
*	Cirsium heterophyllum		476536		1980	KK	Kirby
	Filago vulgaris		4753		1981	MEB	Quarry
*	Ranunculus auricomus	One	476537		2005	JTM,	Mercer, Mercer, just above burn
						AM	-
*	Rosa pimpinellifolia		476537	36	2001	MEB	Det R Maskew, hips dark red

Selected axiophytes: *Chrysosplenium alternifolium*, 472535, *Geranium sylvaticum*, 4753, *Gymnocarpium dryopteris*, 4753, *Helianthemum nummularium*, 4753, *Juniperus communis*, 471535, 472534, 472534, 472535, 473528, 473533, 473533, 473534, 473535, 474534, 476538, 19 bushes, *Prunus padus*, 472535, *Salix repens*, 4753, *Viola lutea*, 476536

Other axiophytes: Adoxa moschatellina, Anemone nemorosa, Cardamine amara, Conopodium majus, Dactylorhiza purpurella, Festuca pratensis, Geum rivale, Linum catharticum, Luzula pilosa, Mercurialis perennis, Oreopteris limbosperma, Rhinanthus minor, Stellaria holostea, Thymus polytrichus, Valeriana officinalis

8. Headshaw Haugh, 4756, 4855, 4856, Habitat fine ♥♥♥

Juniper scrub, burnsides, moorland

S	Rare or scarce species	Popul ⁿ	GR-NT	10m	Date	Rec ^{der}	Comment
	Lycopodium clavatum	One	479566	31	2004	MEB,	
						PFB	
	Lycopodium clavatum	One	482563	54	2004	MEB,	
						PFB	
	Melampyrum pratense		4756		1997	MEB,	
						PFB	

Selected axiophytes: *Juniperus communis*, 472564, 473564, 477564, 477565, 478563, 478564, 478565, 479561, 479562, 479563, 479566, 480560, 480561, 480562, 480567, 481569, 482569, 493 bushes, *Pedicularis palustris*, 481568, *Pinguicula vulgaris*, 477565, 482569

Other axiophytes: Briza media, Carex caryophyllea, Carex disticha, Conopodium majus, Dactylorhiza fuchsii, Galium uliginosum, Isolepis setacea, Luzula pilosa, Lychnis flos-cuculi, Oreopteris limbosperma, Potentilla palustris, Thymus polytrichus, Triglochin palustre

Former rare or scarce species: Ulex gallii, 4756, 1960, DGL

9. Mountmill Burn, 4854, 4954, Habitat fragmentary

Burnsides

Selected axiophytes: *Carex paniculata*, 4854, *Geranium sylvaticum*, 4854, *Helianthemum nummularium*, 4854, *Vaccinium vitis-idaea*, 4854

Other axiophytes:, Carex disticha, Conopodium majus, Crepis paludosa, Galium uliginosum, Linum catharticum, Lysimachia nemorum, Ranunculus aquatilis, Stellaria holostea, Thymus polytrichus, Trifolium medium, Triglochin palustre

10. Headshaw Burn, 4857, Habitat fragmentary

Burnsides, flushes, moorland

Selected axiophytes: Juniperus communis, 482570, four bushes, Pinguicula vulgaris, 484572

Other axiophytes: Anemone nemorosa, Briza media, Carex disticha, Carex flacca, Carex pulicaris, Conopodium majus, Crepis paludosa, Galium uliginosum, Geum rivale, Linum catharticum, Lychnis floscuculi, Lysimachia nemorum, Stellaria holostea, Thymus polytrichus, Triglochin palustre

11. Oxton, 4953, Habitat fragmentary

Ruderal, burnsides

S	Rare or scarce species	Popul ⁿ	GR-NT	10m	Date	Rec ^{der}	Comment
	[Papaver dubium		498531		1997	MEB,	Introduction
	subsp. lecoqii]					PFB	
			498534		1997	MEB,	Introduction
						PFB	

Other axiophytes: Iris pseudacorus, Leontodon hispidus

12. Sundry arable habitats NT45, Habitat fragmentary

S	Rare or scarce species	Popul ⁿ	GR-NT	10m	Date	Rec ^{der}	Comment
	Persicaria lapathifolia		485547		2005	LWG	Kirkton Hill farm, in kale

Selected axiophytes: *Galeopsis speciosa*, 4752, Threeburnford, near, 464520, Threeburnford, near, 480542, Mountmill, 485547, Oxton, Kirkton Hill farm, 488550, Lauder, Headshaw Farm, *Lamium amplexicaule*, 4654, Hartside, 4953, Oxton

13. Sundry NT45, Habitat fragmentary

S	Rare or scarce species	Popul ⁿ	GR-NT	10m	Date	Rec ^{der}	Comment
	[Atriplex littoralis]		482554		2000	LWG	A68 New Channelkirk, roadside
							halophyte
	Botrychium lunaria	Six	453521		2003	JTM	Mercer, near Threeburnford
	Carex pallescens		453521		2007	JM,	Muscott, near Threeburnford
						ENHS	
	Diphasiastrum alpinum	Two	475567	74, 75	2004	MEB,	A68 Red Brae
						PFB	
	Lycopodium clavatum	Twelve	475567	61,	2004	MEB	A68 Red Brae
				62, 64			

Former rare or scarce species: [Saxifraga hirculus, 45, 1898, F C Crawford, 'Soutra Hill', most likely VC 82]

NT46 Kelphope Rig

Hectad Description

Overview

Less than 0.1% of the hectad NT46 is in Berwickshire. This six hectare patch of apparently undistinguished hill grassland at NT4960 lies on acid Silurian rocks between 437m and 454m on the watershed with East Lothian and has only been viewed from afar. No botanical records are held.

NT53 Earlston (resurveyed 2010)

Hectad Description

Overview

19% of the hectad NT53 is in Berwickshire. It lies between 63m by the Tweed below Dryburgh and 314m at the Black Hill. The geology is largely Old Red Sandstone. Here the Leader Water runs from Carolside to Leaderfoot to join the River Tweed whose flow east from that junction is interrupted by two great bends in the river at Gledswood and Dryburgh. Most of the steep banks by the Leader and Tweed are wooded and here much of the botanical interest of the hectad is found, with further interest at the riverside itself. The two main hills, the Black Hill and Bemersyde Hill, are of intrusive rocks. Redpath Hill, now Craighouse Quarry, and the eminence near Dryburgh where Wallace's Statue stands are also of intrusive rocks.

Between the hills and the rivers there is productive farmland and the settlements of Earlston, Redpath and Dryburgh. A short section of the A68 trunk road runs north from Earlston, but little remains of the former railway track east from Earlston towards Gordon.

Habitats

The riverside **woodlands** are on the site of native woods of elm and ash with oak on the steeper banks and alder by the river. Most of the woodland is much modified by plantings but pockets of less-disturbed habitat occur on the steepest ground. There are no substantial patches of unmodified habitat by the Leader. Nevertheless the ground flora remains representative of native woodland. A speciality is *Lathraea squamaria* which is frequent on a variety of host species. A few native bushes of *Euonymus europaeus* and *Viburnum opulus* survive at the foot of crags. Likewise *Carex remota* and *Listera ovata* are but poorly represented. *Cardamine amara*, *Chrysosplenium alternifolium*, *Polystichum aculeatum* and *Prunus padus* are much more plentiful while colonies of *Hyacinthoides non-scripta*, so infrequent in Berwickshire, are more scattered. *Claytonia sibirica* and *Meconopsis cambrica* are well naturalised near the river.

Similar woodland occurs by the Tweed from Leaderfoot to Bemersyde, but here the woodland strip is deeper and much larger patches of relatively unmodified habitat survive. Gledswood is notable for *Lathraea squamaria, Geranium sylvaticum*, including a pale-flowered variety with deeper pink veins, and *Hyacinthoides non-scripta*, including an occasional autumn-flowering plant. There is remarkable habitat at the bend in the river below Bemersyde Hill where the dean at Halidean marks the upstream limit of the intrusive rocks. Immediately below, at Gaitheugh (now Gateheugh, but the old spelling makes it clear that this is the cliff of the wild goats), the intrusive rocks have weathered to yield unstable slopes of calcareous detritus interspersed with much more resistant rock outcrops. Many unexpected species occur here, albeit in small quantity, most notably *Arabis hirsuta, Astragalus glycyphyllos, Clinopodium vulgare, Convallaria majalis, Echium vulgare, Galium boreale, Galium sterneri, Juniperus communis, Sorbus rupicola, Thalictrum minus* and *Viola hirta*. The *Convallaria majalis* has only recently been discovered on a very inaccessible ledge, but it appears to be native. The healthy colony of *Sorbus rupicola* is assuredly native. *Helianthemum nummularium* is plentiful on the calcareous detritus with a naturalised population of *Helleborus foetidus*. Woodland species of note include *Circaea x intermedia, Euonymus europaeus, Melampyrum pratense, Melica uniflora* and *Ranunculus auricomus. Melica nutans* appears to have been lost recently while the current status of *Vaccinium vitis-idaea* is unclear. *Hieracium* species of interest occur here.

The riverside itself is less notable. The **aquatic flora** is poor, though *Potamogeton x olivaceus* has twice been recorded at Gledswood and *Mimulus x robertsii* is a neophyte that is frequent on the gravels along the Leader. The **riparian flora** by the Leader has an excess of *Phalaris arundinacea* while the neophytes *Allium paradoxum*, *Doronicum pardalianches* and *Symphytum tuberosum* have spread into the woodland in abundance. By the Tweed the same neophytes are joined by *Impatiens glandulifera* and *Lysimachia vulgaris* but *Carex acuta*, *Scirpus sylvaticus* and *Senecio aquaticus* occur at Gledswood or Gaitheugh. The Turfford Burn at Earlston has much *Solanum dulcamara* at its banks

There is only a little **moorland** left on the Black Hill with a lone bush of juniper, and the **acid grassland** there is now very species-poor following nitrogen application. *Viola lutea* may or may not survive. However the screes support a large population of *Cryptogamma crispa* with *Ceratocapnos claviculata* frequent amongst whins on the screes and in the larch plantation below. Bemersyde Hill, both above and below the road at Scott's View, differs from the Black Hill despite the rather similar geology. Little of the grassland is botanically rewarding but there are patches on the most skeletal soils and at small rock outcrops with a more notable flora. These patches support good colonies of *Cerastium arvense* and the annuals *Cerastium semidecandrum, Filago minima, Scleranthus annuus, Spergularia rubra, Stellaria pallida* and *Vulpia bromoides*. A tiny patch of grassland on basalt above Wallace's Statue has *Cerastium arvense* and *Trifolium striatum*.

Redpath Moss is the principal **wetland** site, described here though half of it falls in hectad NT63. The habitat remains in good condition. The willow carr and associated wet grassland is home to *Carex curta, C. paniculata, Listera ovata, Pyrola minor, Silaum silaus, Trollius europaeus* and *Vaccinium oxycoccus. Corallorhiza trifida* is a speciality of the moss, but was not encountered in 2010. Halidean Mill Moss is much modified but is a station for *Hippuris vulgaris*.

The **arable weed** flora is not exceptional but *Fumaria densiflora* has been recorded recently from two fields. *Erysimum cheiranthoides* and *Sinapis alba* appear to be introductions, the latter being grown as a game crop and often persisting.

Of the more **ruderal** habitats Park Quarry is interesting with a colony of *Cynoglossum officinale* on the rocky slopes and a colourful show of orchids, mainly *Dactylorhiza fuchsii*, on the old quarry floor. At Earlston *Senecio squalidus* and *Trifolium arvense* are thought to be relicts of the railway while *Malva moschata*, also about Dryburgh, may be a more-or-less naturalised introduction rather than a native.

GR - NT	Ref	Site	Habitats
5539, 5639	1	Carolside, south section	Riverside woodland
5735, 5736, 5835	2	Leaderfoot to above Redpath,	Riverside woodland
		Leader Water	
5737	3	Cowdenknowes	Policies, riverside
5638, 5639, 5738,	4	Earlston	Ruderal, riverside
5838			
5734, 5834,	5	Gledswood	Woodland, riverside, aquatic
5833, 5933, 5934	6	Gaitheugh (Gateheugh)	Woodland, riverside, aquatic
5836	7	Redpath Dean	Dean woodland
5836, 5837	8	Black Hill	Acid grassland, screes
5832, 5931, 5932	9	Dryburgh	Ruderal, riverside, aquatic
5933, 5934	10	Bemersyde Hill, Scott's View	Acid grassland, knowes
5934, 5935	11	Halidean Mill Moss	Moss (and former pond)
5936, 6036	12	Redpath Moss (part NT63)	Carr woodland
53	13	Sundry	Arable habitats
53	14	Sundry	Sundry habitats

Index of Sites NT53 Earlston

Site Register NT53 Earlston

1. Carolside, south section, 5539, 5639, Habitat moderately good in part ♥ Riverside woodland

S	Rare or scarce species	Popul ⁿ	GR-NT	10m	Date	Rec ^{der}	Comment
	Euonymus europaeus	One	565397	96	2010	LWG	On steep rocks
	Lathraea squamaria	Large	565395	64	2010	LWG	On Acer campestre
		Large	566395	32	2010	LWG	On Acer campestre
	Listera ovata	Two	562398		2007	LWG	

Selected axiophytes: *Equisetum sylvaticum*, 5539, *Populus tremula*, 565397, *Prunus padus*, 5539, 567394, *Saxifraga granulata*, 5639

Other axiophytes: Adoxa moschatellina, Ajuga reptans, Allium ursinum, Brachypodium sylvaticum, Cardamine amara, Conopodium majus, Galium odoratum, Geum rivale, Hyacinthoides non-scripta, Hypericum hirsutum, Iris pseudacorus, Mercurialis perennis, Phyllitis scolopendrium, Polystichum aculeatum, Quercus petraea, Ranunculus bulbosus, Stellaria holostea, Valeriana officinalis

Intrusive neophytes: Allium paradoxum, Rhododendron ponticum, Symphoricarpos albus

2. Leaderfoot to above Redpath, Leader Water, 5735, 5736, 5835, Habitat moderately good in part ♥

Riverside woodland

S	Rare or scarce species	Popul ⁿ	GR-NT	10m	Date	Rec ^{der}	Comment
	Carex remota	One	577350	62	2010	MEB	
	Euonymus europaeus	One	579355	97	2010	MEB	Near foot of crag
		Three	580355		1999	LWG	
	Lathraea squamaria		578363		1999	LWG	On Ulmus
		Three	579364	00	2010	LWG	On Populus
	Polypodium interjectum		579355	97	2010	MEB	Near foot of crag
	Viburnum opulus		578356		2010	LWG	Cliff by river

Selected axiophytes: *Chrysosplenium alternifolium*, 577350, 577358, 578352, 578359, 579353, 579354, *Geranium sylvaticum*, 5735, *Prunus padus*, 577351, 579355, *Stellaria nemorum*, 577352, 581355

Other axiophytes: Adoxa moschatellina, Ajuga reptans, Alchemilla filicaulis subsp. vestita, Allium ursinum, Anemone nemorosa, Brachypodium sylvaticum, Bromopsis ramosa, Cardamine amara, Conopodium majus, Festuca gigantea, Galium odoratum, Geum rivale, Hyacinthoides non-scripta, Hypericum hirsutum, Iris pseudacorus, Mercurialis perennis, Phyllitis scolopendrium, Polystichum aculeatum, Quercus petraea, Sanicula europaea, Scirpus sylvaticus, Stellaria holostea, Valeriana officinalis, Veronica montana

Intrusive neophytes: Allium paradoxum, Doronicum pardalianches, Fallopia japonica, Rhododendron ponticum, Symphoricarpos albus

3. Cowdenknowes, 5737, Habitat moderately good in part ♥

Policies, riverside

S	Rare or scarce species	Popul ⁿ	GR-NT	10m	Date	Rec ^{der}	Comment
	Carex remota		574378		2010	LWG	River's edge
	Geranium pusillum		577370		1998	MEB	Garden weed
	Lathraea squamaria	Eleven	573376	77	2010	LWG	On Ulmus
		Ten +	574376	09	2010	LWG	On Ulmus
		Sixty	576370	46	2006	JTM	Under Prunus laurocerasus
	[Trifolium arvense]		5737		1998	MEB	More or less casual

Selected axiophytes: Cystopteris fragilis, 5737, Elymus caninus, 5737, Geranium sylvaticum, 5737

Other axiophytes: Ajuga reptans, Allium ursinum, Anemone nemorosa, Brachypodium sylvaticum, Bromopsis ramosa, Dactylorhiza fuchsii, Galium odoratum, Hyacinthoides non-scripta, Mercurialis perennis, Origanum vulgare, Polystichum aculeatum, Rhinanthus minor, Sanicula europaea, Stellaria holostea, Valeriana officinalis, Veronica montana

Intrusive neophytes: Doronicum pardalianches, Rhododendron ponticum

Former rare or scarce species: *Melica uniflora*, 5737, 1835, Sir William Jardine, *Viburnum opulus*, 5737, 1835, Sir William Jardine

4. Earlston, 5638, 5639, 5738, 5838, Habitat fragmentary

Ruderal, riverside

S	Rare or scarce species	Popul ⁿ	GR-NT	10m	Date	Rec ^{der}	Comment
	Aethusa cynapium		579385		1995	MEB	
	Carex remota	One	565391	51	2010	MEB	
	[Chrysanthemum		572386	33	2009	MEB	Sown in municipal flower bed
	segetum]						
			572387	40	2009	MEB	Sown in municipal flower bed
	[Convolvulus arvensis]		575383	28	2010	MEB	Roadside
			575384		2009	LWG	Road verge
	[Daucus carota subsp.		572387	40	2009	MEB	Sown in municipal flower bed
	carota]						
	[Echium vulgare]		572386	33	2009	MEB	Sown in municipal flower bed
			572387	40	2009	MEB	Sown in municipal flower bed
	[Euonymus europaeus]	Few	565390		2010	LWG	Planted
	Lathraea squamaria	Large	566389	12	2010	LWG	On Acer campestre
		90	566389	42	2010	MEB	On Prunus avium
		Ten	569382	88	2010	MEB	On Prunus avium
	[Malva moschata]	Small	583384		2010	LWG	Roadside

[Trifolium arvense]	579385	56	2010	MEB	Roadside, railway introduction
	580385	79	2010	MEB	Pathside, railway introduction
	580386		2001	LWG	Railway introduction
	581386	00	2010	MEB	Pathside, railway introduction

Selected axiophytes: Chrysosplenium alternifolium, 565390, Cystopteris fragilis, 574384, Elymus caninus, 568384, Geranium sylvaticum, 567386, Primula veris, 573380, Prunus padus, 565389, 565390, 568384, [Rosa rubiginosa], 575383, [Salix pentandra], 572386, Solanum dulcamara, 575382, 575383, 575386, 579385

Other axiophytes: Adoxa moschatellina, Ajuga reptans, Allium ursinum, Brachypodium sylvaticum, Bromopsis ramosa, Cardamine amara, Festuca gigantea, Galium odoratum, Hyacinthoides non-scripta, Mercurialis perennis, Phyllitis scolopendrium, Sanicula europaea, Stellaria holostea, Valeriana officinalis, Veronica montana

Intrusive neophytes: Allium paradoxum, Buddleja davidii, Centranthus ruber, Doronicum pardalianches, Hyacinthoides x massartiana, Impatiens glandulifera, Rhododendron ponticum

Former rare or scarce species: Hypericum maculatum subsp. obtusiusculum, 5738, 1926, Anon

5. Gledswood, 5734, 5834, Habitat fine in part ♥♥♥

Woodland, riverside, aquatic

S	Rare or scarce species	Popul ⁿ	GR-NT	10m	Date	Rec ^{der}	Comment
*	Euonymus europaeus		589344	44	1989	DW	Walton
*	Lathraea squamaria		586342		1995	MEB	
*			586344	20	2010	LWG	
*			587342		1995	MEB	
*		2 patches	588344	50	2010	LWG	On Ulmus
*		2 patches	589344	81	2010	LWG	On Ulmus
*	Potamogeton x		5834		2004	RVL,	
	olivaceus					TJP	
*	Rubus caesius		5834		1989	MEB	

Selected axiophytes: *Campanula latifolia*, 5834, *Carex acuta*, 587342, *Chrysosplenium alternifolium*, 577347, 577348, 578347, *Geranium sylvaticum*, 5834, *Helianthemum nummularium*, 5834, *Primula veris*, 585345, 588346, *Prunus padus*, 5834, *Ranunculus fluitans*, 5834, *Ranunculus trichophyllus*, 5834, *Saxifraga granulata*, 5834, *Stellaria nemorum*, 5834

Other axiophytes: Adoxa moschatellina, Ajuga reptans, Alchemilla filicaulis subsp. vestita, Allium ursinum, Anemone nemorosa, Brachypodium sylvaticum, Bromopsis ramosa, Cardamine amara, Festuca gigantea, Galium odoratum, Geum rivale, Hyacinthoides non-scripta, Hypericum hirsutum, Leontodon hispidus, Mercurialis perennis, Ononis repens, Origanum vulgare, Phyllitis scolopendrium, Polystichum aculeatum, Quercus petraea, Ranunculus bulbosus, Sanicula europaea, Scirpus sylvaticus, Stellaria holostea, Valeriana officinalis, Veronica montana

Intrusive neophytes: Allium paradoxum, Doronicum pardalianches, Fallopia japonica, Heracleum mantegazzianum, Impatiens glandulifera, Rhododendron ponticum, Symphoricarpos albus

Former rare or scarce species: Potamogeton x olivaceus, 5734, 1971, NTHH

6. Gaitheugh (Gateheugh), 5833, 5933, 5934, Habitat outstanding ♥♥♥♥♥

Woodland, riverside, aquatic

S	Rare or scarce species	Popul ⁿ	GR-NT	10m	Date	Rec ^{der}	Comment
*	Arabis hirsuta	Patch	590338	20		LWG	
*		Ninety	591340	30, 41	2010	LWG	
*	Astragalus glycyphyllos	One	590344	32	2010	LWG	
*	Carex remota	One	591342	54	2009	LWG	
*			593340		1999	LWG	
*	Carex vesicaria	Patch	5934		1	LWG	River's edge
*	Circaea x intermedia	Small	584322	45	2010	LWG	Patch near river
*		Small	585336	80		LWG	Patch near river
*	Clinopodium vulgare	Small	591344			DJMcC	Foot of burn
*	Convallaria majalis	3x2m	592343	10	2009	LWG	Dry rocky ridge
*	Echium vulgare	One	590344		2010	LWG	Eight in 2005
*	Euonymus europaeus	One	590343			MEB	
*		Two	590344		2001		100m up dean on W side
*			591340	30, 41		LWG	
*	Galium boreale	Small	590338	20		LWG	On cliff
*	Galium sterneri	Few	591342	71	2010	LWG	
*	[Geranium lucidum]		590338		2001	MEB	Near boat landing, introduction
*		Large	591341	83		MEB	Introduction
*	Hypericum x		590344	20	2005	LWG,	
	desetangsii					BNC	
*	Lathraea squamaria	2 patches	590344			MEB	
*		Large	591340			MEB	
*	Melampyrum pratense	Patch	590337	06		LWG	
*	Melica uniflora	Patch	589337	97		LWG	
*		Large	591339	13		MEB	
*		Modest	592342	05		MEB	
*	[Mycelis muralis]		590345			LWG	Introduction
*	Polypodium interjectum		5934			RWMC	Recent survey inadequate
*	Ranunculus auricomus		593343		1972	1	A J Kerr, hereabouts 1981, MEB
*	Sorbus rupicola	Eight	591343	53		LWG	
*			592342			MEB	To 4m
*	Thalictrum minus		590338		1981		
*			591339		1989	1	
*			593340			LWG	
*	Viola hirta		590343			DGL	Recent survey inadequate
*			592343		1993	MEB	

Selected axiophytes: *Campanula latifolia*, 5833, *Carex acuta*, 5934, *Elymus caninus*, 591339, 591345, *Geranium sylvaticum*, 5833, 5934, *Helianthemum nummularium*, 5934, *Juniperus communis subsp. communis*, 590338, 592342, three bushes, *Populus tremula*, 592342, *Prunus padus*, 5833, *Solidago virgaurea*, 5833, 5934, *Stellaria nemorum*, 5833, 5934

Other axiophytes: Achillea ptarmica, Ajuga reptans, Allium ursinum, Brachypodium sylvaticum, Bromopsis ramosa, Cardamine amara, Festuca gigantea, Galium odoratum, Geum rivale, Hyacinthoides non-scripta, Hypericum hirsutum, Leontodon hispidus, Linum catharticum, Mercurialis perennis, Ononis repens, Origanum vulgare, Phyllitis scolopendrium, Polystichum aculeatum, Quercus petraea, Rhinanthus minor, Scirpus sylvaticus, Senecio aquaticus, Stellaria holostea, Thymus polytrichus, Valeriana officinalis, Veronica montana

Intrusive neophytes: Allium paradoxum, Doronicum pardalianches, Fallopia japonica, Heracleum mantegazzianum, Impatiens glandulifera

Former rare or scarce species: *Geranium sanguineum*, 5934, 1868, J Hardy, *Gnaphalium sylvaticum*, 5934, 1853, Dr G Johnston, 'abounds to excess', *Melica nutans*, 5934, 1983, J G Roger, *Milium effusum*, 5933, 1872, A Brotherston, perhaps an introduction at Bemersyde House, *Teesdalia nudicaulis*, 5934, 1877, A Brotherston

7. Redpath Dean, 5836, Habitat fragmentary

Dean woodland

S	Rare or scarce species	Popul ⁿ	GR-NT	10m	Date	Rec ^{der}	Comment
	Ranunculus auricomus	Three	582363	55	2005	JTM	Dr J T Mercer, roadside

Selected axiophytes: *Carex paniculata*, 581363, *Chrysosplenium alternifolium*, 585363, *Geranium sylvaticum*, 5836, *Prunus padus*, 580360, 585363

Other axiophytes: Achillea ptarmica, Ajuga reptans, Allium ursinum, Anemone nemorosa, Cardamine amara, Carex disticha, Galium odoratum, Geum rivale, Hyacinthoides non-scripta, Hypericum hirsutum, Luzula pilosa, Lysimachia nemorum, Mercurialis perennis, Phyllitis scolopendrium, Polystichum aculeatum, Quercus petraea, Rhinanthus minor, Sanicula europaea, Stellaria holostea, Valeriana officinalis, Veronica montana

Intrusive neophytes: Doronicum pardalianches, Rhododendron ponticum

Former rare or scarce species: *Euonymus europaeus*, 5836, 1835, Sir William Jardine, *Rubus saxatilis*, 5836, 1835, Sir William Jardine

8. Black Hill, 5836, 5837, Habitat good in part ♥♥

Acid grassland, screes

S	Rare or scarce species	Popul ⁿ	GR-NT	10m	Date	Rec ^{der}	Comment
	Cryptogramma crispa	4 cells	583369		2010	MEB	Scree
		13 cells	583370		2010	MEB	Scree
		4 cells	583371		2010	MEB	Scree
		5 cells	584369		2010	MEB	Scree
		22 cells	584371		2010	MEB	Scree
		13 cells	584372		2010	MEB	Scree
			585368	68	2010	MEB	Scree in whins
		6 cells	585372		2010	MEB	Scree
			586368	49	2010	MEB	Scree in whins
			586369	92	2010	MEB	Scree in whins
		9 cells	586372		2010	MEB	Scree
			586373	91	2010	MEB	Scree
			587369	02,	2010	MEB	Scree in whins
				14, 24			
		Two	587372	15	2010	MEB	Under rock overhang

Selected axiophytes: *Ceratocapnos claviculata*, 581368, 582368, 583367, 583370, 584367, 584372, 585367, 585368, 586369, *Equisetum sylvaticum*, 587375, *Juniperus communis subsp. communis*, 586372, one bush, *Viola lutea*, 586373

Other axiophytes: Achillea ptarmica, Anemone nemorosa, Galium odoratum, Hyacinthoides non-scripta

Former rare or scarce species: Diphasiastrum alpinum, 584372, 1977, A J Smith, MEB

9. Dryburgh, 5832, 5931, 5932, Habitat fragmentary

Ruderal, riverside, aquatic

S	Rare or scarce species	Popul ⁿ	GR-NT	10m	Date	Rec ^{der}	Comment
	Cerastium arvense		592327	05	2010	LWG	On basalt
	Clinopodium vulgare		595316		1995	MEB	
	Hypericum x desetangsii	Small	593324	16	2010	LWG	On basalt
	Lactuca virosa		594315		1999	LWG	
		Twelve	595316		1995	MEB	On rocks
		Two	595317	14	2005	MEB	
	[Malva moschata]		5932		2010	LWG	Near Wallace statue and fields near, introduction
	Persicaria lapathifolia		5832		2010	LWG	Riverside
	Ranunculus auricomus	2 patches	592322	65	2010	LWG	
			593324		2006	LWG	Near Chain Bridge
	Trifolium striatum		592327	05	2010	LWG	On basalt

Selected axiophytes: Agrimonia eupatoria, 586329, Elymus caninus, 594315, Knautia arvensis, 593324, Saxifraga granulata, 5932, Solanum dulcamara, 594315

Other axiophytes: Achillea ptarmica, Adoxa moschatellina, Alisma plantago-aquatica, Allium ursinum, Brachypodium sylvaticum, Conopodium majus, Galium odoratum, Hypericum hirsutum, Ononis repens, Polystichum aculeatum, Quercus petraea, Ranunculus aquatilis, Ranunculus bulbosus, Sanicula europaea, Scirpus sylvaticus, Valeriana officinalis, Veronica montana

Intrusive neophytes: Allium paradoxum, Doronicum pardalianches, Hyacinthoides x massartiana

Former rare or scarce species: *Arenaria serpyllifolia subsp. leptoclados*, 5931, 1907, Dr G C Druce, status unknown, [*Geranium lucidum*], 5931, 1836, presumed introduction, Dr F Douglas, [*Medicago minima*], 5931, 1946, Miss H M Brown, presumed introduction

10. Bemersyde Hill, Scott's View, 5933, 5934, Habitat moderately good in part ♥ Acid grassland, knowes

S	Rare or scarce species	Popul ⁿ	GR-NT	10m	Date	Rec ^{der}	Comment
	Cerastium arvense	Patch	593339	55	2008	MEB	
		4 cells	594340		2008	LWG	
	Cerastium semidecandrum		593342		1995	MEB	
			593344		1993	MEB	
			595343		1993	MEB	
	Filago minima	Two	591337	57	2008	MEB	
	Scleranthus annuus	One	591337	78	2010	MEB	Rocky bank
		4 cells	592338		2008	LWG	
		Large	593338	35	2010	LWG	
			593339	59	2010	LWG	Below road
	Spergularia rubra		590337	81	2008	LWG	
		One	591337	78	2008	MEB	
		Few	592338	87	2008	MEB	
			593338	09,	2008	MEB	
				19, 29			
		4 cells	593339		2008	LWG	
		Few	593342	11	2008	MEB,	Below whins
						PFB	
		Scattered	594343		2008	MEB	Above road
		Scattered	595342		2008	MEB	Above road
		Scattered	595343		2008	MEB	Above road

Selected axiophytes: *Stellaria pallida*, 595342, 596343

Other axiophytes: Thymus polytrichus, Vulpia bromoides

Former rare or scarce species: Botrychium lunaria, 5934, 1831, Dr W Baird

11. Halidean Mill Moss, 5934, 5935, Habitat fragmentary

Moss (and former pond)

S	Rare or scarce species	Popul ⁿ	GR-NT	10m	Date	Rec ^{der}	Comment
	Carex vesicaria		594350	12	2010	LWG	
	Galium palustre subsp.		5934		1999	LWG,	
	elongatum					KAV	
	Hippuris vulgaris		594349	26	2010	LWG	
			594350	70	2010	LWG	

Selected axiophytes: Carex paniculata, 5934, Menyanthes trifoliata, 5934

Other axiophytes: Alisma plantago-aquatica, Brachypodium sylvaticum, Carex disticha, Dactylorhiza fuchsii, Galium uliginosum, Potentilla palustris, Valeriana officinalis, Veronica scutellata

Former rare or scarce species: [Nuphar lutea], 5934, 1946, Miss H M Brown, presumed introduction, Silaum silaus, 5934, 1868, J Hardy

S	Rare or scarce species	Popul ⁿ	GR-NT	10m	Date	Rec ^{der}	Comment
	Carex vesicaria	Large	599367	34	2010	MEB,	
						LWG	
			600366		1995	MEB	
	Corallorhiza trifida	Seven	599367		1980	MEB	Not seen 2010
	Galium palustre subsp.		599365		2010	MEB,	
	elongatum					LWG	
		Large	600368	77	2010	MEB,	
						LWG	
	Pyrola minor	2 patches	599366	59, 68	2010	MEB,	
						LWG	
	Listera ovata	15	600367	94	2010	· · ·	
						LWG	
		30	600368	82	2010	· · ·	
						LWG	
		4 cells,	601367		2010	· · ·	
		50				LWG	
	Silaum silaus	One	598367	76	2010	MEB,	
						LWG	
	Trollius europaeus	Two	601366	49	2010	MEB,	
						LWG	
	Vaccinium oxycoccos	Large	599366	56,	2010	· · ·	
				73, 80		LWG	

12. Redpath Moss (part NT63), 5936, 6036, Habitat fine ♥♥♥ Carr woodland

Selected axiophytes: *Carex curta*, 599365, 599366, 600366, 600367, *Carex paniculata*, 599367, *Menyanthes trifoliata*, 599366, 600366, *Solanum dulcamara*, 598366, 599366, 601366

Other axiophytes: Achillea ptarmica, Briza media, Carex disticha, Carex flacca, Carex hostiana, Carex pulicaris, Dactylorhiza fuchsii, Dactylorhiza maculata, Dryopteris carthusiana, Erica tetralix, Galium uliginosum, Geum rivale, Helictotrichon pratense, Helictotrichon pubescens, Leontodon hispidus, Lychnis flos-cuculi, Potentilla palustris, Trifolium medium, Valeriana dioica, Veronica scutellata

13. Sundry arable habitats NT53, Habitat fragmentary

S	Rare or scarce species	Popul ⁿ	GR-NT	10m	Date	Rec ^{der}	Comment
	Atriplex littoralis		585346		2003	LWG	Gledswood, set-aside
	Fumaria densiflora		595398		2000	LWG	West Morriston, set-aside
			598354		2005	LWG	Halidean Mill, sown grass
	Hypericum humifusum		595398		2000	LWG	West Morriston, set-aside
	Persicaria lapathifolia		592352		1999	LWG	Halidean Mill, turnips
			598354		2005	LWG	Halidean Mill, sown grass
	Vicia sativa subsp. segetalis		596355		1981	MEB	Craighouse, rape

Selected axiophytes: *Galeopsis speciosa*, 5832, Dryburgh, 591398, Grizzlefield, *Lamium confertum*, 592352, 598354, Halidean Mill

14. Sundry NT53, Habitat fragmentary

S	Rare or scarce species	Popul ⁿ	GR-NT	10m	Date	Rec ^{der}	Comment
	Carex vesicaria		579398		1995	MEB	Grizzlefield, pond west of, dried-up
							pond [recorded as 579387]
	Cynoglossum officinale	Few	598363	11,	2010	MEB,	Park Quarry, three flowering plants
				12, 24		LWG	and several rosettes

Selected axiophytes: *Geranium sylvaticum*, 596362, Redpath Hill, *Menyanthes trifoliata*, 587379, Georgefield, pond south of

Former rare or scarce species: *Galium mollugo*, 5939, 1931, A A Falconer, West Morriston, possible introduction

NT54 Lauder (Systematic sample survey 1997, further samples to 2009)

Hectad Description

Overview

78% of the hectad NT54 is in Berwickshire. It lies between 116m by the Leader Water by Carolside and 368m at Inchkeith Hill. This is the heart of Lauderdale with productive farmland on the Old Red Sandstone. Away from the vale, the hill land lies on acid Silurian rocks and is mainly improved grassland except for the moorland on Lauder Common.

There is a modest amount of forestry. The town of Lauder has a small industrial estate on the site of the old railway station. The policies of Thirlestane Castle lie adjacent to the town. The A68 and A697 trunk roads cross the hectad.

Habitats

The **mixed woodland** of alder, elm, ash and oak that is so much a feature beside the lower part of the Leader Water in NT53 continues through the policies of Carolside and Chapel on Leader to Whitslaid. More fragmentary woodland and scrub is found by the Boondreigh Water. The woods are discontinuous and much modified by plantings but botanical interest remains, especially on the steepest banks. *Prunus padus* and *Saxifraga granulata* are features of the woodland. *Euonymus europaeus* is present as a presumed native at Carolside and Whitslaid. Carolside also has *Lathraea squamaria* and *Melica uniflora*. Chapel on Leader and Whitslaid have *Clinopodium vulgare* while the latter adds *Ranunculus auricomus* and *Rosa pimpinellifolia*. *Ranunculus auricomus* also occurs by the Boondreigh Water with *Solidago virgaurea* and a few native bushes of *Viburnum opulus*. *Allium paradoxum* and *Claytonia sibirica* have spread down the Leader Water from Boon Bridge.

There were formerly extensive oakwoods by the Earnscleugh Water at Edgarhope Wood, but only a few oaks remain there at the foot of conifer plantations. Lower down the burn at Drummonds-hall there is mixed woodland at the transition from the Old Red Sandstone to the Silurian, but it is almost all plantation and the botanical interest is fragmentary.

The **riversides** of the upper Leader and Boondreigh Waters have extensive banks of sand and gravel, with *Lepidium heterophyllum* constant. The extent of the sand and gravel increases upstream from Thirlestane Castle and is notable at Boon Bridge and up the Boondreigh Water. Here *Chenopodium bonus-henricus* and *Mimulus x robertsii* have become widely naturalised and

Rhinanthus minor is occasional. There are pools and oxbows in places, especially up the Boondreigh Water with *Cardamine amara*, *Iris pseudacorus* and *Lychnis flos-cuculi*.

The **hill burns** are quite varied. The finest botanical feature of the hectad is the juniper scrub up the Blythe Water, the name for the upper part of the Boondreigh Water. This has recently been altered by extensive planting of juniper and the naturalness of the site has been somewhat spoilt in the process. Other species of interest there include *Carex laevigata*, *Geranium sylvaticum*, *Helianthemum nummularium* and *Solidago virgaurea*. Where the Brunta Burn runs into the Blythe Water there is a wet meadow with *Veronica catenata*.

The Lauder Burn has its source in Roxburghshire at Threepwood Moss. The upper Berwickshire sections of the burn have an aquatic flora of a type not surviving elsewhere in the county comprising *Apium inundatum*, *Potamogeton alpinus* and *Sparganium emersum* with *Senecio aquaticus* at the banks. Flushed areas adjacent have *Carex paniculata*, *Crepis paludosa* and *Valeriana dioica*. There are rocky places and screes near the burn with a varied flora including *Gymnocarpion dryopteris*, *Juniperus communis* and *Viola lutea*. The Harry Burn awaits detailed survey but is thought to be much less varied.

Lauder Common is **moorland** of unprepossessing appearance. Its modest flora is of some interest as it has been less regularly burned than the Lammermuir grouse moors and patches of active *Sphagnum* survive with *Erica tetralix* and *Narthecium ossifragum*. However the adjacent moorland-edge at Muircleugh is largely drained but, though *Ranunculus hederaceus* is still present in quantity, there is a considerable list of local extinctions.

There is a modest but interesting **wetland** at Pickie Moss with *Carex curta*, *Carex paniculata*, *Pedicularis palustris* and *Salix repens*. *Pyrola minor* grows in the willow carr. A farm pond at Legerwood formerly had *Apium inundatum* and *Rumex palustris* at its muddy margins but the pond is now fenced and such mud communities have not been seen there recently though the charophyte *Nitella flexilis/opaca agg.* was recorded in 1997. A small colony of *Trollius europaeus* survives by the Washing Burn but with few associates of note.

The **policies** of Thirlestane Castle are where Andrew Brotherston collected the nationally rare *Carex muricata subsp. muricata* on several occasions from 1874 to 1878, but it has not been seen since. Well-authenticated specimens are preserved at the Natural History Museum in London. It may have been introduced accidentally with a seed-mixture of grasses and sedges to naturalise in woodland as *Milium effusum* was recorded before 1902 and *Luzula luzuloides* and *Carex divulsa subsp. leersii* are present today. The policy woodlands have only modest botanical interest unless *Epipactis helleborine* survives: this was last seen at Standalane Plantation in 1982.

The **arable fields** are well managed and arable weeds are few, though the fields at the edge of the town at Lauder have occasional weedy corners. There have been a few surprises: *Fumaria purpurea* turned up at the Golf Course in 2004 and *Bromus commutatus* near the Milsie Burn in 2007. *Galeopsis speciosa* is occasional, being much less frequent here than in the adjacent hectad NT64. *Aethusa cynapium* has been seen only as a weed below a wall at Legerwood Kirk.

The **town** of Lauder has notable high stone walls with a range of neophytes including *Euphorbia cyparissias* and *Cymbalaria muralis*. *Cymbalaria hepaticifolia* and *C. pallida* also occur around the town. *Viola tricolor* has been seen on the industrial estate.

The **roadsides** have the now-familiar halophytes including *Cochlearia danica* and *Sagina maritima* from 2007, while *Rumex longifolius* is quite frequent further from the tarmac. The *Cochlearia* has been notably slow to colonise the A68 south from Edinburgh. There is a remarkable colony of

Erinus alpinus by the A68 at Chapel on Leader where it has colonised a rock cutting on the Old Red Sandstone in quantity.

GR - NT	Ref	Site	Habitats
5045, 5046, 5146	1	Lauder Common, east section,	Moorland and moorland edge
		Muircleugh	
5144, 5145, 5146,	2	Lauder Burn	Burnsides and screes
5246			
5247, 5347	3	Lauder	Ruderal
5248, 5347, 5348	4	Thirlestane Castle	Riversides, policy woodland
5448, 5449	5	Edgarhope Wood, Drummonds-hall	Former oakwood
5540, 5640	6	Kedslie	Woodland
5640	7	Carolside, north section	Wooded riversides
5542, 5641, 5642	8	Chapel on Leader	Wooded riversides
5544	9	Whitslaid	Wooded riversides
5545	10	Boon Bridge	Sand and gravel at riverside
5645, 5646, 5647,	11	Boondreigh Water, Dod Mill	Burnsides, part wooded
5747, 5848			
5748, 5749, 5848	12	Blythe Water	Juniper scrub
5848	13	Pyatshaw Meadow, by Brunta Burn,	Pasture with wetland
		Blythe Water	
5843	14	Legerwood Pond	Farm pond
5844, 5944	15	Pickie Moss	Mire with carr woodland
54	16	Sundry	Arable habitats
54	17	Sundry	Sundry habitats

Index of Sites NT54 Lauder

Site Register NT54 Lauder

1. Lauder Common, east section, Muircleugh, 5045, 5046, 5146, Habitat moderately good in part ♥

Moorland and moorland edge

S	Rare or scarce species	Popul ⁿ	GR-NT	10m	Date	Rec ^{der}	Comment
	Lycopodium clavatum	Two	509471	40	2009	MEB	Old track, overgrown with Calluna

Selected axiophytes: Ceratocapnos claviculata, 501461, Narthecium ossifragum, 502457, Viola lutea, 502473

Other axiophytes: Briza media, Dactylorhiza maculata, Erica tetralix, Festuca pratensis, Isolepis setacea, Rhinanthus minor, Thymus polytrichus, Valeriana dioica

Former rare or scarce species: *Botrychium lunaria*, 5046, 1873, A Kelly, very abundant, *Genista anglica*, 5046, 1902, A Kelly, W Shaw, *Gentianella campestris*, 5046, 1873, A Kelly, in some places the old lea is perfectly purpled with it, *Lycopodium clavatum*, 5046, 1965, DGL, *Ophioglossum vulgatum*, 5046, 1873, A Kelly, over an area of several acres, *Sedum villosum*, 5045, 1902, A Kelly, W Shaw, *Silaum silaus*, 5046, 1902, A Kelly, W Shaw, Fir Stell

2. Lauder Burn, 5144, 5145, 5146, 5246, Habitat good VV

Burnsides and screes

S	Rare or scarce species	Popul ⁿ	GR-NT	10m	Date	Rec ^{der}	Comment
	Apium inundatum	Large	516452		1997	MEB	
	Potamogeton alpinus		516452		1997	MEB	
	Rosa pimpinellifolia	Patch	516458	34	2004	MEB	
	Sparganium emersum		516452		1997	MEB	

Selected axiophytes: Callitriche hermaphroditica, 5145, Campanula latifolia, 513455, Carex paniculata, 517449, Festuca filiformis, 517457, Geranium sylvaticum, 5145, Gymnocarpium dryopteris, 519462, 522465, 5347, Helianthemum nummularium, 5144, 516458, 5146, 520440, Juniperus communis subsp. communis, 517442, 518441, 519461, 519462, 520462, nine bushes, Prunus padus, 5145, Viola lutea, 519457, 524467

Other axiophytes: Achillea ptarmica, Ajuga reptans, Carex caryophyllea, Carex disticha, Carex flacca, Carex pulicaris, Conopodium majus, Crepis paludosa, Dactylorhiza maculata, Erica tetralix, Festuca pratensis, Galium uliginosum, Geum rivale, Iris pseudacorus, Linum catharticum, Luzula pilosa, Lychnis flos-cuculi, Lysimachia nemorum, Mercurialis perennis, Potentilla palustris, Senecio aquaticus, Stellaria holostea, Thymus polytrichus, Trifolium medium, Triglochin palustre, Valeriana dioica

Intrusive neophytes: Heracleum mantegazzianum, Sedum album, Symphoricarpos albus

Former rare or scarce species: *Botrychium lunaria*, 5246, 1886, Rev T Martin, *Coeloglossum viride*, 5145, 1873, A Kelly, old lea at Muircleugh, *Cryptogramma crispa*, 5246, 1886, Rev T Martin, Chester Hill, *Ophioglossum vulgatum*, 5145, 1886, Rev T Martin, pasture near Muircleugh, *Ophioglossum vulgatum*, 5246, 1886, Rev T Martin, Chester Hill, *[Ranunculus circinatus]*, 526471, 1974, COB, possible error

3. Lauder, 5247, 5347, Habitat fragmentary

Ruderal

Selected axiophytes: Chenopodium bonus-henricus, 5247

Intrusive neophytes: Buddleja davidii, Crocosmia x crocosmiiflora, Sedum album, Symphoricarpos albus

4. Thirlestane Castle, 5248, 5347, 5348, Habitat fragmentary

Riversides, policy woodland

S	Rare or scarce species	Popul ⁿ	GR-NT	10m	Date	Rec ^{der}	Comment
	[Carex divulsa subsp.		534477		1997	MEB	Introduction
	leersii]						
	[Montia fontana subsp.		534476		1997	MEB	Weed on drive
	chondrosperma]						

Selected axiophytes: *Chenopodium bonus-henricus*, 539476, 533484, naturalised by Leader Water, *Chrysosplenium alternifolium*, 542483, 545488, *Geranium sylvaticum*, 530471, 5348, 542483, *Gymnocarpium dryopteris*, 5248, *Prunus padus*, 542483

Other axiophytes: Ajuga reptans, Alchemilla filicaulis subsp. vestita, Allium ursinum, Anemone nemorosa, Callitriche hamulata, Carex acutiformis, Carex disticha, Carex flacca, Conopodium majus, Dactylorhiza maculata, Dactylorhiza purpurella, Geum rivale, Iris pseudacorus, Luzula pilosa, Lychnis flos-cuculi, Lysimachia nemorum, Mercurialis perennis, Origanum vulgare, Ranunculus aquatilis, Rhinanthus minor, Stellaria holostea, Valeriana officinalis

Intrusive neophytes: Allium paradoxum, Rhododendron ponticum, Symphoricarpos albus

Former rare or scarce species: *Blysmus compressus*, 5348, 1873, A Kelly, very plentiful, [*Carex muricata subsp. muricata*], 5347, 1878, A Brotherston, perhaps an introduction, *Epipactis helleborine*, 5248, 1982, Miss L Whiteside, *Hippuris vulgaris*, 5348, 1902, A Kelly, W Shaw, [*Milium effusum*], 5347, 1874, A Kelly, perhaps an introduction, [*Plantago media*], 5347, 1902, W Shaw, Castle lawn, perhaps an introduction, *Platanthera bifolia*, 5347, 1902, A Kelly, W Shaw, *Pyrola minor*, 5248, 1902, A Kelly, W Shaw, *Ranunculus circinatus*, 530472, 1989, Dr PS Lusby, *Viburnum opulus*, 5347, 1902, A Kelly, W Shaw

5. Edgarhope Wood, Drummonds-hall, 5448, 5449, Habitat fragmentary Former oakwood

Selected axiophytes: *Callitriche hermaphroditica*, 542483, *Chrysosplenium alternifolium*, 542483, 545488, *Geranium sylvaticum*, 542483, *Prunus padus*, 542483

Other axiophytes: Phyllitis scolopendrium, Polystichum aculeatum, Quercus petraea

Former rare or scarce species: Crepis mollis, 5449, 1853, Dr G Johnston, by the Earnscleugh Water

6. Kedslie, 5540, 5640, Habitat fragmentary

Woodland

Selected axiophytes: Campanula latifolia, 555404, Chrysosplenium alternifolium, 564405

Other axiophytes: Adoxa moschatellina

7. Carolside, north section, 5640, Habitat moderately good ♥

Wooded riversides

S	Rare or scarce species	Popul ⁿ	GR-NT	10m	Date	Rec ^{der}	Comment
	Euonymus europaeus	Patch	564405		1995	MEB	
	[Geranium lucidum]		564405		1995	MEB,	Introduction
						PFB	
	Lathraea squamaria		564405		1995	MEB,	
						PFB	
	Melica uniflora		564405		1995	MEB,	
						PFB	

Selected axiophytes: Prunus padus, 5640, Saxifraga granulata, 563403

Other axiophytes: Adoxa moschatellina, Alisma plantago-aquatica, Brachypodium sylvaticum, Cardamine amara, Carex caryophyllea, Carex flacca, Conopodium majus, Galium odoratum, Geum rivale, Hyacinthoides non-scripta, Hypericum hirsutum, Iris pseudacorus, Mercurialis perennis, Origanum vulgare, Polystichum aculeatum, Stellaria holostea, Valeriana officinalis

8. Chapel on Leader, 5542, 5641, 5642, Habitat moderately good ♥ Wooded riversides

S	Rare or scarce species	Popul ⁿ	GR-NT	10m	Date	Rec ^{der}	Comment
	Clinopodium vulgare		563413		1997	MEB	
	[Hypericum		563415		1997	MEB	Casual in strawberry field
	humifusum]						
	Melica uniflora		5641		1997	MEB	
	[Salix caprea subsp.		563413		1997	MEB	Probably planted
	sphacelata]						

Selected axiophytes: *Chrysosplenium alternifolium*, 558427, [*Cystopteris fragilis*], 5641, walls, *Elymus caninus*, 5641, *Geranium sylvaticum*, 5641, *Prunus padus*, 563413, *Saxifraga granulata*, 5641

Other axiophytes: Adoxa moschatellina, Brachypodium sylvaticum, Bromopsis ramosa, Cardamine amara, Galium odoratum, Hypericum hirsutum, Iris pseudacorus, Lysimachia nemorum, Mercurialis perennis, Phyllitis scolopendrium, Polystichum aculeatum, Stellaria holostea, Valeriana officinalis

Intrusive neophytes: 8, Allium paradoxum, Doronicum pardalianches, Rhododendron ponticum, Symphoricarpos albus

Former rare or scarce species: [Malva moschata], 5641, 1902, A Kelly, W Shaw, introduction

9. Whitslaid, 5544, Habitat moderately good ♥

Wooded riversides

S	Rare or scarce species	Popul ⁿ	GR-NT	10m	Date	Rec ^{der}	Comment
	Carex pendula		5544		2006	JTM	Mercer
	Clinopodium vulgare		558440		2002	LWG	
	Euonymus europaeus	Four	558440		2002	LWG	
	Melica uniflora		558440		2002	LWG	
	Myosotis ramosissima		5544		2006	JTM	Mercer
	Ranunculus auricomus	Modest	557440		2008	LWG	Good patch
	Rosa pimpinellifolia		558440		2002	LWG	

Selected axiophytes: *Campanula latifolia*, 557440, *Chrysosplenium alternifolium*, 5544, [*Cystopteris fragilis*], 5544, wall, *Geranium sylvaticum*, 5544, *Prunus padus*, 5544

Other axiophytes: Adoxa moschatellina, Ajuga reptans, Anemone nemorosa, Conopodium majus, Geum rivale, Hypericum hirsutum, Iris pseudacorus, Lysimachia nemorum, Mercurialis perennis, Stellaria holostea, Valeriana officinalis

Intrusive neophytes: Allium paradoxum

10. Boon Bridge, 5545, Habitat moderately good ♥

Sand and gravel at riverside

S	Rare or scarce species	Popul ⁿ	GR-NT	10m	Date	Rec ^{der}	Comment
	Spergularia rubra		557456		2008	LWG	

Selected axiophytes: *Chenopodium bonus-henricus*, 557455, 557456, naturalised by Leader Water, *Chrysosplenium alternifolium*, 557456

Other axiophytes: Ajuga reptans, Cardamine amara, Crepis paludosa, Dactylorhiza fuchsii, Galium odoratum, Geum rivale, Iris pseudacorus, Lysimachia nemorum, Ranunculus bulbosus, Rhinanthus minor, Stellaria holostea, Trifolium medium, Valeriana officinalis

Intrusive neophytes: Allium paradoxum

11. Boondreigh Water, Dod Mill, 5645, 5646, 5647, 5747, 5848, Habitat good ♥♥

Burnsides, part wooded

S	Rare or scarce species	Popul ⁿ	GR-NT	10m	Date	Rec ^{der}	Comment
	Ranunculus auricomus		565475		1997	MEB	
	Ranunculus auricomus		5747		1997	MEB	
	Spergularia rubra		5645		1997	MEB	
	Viburnum opulus		560456		1997	DGL	

Selected axiophytes: Agrimonia eupatoria, 562456, Chenopodium bonus-henricus, naturalised by burn, 5747, Chrysosplenium alternifolium, 565475, Geranium sylvaticum, 575478, Prunus padus, 5645, 570476, Saxifraga granulata, 5645, 565460, 5747, Solidago virgaurea, 5747

Other axiophytes: Adoxa moschatellina, Ajuga reptans, Anemone nemorosa, Callitriche hamulata, Cardamine amara, Carex flacca, Conopodium majus, Crepis paludosa, Festuca gigantea, Galium odoratum, Geum rivale, Hyacinthoides non-scripta, Lychnis flos-cuculi, Mercurialis perennis, Stellaria holostea, Trifolium medium, Valeriana officinalis

Former rare or scarce species: *Cirsium heterophyllum*, 5647, 1874, A Brotherston, Dean near ruins of Old Thirlestane Castle, *Gymnadenia conopsea subsp. densiflora*, 5848, 1872, Dr P W Maclagan, [*Rumex pseudoalpinus*], 5647, 1874, A Kelly, glade of East Water (the east boundary of Lauderdale, but also apparently used for Leader Water), introduction, *Trollius europaeus*, 5647, 1902, W Shaw, Thirlestane, abundant in an old grass field (ambiguous locality, but plausible associate of *Cirsium heterophyllum*), [*Vicia sativa subsp. segetalis*], 5647, 1965, AGL, roadside, naturalised intrduction

12. Blythe Water, 5748, 5749, Habitat excellent ♥♥♥♥

Juniper scrub

S	Rare or scarce species	Popul ⁿ	GR-NT	10m	Date	Rec ^{der}	Comment
	Carex laevigata	Large	575497		1999	MEB,	
						PFB	

Selected axiophytes: *Ceratocapnos claviculata*, 573498, *Geranium sylvaticum*, 5749, *Helianthemum nummularium*, 5749, *Juniperus communis subsp. communis*, 576486 to 579492, eighteen 100m cells, 121 bushes, *Solidago virgaurea*, 5749

Other axiophytes: Ajuga reptans, Alchemilla filicaulis subsp. vestita, Anemone nemorosa, Briza media, Carex disticha, Carex flacca, Conopodium majus, Dactylorhiza maculata, Galium uliginosum, Geum rivale, Linum catharticum, Luzula pilosa, Lychnis flos-cuculi, Lysimachia nemorum, Rhinanthus minor, Stellaria holostea, Thymus polytrichus, Trifolium medium

13. Pyatshaw Meadow, by Brunta Burn, Blythe Water, 5848, Habitat moderately good in part ♥

Pasture with wetland

S	Rare or scarce species	Popul ⁿ	GR-NT	10m	Date	Rec ^{der}	Comment
	Carex laevigata	Clump	580483		1999	MEB,	
						PFB	
	Veronica catenata		584483		1991	MEB	

Other axiophytes: Achillea ptarmica, Festuca pratensis

14. Legerwood Pond, 5843, Habitat fragmentary

Farm pond

Charophytes: Nitella flexilis/opaca agg., 584439, 1997, J J Day

Selected axiophytes: Zannichellia palustris, 584436

Other axiophytes: Carex disticha, Festuca pratensis, Iris pseudacorus, Thymus polytrichus, Trifolium medium, Valeriana officinalis

Former rare or scarce species: *Apium inundatum*, 5843, 1960, AGL, *Ranunculus peltatus*, 5843, 1961, DGL, *Rumex palustris*, 5843, 1960, AGL

15. Pickie Moss, 5844, 5944, Habitat good ♥♥

Mire with carr woodland

S	Rare or scarce species	Popul ⁿ	GR-NT	10m	Date	Rec ^{der}	Comment
	Pyrola minor		5844		1997	MEB,	
						PFB	

Selected axiophytes: Carex curta, 5844, Carex paniculata, 5844, Festuca filiformis, 5844, Pedicularis palustris, 5844, Salix repens, 5844

Other axiophytes: Achillea ptarmica, Carex acutiformis, Conopodium majus, Dactylorhiza maculata, Dryopteris carthusiana, Erica tetralix, Luzula pilosa, Lychnis flos-cuculi, Potentilla palustris, Rhinanthus minor, Valeriana officinalis, Veronica scutellata

Former rare or scarce species: Drosera rotundifolia, 5844, 1972, R Harper

16. Sundry arable habitats NT54, Habitat fragmentary

S	Rare or scarce species	Popul ⁿ	GR-NT	10m	Date	Rec ^{der}	Comment
	Bromus commutatus		544458		2007	LWG	Blainslie, north of Milsie Burn, quite
							plentiful in barley, in field corner
	Fumaria purpurea		528465		2004	JTM	Mercer, Lauder Golf Course
	Persicaria lapathifolia		562422		1999	LWG	Birkenside, Earlston

Selected axiophytes: *Galeopsis speciosa*, 531472, Lauder, Calfward Park, 545462, Lauder, Lauder Barns farm, 5543, Birkenside, Leader Water and oxbow near, 553455, Lauder, St Leonard's farm, 568400, Earlston, Huntshaw farm, 5641, Chapel on Leader, 564468, East Mains, near, *Lamium amplexicaule*, 527463, Lauder Common, bank of new pond on Golf Course, 573427, Legerwood Burn, 5747, Cambridge, south of, *Lamium confertum*, 566400, Huntshaw Hill, 568400, Earlston, Huntshaw farm

Former rare or scarce species: Stachys arvensis, 5247, 1902, A Kelly, W Shaw, Crofts

17. Sundry NT54, Habitat fragmentary

S	Rare or scarce species	Popul ⁿ	GR-NT	10m	Date	Rec ^{der}	Comment
	[Aethusa cynapium]		594434		1997	MEB	Weed at Legerwood Kirk
	Catabrosa aquatica	Large	572426		2004	LWG	Birkenside, old mill pond
	[Convolvulus arvensis]		5146		1999	LWG,	Velander, Lauder Burn, weed cast
						KAV	out from Lauder
	Hippuris vulgaris		572426		2004	LWG	Birkenside, old mill pond
	Sherardia arvensis		512483		2006	JM,	Muscott, Harry Burn, near
						ENHS	
	Trollius europaeus	Six	519476		2003	JTM	Mercer, Washing Burn
	Viola tricolor subsp.		522482		1997	MEB	Lauder, near old railway
	tricolor						

Selected axiophytes: *Callitriche hermaphroditica*, 5543, Birkenside, Leader Water and oxbow near, 584483, Pyatshaw Burn, mouth of, *Campanula latifolia*, 549464, West Mains, near, *Ceratocapnos claviculata*, 5747, Cambridge, south of, 598498, Bruntaburn Mill, *Juniperus communis subsp. communis*, 536404, Kedslie Hill, six bushes, *Primula veris*, 584482, Lauder, near, *Prunus padus*, 549464, West Mains, near, *Ranunculus trichophyllus*, 5543, Birkenside, Leader Water and oxbow near, *Viola lutea*, 525437, Lauder Burn, near source

Former rare or scarce species: *Galium mollugo*, 5249, 1902, A Kelly, W Shaw, Newmills, Lauder, *Genista anglica*, 5947, 1931, A A Falconer, Whiteburn, Lauder, *Linnaea borealis*, 5642, 1894, R H Dunn, Birkhill,

Lauder, *Pyrola minor*, 5948, 1869, J Hardy, Spottiswoode, near, *Vicia orobus*, 5247, 1902, A Kelly, W Shaw, Lauder, vicinity of

NT55 Carfraemill (resurveyed 2009)

Hectad Description

Overview

All of the hectad NT55 is in Berwickshire. It lies between 170m by the Leader Water below Lauderhaugh and 513m at Seenes Law. While the hectad has productive farmland in Lauderdale on the Old Red Sandstone, that is only a relatively small area near the Leader Water below Carfraemill. The rest of the hectad is in the heart of the Lammermuirs on acid Silurian rocks. The land is open grouse moor dissected by a series of burns running south into the Leader Water, except in the northeast which lies across the watershed at the head of the Dye Water.

There is as yet no extensive forestry nor are there wind farms, though a line of pylons crosses the north of the hectad serviced by a well-built track. There is an established plantation at Edgarhope Wood and more recent plantings are evident in the lower sections of the hill burns, many of them orientated to the development of the shooting estates. These are now supplemented by annually-cultivated game strips or longer-term sowings and by new ponds.

Access is available up the main burns. From Dodcleugh for Kelphope Burn, from Longcroft for Soonhope and Whalplaw Burns, from Blythe for the upper Blythe Water, from Spottiswoode for the Brunta Burn and from Byrecleugh for the upper Dye Water. Tollishill gives access to the tops via the upland tracks servicing the pylons and the grouse moors. These tops include Crib Law 509m and Seenes Law 513m. Alternative hill routes are the Herring Road, an old drove road, from Burncastle and the Southern Upland Way from Wanton Walls to Twin Law.

Habitats

The **heather moorland** is almost exclusively managed by muirburn optimised to the grouseshooting interests. This is not a happy outcome from a botanical viewpoint as it leaves very uniform species-poor communities. While the moors can never have been at all species-rich it is the peatland communities that have suffered most. The Lammermuir peats are mostly very thin and active *Sphagnum* has now been wholly destroyed over much of the area by centuries of muirburn. Species that have suffered include *Erica tetralix*, *Eriophorum vaginatum*, *Empetrum nigrum* and *Vaccinium myrtillus*. *Narthecium ossifragum* is unknown in the hectad but is likely to have occurred in the past. *Genista anglica* is the most recent casualty and was not refound anywhere in the hectad in 2009. Its exact requirements are a little obscure but the frequency of the muirburn appears to be the main problem. Species of the drier slopes have continued to prosper, especially *Erica cinerea* which is locally abundant.

True **blanket bog** with deep peat has been almost entirely lost. There are degraded fragments at North Hart Law and Little Reds Cleugh but the *Rubus chamaemorus* once associated with them was not refound in 2009. Active *Sphagnum* does survive on a few steep north-facing banks in the cleughs and here there are small colonies of *Listera cordata* with a few plants of *Vaccinium vitis-idaea*, otherwise known only on the summit of Crib Law. Clubmosses were formerly found in the open moorland but have disappeared from that habitat, whether from the frequency of muirburn or eutrophication. However *Lycopodium clavatum*, with one plant of *Diphasiastrum alpinum*, has

colonised the **stony sides of the track** servicing the pylons, especially in the passing places where the plants are little disturbed.

The burnsides are where most of the botanical interest is concentrated. However much of the habitat away from the heather is species-poor **acid grassland**, though that in itself is a habitat of interest. Here one may savour the simple delights of *Lotus corniculatus* and *Thymus polytrichus*. There are also areas of **neutral grassland** with a wider range of species including *Helianthemum nummularium*, but these are localised. Of greater interest are the **screes and rocky places** by the burns which support healthy juniper colonies and populations of such species as *Euphrasia micrantha*, *Gymnocarpion dryopteris*, *Rosa pimpinellifolia* and *Solidago virgaurea*. The best juniper is at Dodcleugh, by the Whalplaw Burn and the Earnscleugh Water (most of the Blythe Water juniper is just south of the hectad). Some of the **cleughs** are quite rich in ferns, especially *Oreopteris limbosperma*, and are now well-colonised by *Epilobium brunnescens* but more montane species are absent. **Native woodland** is very poorly represented, with scraps of birchwood up the Soonhope Burn apparently no longer host to *Melampyrum pratense*.

The botanist soon finds himself working the burnsides for **wetland communities** and these are far from plentiful. *Juncus articulatus* flushes are only modestly widespread and those with a base-rich influence are scarce. Nevertheless species such as *Carex disticha*, *Geum rivale* and *Valeriana dioica* are not rare. There are two types of more specialised flushes that are of special interest. First and foremost are the **open acid flushes dominated by bryophytes** where *Sedum villosum* can be plentiful. These communities are kept open by a steady flow of spring water. There are not very many of them and they may be changing. A high proportion of the *Sedum villosum* populations recorded around 20 years before were not refound in 2009, especially those lower down the burns. The provisional conclusion is that a number have succumbed to invasion by *Juncus* species (especially *J. effusus*) perhaps mainly as a result of eutrophication. The best *Sedum villosum* flushes are even rarer. There is a fine flush in the upper Whalplaw Burn with *Eriophorum latifolium* and *Eleocharis quinqueflora* and two in the Wheel Burn, a tributary of the Blythe Water, are of a type not found elsewhere in Berwickshire with *Anagallis tenella*, *Parnassia palustris*, *Pedicularis palustris* and *Sagina nodosa*.

An interesting wetland occurs unexpectedly below Addinston Hill in the form of a substantial **wet meadow** on a heavily flushed slope. This is dominated by *Juncus acutiflorus* and *J. articulatus* accompanied by such species as *Achillea ptarmica*, *Briza media*, *Crepis paludosa*, *Geum rivale*, *Lychnis flos-cuculi* and *Valeriana dioica*, all in plenty.

But there is one splendid site that refuses to fit into any simple list of habitats as it includes a **mix of woodland, woodland-edge, base-rich rocky knowes, burnsides and flushed areas**. This is at Cromwells by the Brunta Burn and home to *Carex laevigata, C. pallescens, Crepis mollis, Gymnadenia conopsea, Helianthemum nummularium, Melica uniflora* and *Rosa pimpinellifolia* with *Prunus padus* and *Saxifraga granulata* by the burn and *Hyacinthoides non-scripta* in the wood.

The hill burnsides themselves are only modestly species-rich but below Longcroft the Cleekimin Burn has extensive **gravels** with a rather ruderal flora including plentiful *Carduus crispus*, usually thought of as a more lowland species. *Lepidium heterophyllum* is a specialty of the gravels of the Leader Water as a whole as is *Chenopodium bonus-henricus*, while *Mimulus guttatus* and *M. x robertsii* are sometimes spectacular in the **ox-bows** with *Ranunculus aquatilis*. *Mimulus x burnetii* is plentiful by the Kelphope Burn. The **damp grassland** adjacent to the Cleckimin Burn and by the Leader Water itself has frequent *Festuca pratensis* and a little *Isolepis setacea*. Just below Carfraemill the Leader Water has well-flushed riversides with much *Geum rivale* and *Iris pseudacorus* together with a little *Chrysosplenium alternifolium* and *Crepis paludosa*.

Edgarhope wood is a plantation on a **former oak wood** site that still has good banks of *Hyacinthoides non-scripta*. Hazeldean Wood has *Prunus padus* as well as hazel, though the wood is only a small group of trees by the lower Kelphope Burn.

Addinston, at the very edge of the arable area, has a diverse **arable weed flora** probably reflecting the light soils and a history of periods in grass between cultivations. Species present include *Fumaria officinalis subsp. wirtgenii, Fumaria purpurea, Lamium amplexicaule, L. confertum, L. hybridum, Persicaria lapathifolia* and *Sherardia arvensis. Galeopsis speciosa* occurs elsewhere in the hectad on less well-drained soil.

GR - NT	Ref	Site	Habitats
5052, 5152	1	Carfraemill, Leader Water near	Flushed riverside
5155	2	Addinston Hill, wet meadow north of	Wet meadow
5157, 5158, 5159	3	Kelphope Burn	Acid burnsides and flushes, juniper colony
5259	4	Crib Law, south section	A somewhat stony hilltop
5255, 5354, 5355	5	Soonhope Burn, lower section	Acid burnsides with fragmentary woodland
5356, 5357, 5358, 5359	6	Soonhope Burn, upper section	Upland burnsides, cleughs and flushes
5353, 5354, 5355,	7	Whalplaw Burn, lower section	Burnsides, cleughs and screes
5454, 5455			with juniper
5456, 5457, 5556, 5557, 5558	8	Whalplaw Burn, upper section	Burnsides and flushes
5451, 5452, 5553, 5554, 5654, 5655	9	Earnscleugh Water	Acid burnsides with juniper
5559, 5659	10	Seenes Law	Upland summits
5650, 5651, 5750, 5751	11	Wheel Burn, Blythe Water	Rich flush communities, slightly base-rich stony banks with juniper
5758, 5759, 5858, 5859, 5958, 5959	12	Dye Water, upper section	Cleughs and former blanket bog
5950, 5951	13	Cromwells, Brunta Burn	Base-rich knowes and burnside woodland-edge
55	14	Sundry	Arable habitats
55	15	Sundry	Sundry habitats

Index of Sites NT55 Carfraemill

Site Register NT55 Carfraemill

1. Carfraemill, Leader Water near, 5052, 5152, Habitat moderately good ♥ Flushed riverside

S	Rare or scarce species	Popul ⁿ	GR-NT	10m	Date	Rec ^{der}	Comment
	[Hypericum maculatum	4x4m	509528	88	2009	MEB	Carfraemill, near, top of bank at
	subsp. obtusiusculum]						fence line, possible introduction

Selected axiophytes: Chrysosplenium alternifolium, 510526

Other axiophytes: Achillea ptarmica, Alchemilla filicaulis subsp. vestita, Cardamine amara, Carex disticha, Carex flacca, Crepis paludosa, Dactylorhiza purpurella, Festuca pratensis, Geum rivale, Iris pseudacorus, Isolepis setacea, Rhinanthus minor, Trifolium medium, Triglochin palustre

2. Addinston Hill, wet meadow north of, 5155, Habitat moderately good V

Wet meadow around 515552. Apparently recently fenced off from the hill and in need of seasonal grazing

Other axiophytes: Achillea ptarmica, Alchemilla filicaulis subsp. vestita, Briza media, Carex disticha, Carex flacca, Crepis paludosa, Galium uliginosum, Geum rivale, Lychnis flos-cuculi, Valeriana dioica

3. Kelphope Burn, 5157, 5158, 5159, Habitat moderately good in part ♥

Acid burnsides with a few flushes where *Sedum villosum* was found in the past, but not in 2009. The dense juniper colony at Dodcleugh is away from the main burn and is composed of unusually small bushes

S	Rare or scarce species	Popul ⁿ	GR-NT	10m	Date	Rec ^{der}	Comment
	Euphrasia micrantha	Small	511591	37	2009	MEB	Above crag
	Listera cordata	Small	5159		1985	MEB	Hill top
	Sedum villosum	Modest	512587		1985	MEB	Spring as marked on map, not refound 2009
		Modest	513584		1988	MEB, PFB	Bryophyte-rich flush, not refound 2009

Selected axiophytes: *Geranium sylvaticum*, 5159, *Juniperus communis*, 5157, Dodcleugh, 302 bushes, 512587, one bush, *Pinguicula vulgaris*, 5159, *Vaccinium vitis-idaea*, 5159

Other axiophytes: Aira caryophyllea, Ajuga reptans, Alchemilla filicaulis subsp. vestita, Briza media, Carex disticha, Carex flacca, Carex pulicaris, Carex viridula subsp. brachyrrhyncha, Crepis paludosa, Erica tetralix, Galium uliginosum, Geum rivale, Isolepis setacea, Linum catharticum, Luzula pilosa, Lychnis floscuculi, Lysimachia nemorum, Oreopteris limbosperma, Potentilla palustris, Stellaria holostea, Thymus polytrichus, Trifolium medium, Triglochin palustre

4. Crib Law, south section, 5259, Habitat moderately good in part ♥

A somewhat stony hilltop with a large population of Vaccinium vitis-idaea

S	Rare or scarce species	Popul ⁿ	GR-NT	10m	Date	Rec ^{der}	Comment
	Listera cordata		5259		1985	MEB	Sphagnum under Calluna

Selected axiophytes: Vaccinium vitis-idaea, 5259

Other axiophytes: Carex pulicaris, Galium uliginosum, Luzula pilosa, Thymus polytrichus

Former rare or scarce species: Sedum villosum, 5259, 1964, DGL, near Crib Law

5. Soonhope Burn, lower section, 5255, 5354, 5355, Habitat moderately good in part ♥

Acid burnsides with fragmentary woodland habitat

S	Rare or scarce species	Popul ⁿ	GR-NT	10m	Date	Rec ^{der}	Comment
	Euphrasia micrantha	Modest	530546	59	2009	MEB,	Crag
						DGL	
		Large	530548		2009	MEB,	Steep slope
						DGL	
		Large	530552		2009	MEB,	Steep slope
		_				DGL	
	Sedum villosum	Small	531555	06	2009	MEB,	Flush overgrown with Juncus
						DGL	

Selected axiophytes: *Festuca filiformis*, 5255, *Gymnocarpium dryopteris*, 530546, *Helianthemum nummularium*, 5354, *Juniperus communis*, 534559, one bush, *Vaccinium vitis-idaea*, 537559, Longcroft Hill

Other axiophytes: Aira caryophyllea, Briza media, Carex caryophyllea, Carex flacca, Carex pulicaris, Conopodium majus, Galium uliginosum, Geum rivale, Linum catharticum, Luzula pilosa, Lysimachia nemorum, Oreopteris limbosperma, Ranunculus aquatilis, Stellaria holostea, Thymus polytrichus, Trifolium medium, Triglochin palustre, Veronica scutellata

Former rare or scarce species: Melampyrum pratense, 5255, 1983, MEB

6. Soonhope Burn, upper section, 5356, 5357, 5358, 5359, Habitat good in part ♥♥

Upland burnsides, cleughs and flushes. Two good colonies of Sedum villosum

S	Rare or scarce species	Popul ⁿ	GR-NT	10m	Date	Rec ^{der}	Comment
	Euphrasia micrantha	Modest	533561	07	2009	MEB,	Bank below birch wood
						DGL	
	Listera cordata	35 stems	538584	Three	2009	MEB,	Longformacus Burn
						LWG	
	Rosa pimpinellifolia	One	537573	31	2009	MEB,	The Howe, below, on rocks
						LWG	
	Sedum villosum	6x2m	531577	86, 87	2009	MEB,	Flush on steep slope, main colony
						LWG	has outliers
			536592		1985	MEB	Bryophyte-rich flush, not refound
							2009
		2x2m	539585	22	2009	MEB,	Longformacus Burn, bryophyte-rich
						LWG	flush

Selected axiophytes: *Festuca filiformis*, 549566, *Geranium sylvaticum*, 5356, 5358, *Helianthemum nummularium*, 5356, *Pinguicula vulgaris*, 536588, *Salix pentandra*, 536575, The Howe, introduced, *Vaccinium vitis-idaea*, 534569

Other axiophytes: Ajuga reptans, Alchemilla filicaulis subsp. vestita, Briza media, Cardamine amara, Carex caryophyllea, Carex disticha, Carex flacca, Carex pulicaris, Carex viridula subsp. brachyrrhyncha, Crepis paludosa, Dactylorhiza maculata, Erica tetralix, Festuca pratensis, Galium uliginosum, Geum rivale, Linum catharticum, Luzula pilosa, Lychnis flos-cuculi, Lysimachia nemorum, Oreopteris limbosperma, Potentilla palustris, Stellaria holostea, Thymus polytrichus, Trifolium medium, Triglochin palustre, Veronica scutellata

Intrusive neophytes: *Hyacinthoides x massartiana* (Glenburnie)

7. Whalplaw Burn, lower section, 5353, 5354, 5355, 5454, 5455, Habitat fine in part ♥♥♥

Burnsides, cleughs and screes with good juniper and fern communities, less acid than higher up the burn. The flushes may have deteriorated, *Sedum villosum* was not refound in 2009

S	Rare or scarce species	Popul ⁿ	GR-NT	10m	Date	Rec ^{der}	Comment
	Euphrasia micrantha		5354		1983	MEB	Not refound 2009
	Sedum villosum		535545		1992	MEB	Not refound 2009
			541551		1992	MEB	Not refound 2009

Selected axiophytes: *Festuca filiformis*, 5354, *Geranium sylvaticum*, 5454, Foxes Cleugh, *Gymnocarpium dryopteris*, 539546, *Helianthemum nummularium*, 536546, *Juniperus communis*, 5353, 5354, 5455, 179 bushes, *Pinguicula vulgaris*, 5354, *Ranunculus trichophyllus*, 5354, *Vaccinium vitis-idaea*, 5354, *Viola lutea*, 530537, 530538

Other axiophytes: Achillea ptarmica, Aira caryophyllea, Ajuga reptans, Alchemilla filicaulis subsp. vestita, Anemone nemorosa, Briza media, Callitriche hamulata, Carex caryophyllea, Carex disticha, Carex flacca, Carex hostiana, Carex pulicaris, Carex viridula subsp. brachyrrhyncha, Conopodium majus, Crepis paludosa, Dactylorhiza maculata, Dryopteris carthusiana, Festuca pratensis, Galium uliginosum, Geum rivale, Helictotrichon pratense, Helictotrichon pubescens, Isolepis setacea, Koeleria macrantha, Linum catharticum, Luzula pilosa, Lychnis flos-cuculi, Lysimachia nemorum, Oreopteris limbosperma, Ranunculus aquatilis, Stellaria holostea, Thymus polytrichus, Trifolium medium, Triglochin palustre, Valeriana dioica, Veronica scutellata

Former rare or scarce species: Lycopodium clavatum, one, 542548, 1983, Dr A J Silverside, Foxes Cleugh

8. Whalplaw Burn, upper section, 5456, 5457, 5556, 5557, 5558, Habitat good in part ♥♥

Burnsides and flush communities. One extensive flush system with a fine community in a small part of it and a species-rich area round a waterfall

S	Rare or scarce species	Popul ⁿ	GR-NT	10m	Date	Rec ^{der}	Comment
	Carex dioica	Modest	549568	52	2009	MEB	Very fine base-rich flush with two
							open stony runnels
	Drosera rotundifolia	Modest	549568	41, 52	2009	MEB	Above runnel in very fine base-rich
							flush
	Eleocharis	Modest	549568	52, 53	2009	MEB	Very fine base-rich flush with two
	quinqueflora						open stony runnels
	Eriophorum latifolium	Small	549568	53	2009	MEB	Very fine base-rich flush with two
							open stony runnels
	Euphrasia scottica	Small	548563	77	2009	MEB	Foot of rivulet
		Large	549564	01	2009	MEB	Flush
		Large	549568	52, 53	2009	MEB	Very fine base-rich flush with two
							open stony runnels
	Lycopodium clavatum	One	548575	05	2009	MEB	Passing place at trackside
	Rosa pimpinellifolia	1x1m	548570	26	2009	MEB	Ledge above waterfall
	Sagina nodosa	Two	548570	34	2009	MEB	Below waterfall
		Two	548570	36	2009	MEB	Grassy flush
	Sedum villosum		547566		1992	MEB	Not refound 2009
			547567		1992	MEB	Not refound 2009

Selected axiophytes: *Carex curta*, 548568, *Carex paniculata*, 548568, *Geranium sylvaticum*, 548570, *Juniperus communis*, 548570, two bushes, *Pinguicula vulgaris*, 548569, 549568, 548570, *[Salix pentandra]*, 544560, introduced, *Vaccinium vitis-idaea*, 549562

Other axiophytes: Achillea ptarmica, Ajuga reptans, Alchemilla filicaulis subsp. vestita, Briza media, Carex disticha, Carex flacca, Carex hostiana, Carex pulicaris, Carex viridula subsp. brachyrrhyncha, Crepis paludosa, Dryopteris carthusiana, Galium uliginosum, Geum rivale, Helictotrichon pubescens, Linum catharticum, Luzula pilosa, Lychnis flos-cuculi, Lysimachia nemorum, Oreopteris limbosperma, Potentilla palustris, Thymus polytrichus, Trifolium medium, Triglochin palustre, Valeriana dioica, Valeriana officinalis, Veronica scutellata

Intrusive neophytes: *Hyacinthoides x massartiana*

9. Earnscleugh Water, 5451, 5452, 5553, 5554, 5654, 5655, Habitat moderately good ♥

Acid burnsides with scattered juniper and a number of pockets of interest

S	Rare or scarce species	Popul ⁿ	GR-NT	10m	Date	Rec ^{der}	Comment
	Euphrasia scottica	Modest	556540		2001	MEB,	
						LWG	
	Lycopodium clavatum	One	549523		2000	MEB	
		One	556540		2001	MEB,	Heathery bank
						LWG	
	Potamogeton alpinus	Modest	545518		2001	MEB,	Pond, probably introduced
						LWG	
	Rosa pimpinellifolia	Small	556539		2001	MEB,	
						LWG	

Selected axiophytes: Geranium sylvaticum, 5553, Helianthemum nummularium, 5553, Juniperus communis, 5452, 5553, 5554, 65 bushes, Parnassia palustris, 556540, 569553, Solidago virgaurea, 552530, Vaccinium vitis-idaea, 547514, 565546

Other axiophytes: Alchemilla filicaulis subsp. vestita, Anemone nemorosa, Briza media, Callitriche hamulata, Carex flacca, Carex pulicaris, Crepis paludosa, Erica tetralix, Galium uliginosum, Geum rivale, Leontodon hispidus, Linum catharticum, Luzula pilosa, Lychnis flos-cuculi, Lysimachia nemorum, Stellaria holostea, Thymus polytrichus, Trifolium medium, Triglochin palustre

Former rare or scarce species: *Genista anglica*, one, 558548, 1990, M Osborne, Hogs Law, heather burnt perhaps 5-8 years before

10. Seenes Law, 5559, 5659, Habitat fragmentary

Upland summits with track and power line below

S	Rare or scarce species	Popul ⁿ	GR-NT	10m	Date	Rec ^{der}	Comment
	Diphasiastrum alpinum	One	568590	27	2009	MEB	Trackside
	Lycopodium clavatum	Two	551580	33, 89	2009	MEB	Trackside
		One	553582	07	2009	MEB	Trackside
		One	554584	24	2009	MEB	Trackside
		Two	555586	76	2009	MEB	Trackside
		One	556588	92	2009	MEB	Trackside
		Five	557588	28	2009	MEB	Trackside
		One	559590	32	2009	MEB	Trackside
		One	561590	53	2009	MEB	Trackside
		One	564590	95	2009	MEB	Trackside
		Four	565590		2009	MEB	Passing place at trackside
		Three	566590		2009	MEB	Trackside
		One	568590	38	2009	MEB	Passing place at trackside
	Drosera rotundifolia		5559		1964	AGL	Seenes Law, near

Selected axiophytes: [Vaccinium vitis-idaea], 558590, an anomalous deciduous seedling at trackside, casual, possibly this

11. Wheel Burn, Blythe Water, 5650, 5651, 5750, 5751, Habitat fine *******

The upper section of a fine site along the Blythe Water. The Wheel Burn has rich flush communities and The Scawart is a slightly base-rich stony bank with juniper. Further upstream the section **5752**, **5852** is almost unvisited, but is thought to be species-poor

S	Rare or scarce species	Popul ⁿ	GR-NT	10m	Date	Rec ^{der}	Comment
	Anagallis tenella	As below	565512	91	2009	MEB	Wheel Burn, flush
		5x5m	566511	09	2010	MEB,	Wheel Burn, flush and burnside
						BNC	
		As above	566512	00, 01	2009	MEB	Wheel Burn, flush
		Modest	566513	52	2010	MEB, BNC	Wheel Burn, flush
	Carex dioica	Small	566511	09, 18	2010	MEB, BNC	Wheel Burn
	Eleocharis quinqueflora	Small	566511	09, 19	2010	MEB, BNC	Wheel Burn
	Euphrasia micrantha	Small	564515	68	2010	MEB, BNC	Wheel Burn, dry bank with Calluna
		Modest	572501	52	2010	MEB, BNC	The Scawart, top of bank with <i>Erica cinerea</i>
	Euphrasia scottica	Small	565512	91	2009	MEB	Wheel Burn
		Small	566512	01	2009	MEB	Wheel Burn
		Small	566513	52	2010	MEB, BNC	Wheel Burn, flush
	Genista anglica		571516		2000	DGL	Wheel Burn
	Rosa pimpinellifolia	Modest	567506	71	2009	MEB	Blythe Water
		Modest	574516	99	2009	MEB	Blythe Water
		Modest	575517	00	2009	MEB	Blythe Water
	Sagina nodosa	Modest	566511	09, 18	2009	MEB	Wheel Burn
		Small	566513		1991	MEB	Wheel Burn, not refound 2009

Selected axiophytes: *Callitriche hermaphroditica*, 564516, 574517, *Geranium sylvaticum*, 5650, *Helianthemum nummularium*, 5650, 5750, *Juniperus communis*, 568506, three bushes, 571500, 573500, three bushes, *Menyanthes trifoliata*, 564517, 566511, *Parnassia palustris*, 564516, 566511, 566513, *Pedicularis palustris*, 564516, *Pinguicula vulgaris*, 564516, *Populus tremula*, 567506, *Solidago virgaurea*, 567506, 574516

Other axiophytes: Achillea ptarmica, Adoxa moschatellina, Ajuga reptans, Alchemilla filicaulis subsp. vestita, Anemone nemorosa, Briza media, Carex disticha, Carex flacca, Carex hostiana, Carex pulicaris, Carex viridula subsp. brachyrrhyncha, Conopodium majus, Crepis paludosa, Erica tetralix, Festuca pratensis, Galium uliginosum, Geum rivale, Isolepis setacea, Linum catharticum, Luzula pilosa, Lychnis flos-cuculi, Lysimachia nemorum, Oreopteris limbosperma, Potentilla palustris, Stellaria holostea, Thymus polytrichus, Trifolium medium, Triglochin palustre, Valeriana dioica, Veronica scutellata

Former rare or scarce species: Antennaria dioica, 5750, 1951, Mrs E K Swinton, Blythe, near

12. Dye Water, upper section, 5758, 5759, 5858, 5859, 5958, 5959, Habitat fragmentary

Cleughs and former blanket bog, with track and power line crossing. The habitats appear to have degraded. *Rubus chamaemorus* could not be refound in the tiny fragments of blanket bog remaining, *Genista anglica* was not seen on the open moor and *Sedum villosum* appears almost lost from the flushes

S	Rare or scarce species	Popul ⁿ	GR-NT	10m	Date	Rec ^{der}	Comment
	Lycopodium clavatum	Three	570590	48, 69	2009	MEB	Trackside
		One	573590	48	2009	MEB	Passing place at trackside
		Three	574590	69	2009	MEB	Passing place at trackside
		Two	575590	29, 99	2009	MEB	Trackside
		Two	576590	29	2009	MEB	Passing place at trackside
		Three	576591	80	2009	MEB	Trackside
		Three	577590	58, 59	2009	MEB	Trackside
		Four	577591	29, 30	2009	MEB	Trackside
		One	579591	31	2009	MEB	Trackside
	Sedum villosum	Three	584589	46, 56	2009	MEB	Dye Head, Caltha flush cut over,
							Juncus invading

Selected axiophytes: Carex curta, 582590, Vaccinium vitis-idaea, 598593, Meikle Law

Other axiophytes: Alchemilla filicaulis subsp. vestita, Carex disticha, Carex pulicaris, Conopodium majus, Dactylorhiza maculata, Erica tetralix, Luzula pilosa, Lychnis flos-cuculi, Oreopteris limbosperma, Potentilla palustris, Thymus polytrichus, Triglochin palustre, Veronica scutellata

Former rare or scarce species: *Genista anglica*, 5958, 1970, AGL, left side of Dye Valley, above Byrecleugh but below Shiel, *Lycopodium clavatum*, 5958, 1964, DGL, Little Law, Dye below, *Rubus chamaemorus*, 5758, 1956, Miss H M Brown, Hunt Law, 5758, 1886, Dr C Stuart, Byrecleugh, near, 587589, 1979, MEB, Little Reds Cleugh, *Sedum villosum*, 585589, 586590, 1979, MEB, Little Law, near, edge of burn

13. Cromwells, Brunta Burn, 5950, 5951, Habitat excellent VVV

Base-rich knowes and burnside woodland-edge with a notable population of Crepis mollis

S	Rare or scarce species	Popul ⁿ	GR-NT	10m	Date	Rec ^{der}	Comment
	Carex laevigata	Large	595510		2009	MEB	Brunta Burn
	Carex pallescens	Modest	596505	01, 02	2009	MEB	Cromwells, flush
	Crepis mollis	Three	595504	97, 98	2008	MEB	Cromwells, rocky knowe
		12	595505	81,	2008	MEB	Cromwells, rocky knowe
				92, 93			
		12	596505	03,	2008	MEB	Cromwells, rocky knowe
				04, 14			
	Gymnadenia conopsea		595503		2000	DGL	Cromwells, rocky knowe
	subsp. borealis						
		Three	595504		1999	DGL	Cromwells, rocky knowe
		Few	597503		2006	JTM	Mercer, Cromwells, rocky knowe
	Melica uniflora	Large	596505	20, 55	2009	MEB	Cromwells
	Rosa pimpinellifolia	Modest	597521	99	2009	MEB	Cromwells, rocks

Selected axiophytes: *Elymus caninus*, 596505, *Equisetum sylvaticum*, 593511, *Geranium sylvaticum*, 5950, *Helianthemum nummularium*, 5950, *Prunus padus*, 5950, *Prunus padus*, 597521, *Saxifraga granulata*, 5950, *Solidago virgaurea*, 5951, 597521, *Vaccinium vitis-idaea*, 599521

Other axiophytes: Ajuga reptans, Alchemilla filicaulis subsp. vestita, Anemone nemorosa, Brachypodium sylvaticum, Bromopsis ramosa, Cardamine amara, Carex caryophyllea, Carex disticha, Carex flacca, Conopodium majus, Crepis paludosa, Dactylorhiza fuchsii, Dactylorhiza maculata, Galium odoratum, Galium uliginosum, Geum rivale, Hyacinthoides non-scripta, Leontodon hispidus, Luzula pilosa, Lychnis flos-cuculi, Lysimachia nemorum, Mercurialis perennis, Oreopteris limbosperma, Polystichum aculeatum, Potentilla palustris, Quercus petraea, Sanicula europaea, Stellaria holostea, Thymus polytrichus, Trifolium medium, Triglochin palustre, Valeriana dioica, Valeriana officinalis

Former rare or scarce species: Carex muricata subsp. lamprocarpa, 5950, 1995, MEB, Bruntaburn, track near

S	Rare or scarce species	Popul ⁿ	GR-NT	10m	Date	Rec ^{der}	Comment
	Fumaria officinalis		516527	12	2009	MEB	Addinston, near, gateway
	subsp. wirtgenii						
	Fumaria purpurea		524533		2000	LWG	Addinston, setaside
	Persicaria lapathifolia		513530	43	2009	LWG	Addinston
	Sherardia arvensis		513530	43	2009	LWG	Addinston
			515526		2002	LWG	Addinston

14. Sundry arable habitats NT55, Habitat fragmentary

Selected axiophytes: *Galeopsis speciosa*, 502522, Burnfoot, near, 507530, Netherhowden, 5151, Wiselawmill, near, 515526, Addinston, *Lamium amplexicaule*, 524533, Addinston, 535573, The Howe, hill above, *Lamium confertum*, 516524, Addinston, near, 514530, Addinston, 523532, Addinston, 537508, Burncastle, 535573, The Howe, hill above, *Lamium hybridum*, 515518, Carfraemill, near, 535573, The Howe, hill above

Former rare or scarce species: [*Centaurea cyanus*], 520523, 1992, MEB, Cleekhimin Burn, probably a garden escape

15. Sundry 55, Habitat fragmentary

S	Rare or scarce species	Popul ⁿ	GR-NT	10m	Date	Rec ^{der}	Comment
	Montia fontana subsp.	Small	546506	76	2009	MEB	Edgarhope Wood, forestry track
	chondrosperma						
	Spergularia rubra		545506	48, 78	2009	MEB	Edgarhope Wood, forestry track
	Vicia sativa subsp.		524502		2009	MEB	Lauderhaugh
	segetalis						-

Selected axiophytes: *Chenopodium bonus-henricus*, 5151, Wiselawmill, near, 517563, Hazeldean Wood, 521524, Cleekhimin Burn, 527532, Addinston, near, 529537, Whalplaw Burn, 544504, Earnscleugh Water, naturalised introduction, *Prunus padus*, 505543, Hillhouse, near, 517563, Hazeldean Wood, 546500, Edgarhope Wood, [*Salix pentandra*], 514553, Addinston Hill, near, introduced, 529538, Whalplaw cottages, introduced, *Silene vulgaris*, 505551, Hillhouse

Former rare or scarce species: *Centaurea cyanus*, 520523, 1992, MEB, Cleekhimin Burn, probably a garden escape, *Cirsium heterophyllum*, 5053, 1902, A Kelly & W Shaw, Oxton, near, [*Honckenya peploides*], 5252, 1873, A Kelly, Longcroft Water, a strange casual, [*Hyoscyanus niger*], 5252, 1902, A Kelly & W Shaw, Longcroft Water, introduction, *Trifolium arvense*, 5252, 1902, A Kelly & W Shaw, Longcroft Water

NT56 Meikle Says Law

(resurveyed 2010)

Hectad Description

Overview

Only 7% of the upland hectad NT56 is in Berwickshire. It lies between 330m by the Lammerlaw Burn and 532m by Meikle Says Law, 3m short of its summit in East Lothian. The land is open grouse moor in the heart of the Lammermuirs on acid Silurian rocks. In the west the Lammerlaw Burn runs between Crib Law and Lammer Law to the Kelphope Burn which in turn feeds into the Leader Water. In the east a series of burns below Meikle Says Law and Little Says Law form the headquarters of the Dye Water.

There is as yet no forestry nor are there wind farms, though a line of pylons crosses the southeast corner of the hectad serviced by a well-built track.

Tollishill gives access to the western tops and the Lammerlaw Burn via the upland tracks servicing the pylons and the grouse moors. The burns to the east can be reached by tracks from Byrecleugh on the Dye Water or from Faseny Bridge on the Faseny Water. An alternative route to Meikle Says Law is from Faseny Cottage.

Habitats

The **heather moorland** is almost exclusively managed by muirburn optimised to the grouseshooting interests. This is not a happy outcome from a botanical viewpoint as it leaves very uniform species-poor communities. While the moors can never have been at all species-rich it is the peatland communities that have suffered most. Nevertheless this hectad contains almost all the deep **blanket bog** remaining in Berwickshire. There are only modest pockets with active *Sphagnum* and these lie mainly on wet slopes. Here survive four colonies of *Rubus chamaemorus* over a total area of about ten hectares, at the relatively low altitude for this montane species of 460m to 500m.

The Lammerlaw Burn has rewards for the botanist in a series of **flushes** and with **woodland axiophytes** surprisingly well represented. The flushes near the burn are only modestly species-rich but two small side burns have excellent acid flushes with *Sedum villosum*. There also is an upland form of *Veronica serpyllifolia* with deeper blue flowers than normal on few-flowered racemes. It does not, however, correspond to *subsp. humifusa*. A third rivulet leads quite high up Crib Law to base-rich flushes with *Sagina nodosa, Equisetum sylvaticum, Parnassia palustris* and what appears to be the hybrid between *Euphrasia micrantha* and *E. scottica*. Here an upland form of *Cardamine pratensis* occurs with unusually large leaflets that feel thick and leathery to the touch. Normal, smaller, forms of this species occur alongside. There is a modestly extensive colony of *Vaccinium vitis-idaea* nearby.

The burnsides below Meikle Says Law are extraordinarily species-poor, though one steep bank has *Listera cordata* in *Sphagnum*. However near Wester Black Burn there is one fine feature: a strong spring feeds a series of **acid flushes** with *Sedum villosum* and *Carex curta* with some slightly less-acid flushes adjoining.

GR - NT	Ref	Site	Habitats
5160, 5260	1	Lammerlaw Burn, Crib Law, north	Burnsides, flushes, moorland
		section	
5560, 5660	2	Rotten Cleugh	Blanket bog
5761, 5861, 5961	3	Meikle Says Law, Little Says Law	Blanket bog
5860	4	Wester Black Burn	Burnsides, flushes, moorland
56	5	Sundry	Sundry habitats

Index of Sites NT56 Meikle Says Law

Site Register NT56 Meikle Says Law

1. Lammerlaw Burn, Crib Law, north section, 5160, 5260, Habitat good in part ♥♥

Burnsides, flushes, moorland

S	Rare or scarce species	Popul ⁿ	GR-NT	10m	Date	Rec ^{der}	Comment
	Lycopodium clavatum	One	512603		1999	MEB,	
						LWG	
		One	515605		1999	MEB,	
						LWG	
			521605	54	2002	MEB,	With Empetrum
						LWG	
	Sagina nodosa	Modest	514605	97	2010	MEB	Compact colony with bryophytes in
							rivulet
	Sedum villosum	Modest	512605	64	2010	MEB	Steep wet slope
		Large	516606	89,	2010	MEB	Steep eroding stony flush
				98, 99			
		Modest	517606	47, 85	2010	MEB	

Selected axiophytes: *Equisetum sylvaticum*, 518606, *Geranium sylvaticum*, 512605, 513605, *Parnassia palustris*, 515605, *Vaccinium vitis-idaea*, 515605, 515606, 523601, 524601

Other axiophytes: Ajuga reptans, Alchemilla filicaulis subsp. vestita, Briza media, Carex caryophyllea, Carex disticha, Carex flacca, Carex pulicaris, Carex viridula subsp. brachyrrhyncha, Conopodium majus, Dactylorhiza fuchsii, Erica tetralix, Galium uliginosum, Geum rivale, Linum catharticum, Luzula pilosa, Lychnis flos-cuculi, Lysimachia nemorum, Oreopteris limbosperma, Potentilla palustris, Stellaria holostea, Thymus polytrichus, Triglochin palustre

2. Rotten Cleugh, 5560, 5660, Habitat fragmentary

Blanket bog, much degraded

S	Rare or scarce species	Popul ⁿ	GR-NT	10m	Date	Rec ^{der}	Comment
	Drosera rotundifolia	Small	558604	07	2002	MEB,	In good active blanket bog
						LWG	
	Rubus chamaemorus		559605		2002	MEB,	
						LWG	
			560605		2002	MEB,	
						LWG	
			561605		2002	MEB,	
						LWG	
			562604		2002	MEB,	
						LWG	
			563604		2002	MEB,	
						LWG	
			564604		2002	MEB,	
						LWG	
			564605		2002	MEB,	
						LWG	

3. Meikle Says Law, Little Says Law, 5761, 5861, 5961, Habitat fragmentary Blanket bog, much degraded

S	Rare or scarce species	Popul ⁿ	GR-NT	10m	Date	Rec ^{der}	Comment
	Rubus chamaemorus		575611		2002	MEB	
			575612		2002	MEB	
			576611		2002	MEB	
			576612		2002	MEB	
			583614		2002	MEB	
			584614		2002	MEB	
			585613		2002	MEB	
			585614		2002	MEB	
			586613		2002	MEB	
		20x20m	594613	14	2002	MEB	Degraded blanket bog
			595612		2002	MEB	

Selected axiophytes: Narthecium ossifragum, 583615, Vaccinium vitis-idaea, 579610

4. Wester Black Burn, 5860, Habitat good in part ♥♥

Burnsides and degraded moorland with one fine acid flush

S	Rare or scarce species	Popul ⁿ	GR-NT	10m	Date	Rec ^{der}	Comment
	Listera cordata	20	582607	99	2010	MEB	Steep Sphagnum bank
		Three	583607	08, 09	2010	MEB	Steep Sphagnum bank
	Sedum villosum	25	583604	58, 59	2010	MEB	Extensive acid flush

Selected axiophytes: Carex curta, 583604, Festuca filiformis, 5860, Vaccinium vitis-idaea, 583607

Other axiophytes: Callitriche hamulata, Carex flacca, Carex pulicaris, Carex viridula subsp. brachyrrhyncha, Crepis paludosa, Erica tetralix, Galium uliginosum, Luzula pilosa, Lychnis flos-cuculi, Potentilla palustris, Ranunculus aquatilis, Triglochin palustre

5. Sundry NT56, Habitat fragmentary

S	Rare or scarce species	Popul ⁿ	GR-NT	10m	Date	Rec ^{der}	Comment
	Diphasiastrum alpinum	One	597602	90	2010	MEB	Black Burn, near, trackside
		One	598602	12	2010	MEB	Black Burn, near, trackside
	Euphrasia scottica		525606		1999	MEB	Rushy Grain, character of <i>E. scottica</i> but in grass/ <i>Calluna</i> edge so possible hybrid
	Listera cordata		524602		1999	MEB	Rushy Grain, steep bank among <i>Calluna</i> and <i>Sphagnum</i> (MEB 99).
	Lycopodium clavatum	One	598602	11	2010	MEB	Black Burn, near, trackside

Selected axiophytes: Carex curta, 592602, 595602, Black Burn

NT63 Mertoun (Systematic sample survey 1995, further samples to 2010)

Hectad Description

Overview

47% of the hectad NT63 is in Berwickshire. It lies between 49m by the Tweed below Dalcove and 266m at Brotherstone Hill.

The geology is largely Old Red Sandstone but the basaltic lavas of the Kelso traps and related intrusive rocks form most of the prominent features and are responsible for much of the botanical interest. These features are Redpath Hill, Butchercote Craigs, Brotherstone Hill, the craigs along the north side of the Eden Water near Nenthorn and Hareheugh Craigs. The botanical interest relates largely to grassland on thin soils.

The River Tweed turns south above Mertoun Bridge and near there, at the turn, steep eroding banks provide a habitat of interest. Below this is the Tweed meanders around Mertoun House with no specialist habitats on the Berwickshire bank. The substrate is Old Red Sandstone and the lack of suitable holdfasts may be the reason for the absence of most of the specialist aquatic species of the Tweed. Hollows in the rolling landform leave a varied series of wetlands at Bemersyde Moss, Whitrig Bog, Redpath Moss, Brotherstone Moss, Mincie Moss and Lurgie Loch.

There is productive farmland on the Old Red Sandstone. Small settlements are found at Clintmains and Nenthorn with the great houses of Mellerstain and Mertoun nearby with their policies. The principal roads are a short section of the A6089 near Nenthorn and the B6404 east from Mertoun Bridge. Other development is limited to a short section of former railway at Purvishaugh and the roadstone quarries at Craighouse and Blinkbonny.

Habitats

The **grassland** of the basalt is the main feature of the hectad and is notable for its annual species, but it is much fragmented. At Butchercote Craigs the populations of the scarcer annuals on the knowes are small but *Cerastium semidecandrum*, *Filago minima*, *Montia fontana subsp. chondrosperma*, *Myosotis ramosissima*, *Scleranthus annuus*, *Stellaria pallida* and *Trifolium striatum* are all present and fully representative of this specialised flora. Perennial species include *Helianthemum nummularium* and *Koeleria macrantha* with *Dianthus deltoides*. The *Dianthus* is a perennial whose populations are often a mixture of long-lived plants in secure rock crevices and of more or less annual plants on sandy areas. *Viola lutea* is found on the more acid ground. *Saxifraga granulata* is technically a perennial but it reproduces mainly by bulbils which sometimes allow it to function as a pseudo-annual. There are also base-rich flushes with *Dactylorhiza incarnata* and *Carex viridula subsp. brachyrrhyncha*. Brotherstone Hill to the north is more acid and has only a few of the annuals. However it has vestiges of former moorland with *Genista anglica* and a tiny peat bog with *Carex limosa* and *Vaccinium oxycoccus*. A small rock outcrop by the Covehouse Burn is being quarried but *Viola tricolor* is present in an arable field nearby.

A further series of sites is found to the north of the Eden Water between Mellowlees Bridge and Nenthorn. The knowes at Muckle Thairn and Little Thairn occupy an attractive site overlooking the Eden. The annuals differ from those at Butchercote and include *Erodium cicutarium, Sherardia arvensis, Trifolium arvense* and *Vulpia bromoides*. There is *Carex muricata subsp. lamprocarpa* alongside the *Dianthus*. The populations of *Lactuca virosa* and *Malva moschata* may well be native, though their status is sometimes debated, while *Valerianella carinata* seems likely to be a

neophyte. Some wetland interest is to be found by the Eden where Senecio aquaticus grows along with S. x ostenfeldii. Girrick and Blinkbonny are home to an extensive series of knowes where the former extent of the grassland communities on the basalt is at its most apparent. At Girrick, west of the lane to Nenthorn, there are small ungrazed knowes with a little Dianthus and Scleranthus. To the east of this lane, but south of the lane to Mellowlees Bridge, the best-preserved habitat in the series lies in the field next to Girrick and along the southeast side of the triangular field to its east. Here quite large populations of Dianthus survive, again with Scleranthus. Small colonies of Sherardia, Trifolium arvense and T. striatum are also present with Helianthemum and Saxifraga granulata rather local. Here there are also wetland habitats, not in the best of condition, but the flushes still hold *Eleocharis quinqueflora*, *Triglochin palustre* and *Valeriana dioica*. North of the lane to Mellowlees Bridge the grassland is mainly reseeded and fertilised, but even so there is considerable interest on the small knowes with *Scleranthus* remarkably widespread along with Geranium pusillum. Malva moschata appears again here. At the A6089 there is a surprising colony of *Dianthus* on a low basalt wall and the fields towards Blinkbonny Quarry have further small colonies of Dianthus, Erodium cicutarium and Scleranthus. The lane to Mellowlees Bridge is itself of interest for its colonies of Agrimonia eupatoria, Knautia arvensis and Silene vulgaris.

Lurgie Craigs is only a small feature and, being ungrazed, has lost much of the habitat suitable for annuals. *Montia fontana subsp. chondrosperma* and *Scleranthus* are found on almost bare rock ledges. East, across the Sweethope to Stenmuir road, stands Hareheugh Craigs, much the best grassland site in the hectad. Part lies in the hectad NT64 and it is described under that hectad along with a separate knowe to its east.

The **woodland** interest in the hectad is very modest. The steep river banks northwest of Mertoun Bridge have colonies of *Clinopodium vulgare, Origanum vulgare* and *Lactuca virosa*. The latter is also present on a cliff in the section of the wood further to the west. To the south of Mertoun Bridge there is more woodland with steep banks, but not eroding to the extent of those north of the bridge. Here, and at the riverside below, may be found *Campanula latifolia, Scirpus sylvaticus, Senecio aquaticus* and *Stellaria nemorum*. Rather similar riverside woodland is found below Dalcove where *Adoxa moschatellina* and *Chrysosplenium alternifolium* are additional species.

Moorland has gone from the hectad, with the exception of the remnants at Brotherstone Hill referred to above, but there are a series of plantations and wet fields between Mellerstain and Purvishaugh that contain some natural birchwood with traces of former moorland communities. Racecourse Plantation with its mature pines is one of these. The woods at Mellerstain are attractive but again have limited continuity from former moorland rather than from any former native woodland. *Ceratocaphnos claviculata* is frequent, mainly under pines.

Although the moorland has gone a series of mosses remain with a variety of **wetland** habitats. Bemersyde Moss is a eutrophic swamp with large areas of open water. While these conditions are not conducive to a diverse flora, some species poorly represented in Bewickshire thrive. *Bidens cernua* is the most characteristic while *Cicuta virosa* has only been reported recently and may be new colonisation as would seem to be the case with *Rorippa islandica*. *Ranunculus sceleratus* is frequent. The ponds in the nearby Whitrig Bog also have the *Bidens, Ranunculus sceleratus* and *Rorippa islandica*, though the latter is more plentiful by seasonal pools nearby. These pools are relicts of the substantial former wetland here that was drained to the Maidenhall Burn through a remarkable stone-lined tunnel built in the early years of the nineteenth century. Brotherstone Moss is shared with VC 80, Roxburghshire, and is willow carr with a little *Narthecium ossifragum*. Redpath Moss lies to the west and is described under hectad NT53. Mincie Moss is partly drained but the scrub includes *Salix pentandra* bushes with *S. repens* in more open areas. The ditches have a relatively varied aquatic flora with *Berula erecta, Callitriche hamulata, Ranunculus trichophyllus, Veronica catenata* and the charophyte *Nitella flexilis/opaca agg.*. Lurgie Loch has lost its open

water and the acid bog that developed where it lay has now almost scrubbed over with birch and willow. Nevertheless some fen areas remain at the fringes with the last colony in Berwickshire of *Stellaria palustris*, here associated with *Carex lasiocarpa*. *Salix repens* and *Vaccinium oxycoccus* survive rather precariously in the little remaining open habitat while *Carex curta*, *Corallorhiza trifida*, *Pyrola minor* and *Salix pentandra* are more secure.

Nenthorn House has two ponds fed from the Eden Water. At one of these *Potamogeton alpinus* thrives. This species was formerly known from the Eden itself. The lake at Mellerstain is also fed by the Eden and has the charophyte *Chara globularis/virgata agg.*. The *Nuphar lutea* there is probably introduced but it could have originated from the Eden nearby where *Sparganium emersum* is still present. *Scrophularia umbrosa* is frequent by the Eden. The River Tweed is the main habitat for **aquatic** species but while the Mertoun stretch has *Ranunculus pencillatus* neither *R. fluitans* nor *Potamogeton x olivaceus* have been refound recently, though they could persist. *Lysimachia vulgaris* is now plentiful by the Tweed while *Valeriana pyrenaica* has colonised banks in wooded riverside at Mertoun.

Though the thin soils associated with the basalt favour **arable weeds**, the reality is rather disappointing. The most dramatic find was a large population of *Fumaria purpurea* in set-aside near Lurgie Craigs in 1999. One plant of *Anthriscus caucalis* turned up unexpectedly northwest of Millfield in 2002. *Anagallis arvensis* is rare while *Galeopsis speciosa, Lamium amplexicaule* and *L. confertum* are occasional. *Hypericum humifusum* is occasionally found in set-aside as is *Erysimum cheiranthoides* as a probable introduction in turnips. Game crops can bring in some unexpected species such as *Sinapis alba* but it is unclear whether the large colony of *Carduus nutans* found in 2009 below Fans Hill in this habitat is an introduction or not. Its identity is also unresolved as it may all be the hybrid with *C. crispus*.

No **ruderal** habitats of great interest are known. *Reseda luteola* seems to be about the extent of the botanical interest in Craighouse Quarry. The presence of *Carex muricata subsp. lamprocarpa* as a colonist in the car park at Nenthorn Church relates to colonies on knowes nearby.

Index of Sites	NT63	Mertoun
----------------	------	---------

GR - NT	Ref	Site	Habitats
6032	1	Mertoun Bridge, Tweedside west of	Riverside, wooded banks
6030, 6031, 6130,	2	Mertoun House, Tweedside near	Riverside, wooded banks
6131, 6132			
6231, 6331	3	Magalenehall, Tweedside near	Riverside
6431, 6531	4	Dalcove, Tweedside near	Riverside, wooded banks
6033, 6133, 6134	5	Bemersyde Moss	Swamp
6234, 6235	6	Whitrig Bog	Ponds
6234	7	Butchercote Craigs	Grassland on knowes, flushes
6035, 6036, 6135,	8	Brotherstone Hill	Grassland on knowes, bog
6136			
6136	9	Brotherstone Moss (VC 81 part, also VC 80)	Carr woodland
6036	10	Redpath Moss (see NT53)	Carr woodland, wet meadow
6038, 6138		Racecourse Plantation	Pine plantation on former
			moorland
6237	12	Covehouse Burn	Grassland on knowes
6338	13	Mincie Moss	Carr woodland, fen
6438, 6439, 6538,	14	Mellerstain Policies, Eden Water	Wooded policies, lake, burnsides
6539, 6639			
6537, 6637	15	Muckle Thairn, Little Thairn	Grassland on knowes, burnsides
6737	16	Nenthorn House	Ponds, burnsides
6637, 6638, 6639,	17	Girrick, Blinkbonny	Grassland on knowes, flushes
6738			
6739	18	Lurgie Loch	Carr woodland, fen
6739	19	Lurgie Craigs	Grassland on knowes
6837, 6936, 6937	20	Nenthorn Bridge, Stichill Bridge	Grassland on knowes, burnsides
6839	21	Hareheugh Craigs (see NT64)	Grassland on intrusive rocks
6939	22	Hareheugh Craigs, craig near (see NT64)	Grassland on intrusive rocks
63	23		Arable habitats
63	-	Sundry	Sundry habitats
	- 1	J	

Site Register NT63 Mertoun

1. Mertoun Bridge, Tweedside west of, 6032, Habitat moderately good in part ♥ Riverside, wooded banks

S	Rare or scarce species	Popul ⁿ	GR-NT	10m	Date	Rec ^{der}	Comment
	Clinopodium vulgare		605324	36	2005	MEB	
		Small	607323		1995	MEB	
	Hypericum x		605324	07	2005	MEB	
	desetangsii						
		Modest	609323		1995	MEB	
	Lactuca virosa	Two	602324	80	2005	MEB	On cliff
		Modest	605324		1998	MEB	Above and below track
	Malva moschata		605324	07	2005	MEB	Native or introduced

Selected axiophytes: *Helianthemum nummularium*, 6032, *Rosa rubiginosa*, 604324, *Saxifraga granulata*, 605324

Other axiophytes: Allium ursinum, Brachypodium sylvaticum, Hypericum hirsutum, Ononis repens, Origanum vulgare

Former rare or scarce species: *Silaum silaus*, 6032, 1886, J Hardy, Tweedside, Dryburgh and Mertoun, between, *Viola hirta*, 6032, 1886, J Hardy, Tweedside, Dryburgh and Mertoun, between

2. Mertoun House, Tweedside near, 6030, 6031, 6130, 6131, 6132, Habitat fragmentary

Riverside, wooded banks

S	Rare or scarce species	Popul ⁿ	GR-NT	10m	Date	Rec ^{der}	Comment
	[Convolvulus arvensis]		618317		1995	MEB	
	[Geranium lucidum]		615310	29	2002	MEB	Broomhill, introduced but naturalised
	Hypericum x desetangsii		611318	45	2006	MEB	
*	Lathraea squamaria		611321		2000	FE	Evans, Mertoun Bridge, on Populus

Selected axiophytes: Campanula latifolia, 611316, Elymus caninus, 615312, Stellaria nemorum, 608307

Other axiophytes: Achillea ptarmica, Allium ursinum, Brachypodium sylvaticum, Bromopsis ramosa, Cardamine amara, Crepis paludosa, Festuca gigantea, Hypericum hirsutum, Origanum vulgare, Scirpus sylvaticus, Senecio aquaticus, Valeriana officinalis

Intrusive neophytes: Doronicum pardalianches, Heracleum mantegazzianum, Impatiens glandulifera, Rhododendron ponticum

Former rare or scarce species: *Epipactis helleborine*, 6131, 1886, J Hardy, three in woods behind church, [*Malva moschata*], 6131, 1836, Dr F Douglas, probably introduced, *Potamogeton x olivaceus*, 6132, 1967, DGL, Mertoun Bridge, *Valerianella locusta*, 6131, 1871, W B Boyd, Tweed near Mertoun suspension bridge

3. Magalenehall, Tweedside near, 6231, 6331, Habitat fragmentary

Riverside

Selected axiophytes: Campanula latifolia, 620317

Other axiophytes: Galium odoratum, Hyacinthoides non-scripta

Intrusive neophytes: *Doronicum pardalianches, Heracleum mantegazzianum, Hyacinthoides x massartiana* Former rare or scarce species: [*Hyoscyamus niger*], 6331, 1831, Dr R D Thomson, north bank of Tweed opposite Littledean Tower, introduction, *Potamogeton x olivaceus*, 6231, 1971, Dr N T H Holmes

4. Dalcove, Tweedside near, 6431, 6531, Habitat fragmentary

Riverside, wooded banks

S	Rare or scarce species	Popul ⁿ	GR-NT	10m	Date	Rec ^{der}	Comment
	Hypericum x		652318		1995	MEB	
	desetangsii						
	Malva moschata		651319		1995	MEB	Native or introduced

Selected axiophytes: Agrimonia eupatoria, 6531, Campanula latifolia, 6531, Chrysosplenium alternifolium, 656316, Knautia arvensis, 6531, Stellaria nemorum, 651319

Other axiophytes: Adoxa moschatellina, Allium ursinum, Brachypodium sylvaticum, Bromopsis ramosa, Cardamine amara, Hyacinthoides non-scripta, Mercurialis perennis, Ononis repens, Origanum vulgare, Ranunculus bulbosus, Scirpus sylvaticus, Stellaria holostea, Trifolium medium, Valeriana officinalis

Intrusive neophytes: Allium paradoxum, Doronicum pardalianches, Fallopia japonica, Heracleum mantegazzianum, Impatiens glandulifera

5. Bemersyde Moss, 6033, 6133, 6134, Habitat fine ♥♥♥

Swamp

S	Rare or scarce species	Popul ⁿ	GR-NT	10m	Date	Rec ^{der}	Comment
*	Bidens cernua		607337		2002	MEB	
*		50	608337		2002	MEB	
*			608338		2002	MEB	
*			609338		2002	MEB	
*			609339		2002	MEB	
*			610339		2002	MEB	
*		One	611337	39	2002	MEB	
*			611340		2002	MEB	
*			612340		2002	MEB	
*			612341		2002	MEB	
*		Modest	613338	89	2002	MEB	
*			613341		2002	MEB	
*	Carex vesicaria	Modest	610337	43	2002	MEB	
*	Cicuta virosa		6133		2002	DMH	Hawker, in <i>Carex acutiformis</i> swamp immediately in front of the bird hide
*	Galium palustre subsp.	Small	611338	82	2002	MEB	
	elongatum						
*	Ranunculus lingua		612330		1995	LWG	
*	Rorippa islandica	30	608337		2003	LWG	On dried out muddy patch near moss
*	Silaum silaus		609338		2003	LWG	

Selected axiophytes: Carex riparia, 612330, Salix pentandra, 612330, 612348

Other axiophytes: Alisma plantago-aquatica, Dryopteris carthusiana, Veronica scutellata

Former rare or scarce species: *Sanguisorba officinalis*, 612330, 1978, MEB, *Scutellaria galericulata*, 6134, 1974, COB, *Sparganium emersum*, 6134, 1978, MEB

6. Whitrig Bog, 6234, 6235, Habitat moderately good in part ♥ Ponds

S	Rare or scarce species	Popul ⁿ	GR-NT	10m	Date	Rec ^{der}	Comment
	Bidens cernua	10	620350	85	2003	MEB	
		25	621350	03, 04	2003	MEB	
			621350		2003	LWG	
	Rorippa islandica	50	619348	34	2003	MEB	
		30	620348	30	2003	MEB	
		Three	620350	63	2003	MEB	
	Veronica catenata		620348		1995	MEB	

Former rare or scarce species: *Drosera rotundifolia*, 6234, 1834, Prideaux J Selby, *Vaccinium oxycoccos*, 6234, 1834, Prideaux J Selby

7. Butchercote Craigs, 6234, Habitat good in part ♥♥

Grassland on knowes, flushes

S	Rare or scarce species	Popul ⁿ	GR-NT	10m	Date	Rec ^{der}	Comment
	Cerastium	Three	623342		1995	MEB	
	semidecandrum						
			626346		1995	MEB	
			626347		2006	LWG	
	Dactylorhiza incarnata		625345		1995	MEB	
	Dianthus deltoides		6234		1989	PSL	Lusby
	Filago minima		627345		1995	MEB	
	Montia fontana subsp.		626347		2006	LWG	
	chondrosperma						
			627345		1995	MEB	
	Myosotis ramosissima		626347		2006	LWG	
	Scleranthus annuus	Small	626346		1995	MEB	
	Trifolium striatum	Small	626346		1995	MEB	

Selected axiophytes: *Helianthemum nummularium*, 626346, 627345, *Hydrocotyle vulgaris*, 625346, *Saxifraga granulata*, 624344, *Stellaria pallida*, 623342, 626346, *Viola lutea*, 623342

Other axiophytes: Achillea ptarmica, Alchemilla filicaulis subsp. vestita, Briza media, Carex disticha, Carex flacca, Carex hostiana, Carex pulicaris, Carex viridula subsp. brachyrrhyncha, Conopodium majus, Dactylorhiza maculata, Dactylorhiza purpurella, Galium uliginosum, Geum rivale, Iris pseudacorus, Koeleria macrantha, Lychnis flos-cuculi, Potentilla palustris, Ranunculus bulbosus, Thymus polytrichus, Valeriana dioica, Veronica scutellata

8. Brotherstone Hill, 6035, 6036, 6135, 6136, Habitat moderately good in part ♥ Grassland on knowes, bog

S	Rare or scarce species	Popul ⁿ	GR-NT	10m	Date	Rec ^{der}	Comment
	Carex limosa		617358		1989	RWMC	Small peat bog
	Genista anglica		617363		1989	RWMC	
	Montia fontana subsp.		620356		1999	MEB	
	chondrosperma						
	Rosa pimpinellifolia		610361		2007	LWG	
	Scleranthus annuus		6136		1988	PSL	Lusby
	Vaccinium oxycoccos	Small	617358		1989	RWMC	Small peat bog

Selected axiophytes: Helianthemum nummularium, 6136, Viola lutea, 6136

Other axiophytes: Achillea ptarmica, Conopodium majus, Erica tetralix, Galium uliginosum, Koeleria macrantha, Thymus polytrichus, Triglochin palustre

9. Brotherstone Moss (VC 81 part, also VC 80), 6136, Habitat moderately good ♥ Carr woodland

S	Rare or scarce species	Popul ⁿ	GR-NT	10m	Date	Rec ^{der}	Comment
	Galium palustre subsp.		619366		1995	MEB	
	elongatum						

Selected axiophytes: Carex curta, 619366, Menyanthes trifoliata, 619366, Narthecium ossifragum, 619366

Other axiophytes: Lychnis flos-cuculi, Potentilla palustris, Valeriana dioica, Veronica scutellata

Former rare or scarce species: *Corallorhiza trifida*, 6136, 1970, AGL, *Dactylorhiza incarnata*, 6136, 1969, AGL

10. Redpath Moss (see NT53), 6036, Habitat fine ♥♥♥

Carr woodland, wet meadow

11. Racecourse Plantation, 6038, 6138, Habitat fragmentary

Pine plantation on former moorland

12. Covehouse Burn, 6237, Habitat fragmentary

Grassland on knowes

S	Rare or scarce species	Popul ⁿ	GR-NT	10m	Date	Rec ^{der}	Comment
	Geranium pusillum		626378	52	2007	LWG	Knowe being quarried
	Trifolium striatum		626378	52	2007	LWG	Knowe being quarried
	Viola tricolor subsp.		627379		2000	MEB	Set-aside
	tricolor						

13. Mincie Moss, 6338, Habitat moderately good ♥

Carr woodland, fen

S	Rare or scarce species	Popul ⁿ	GR-NT	10m	Date	Rec ^{der}	Comment
	Veronica catenata	Small	631384	84	2002	MEB	Ditch

Charophytes: Nitella flexilis/opaca agg., 632385, 1999, LWG, ditch, det. MEB

Selected axiophytes: Berula erecta, 633377, Ranunculus trichophyllus, 632385, Salix pentandra, 632385, Salix repens, 633385

Other axiophytes: Achillea ptarmica, Anemone nemorosa, Callitriche hamulata, Carex disticha, Carex flacca, Crepis paludosa, Dactylorhiza fuchsii, Dactylorhiza maculata, Galium uliginosum, Geum rivale, Isolepis setacea, Lychnis flos-cuculi, Potentilla palustris, Ranunculus aquatilis, Sanicula europaea, Trifolium medium, Valeriana dioica, Valeriana officinalis

14. Mellerstain Policies, Eden Water, 6438, 6439, 6538, 6539, 6639, Habitat moderately good in part ♥

Wooded policies, lake, burnsides

S	Rare or scarce species	Popul ⁿ	GR-NT	10m	Date	Rec ^{der}	Comment
	Catabrosa aquatica		6538		1999	LWG	Round recently cleaned out lake
	[Leontodon saxatilis]	Modest	648389		1994	RWMC	Introduced
		Large	649388		2001	MEB, PFB	Introduced
	Montia fontana subsp. chondrosperma		647390		2002		Path by house
	[Nuphar lutea]		652386		2001	MEB, PFB	Lake, probably introduced, but see 1853 record from Eden
	Rorippa islandica	Small	650386	30	2001	MEB, PFB	On barish patch at lake side
	Sparganium emersum	Modest	658394	87	2007	MEB	Eden Water
		Small	662398	15	2007	MEB	Eden Water

Charophytes: *Chara globularis/virgata*, 650388, 2001, MEB, PFB, recorded as *C. globularis*, north end of lake, modest colony

Selected axiophytes: *Carex riparia*, 6538, *Ceratocapnos claviculata*, 642396, 642397, 644395, *Cystopteris fragilis*, 6438, wall

Other axiophytes: Alchemilla filicaulis subsp. vestita, Carex acutiformis, Carex caryophyllea, Carex disticha, Carex flacca, Galium odoratum, Iris pseudacorus, Linum catharticum, Mercurialis perennis, Phyllitis scolopendrium, Senecio aquaticus, Valeriana officinalis

Intrusive neophytes: Rhododendron ponticum

Former rare or scarce species:, *Lathraea squamaria*, 6439, 1947, I Terneut, [*Nuphar lutea*], 6639, 1853, Dr F Douglas, Marks Bridge, Eden above, probably introduced, *Polystichum setiferum*, 651384, 1979, AW, Willmot, *Ranunculus lingua*, 6538, 1836, Dr F Douglas

15. Muckle Thairn, Little Thairn, 6537, 6637, Habitat good ♥♥

Grassland on knowes, burnsides

S	Rare or scarce species	Popul ⁿ	GR-NT	10m	Date	Rec ^{der}	Comment
	Carex muricata subsp.		6537		1999	LWG	
	lamprocarpa						
	Dianthus deltoides		665375		1999	LWG	
		Small	667373		1991	MEB	
		Small	668373		1991	MEB	
	Erodium cicutarium		654377	55	2009	LWG	In kale
	Lactuca virosa	50	664375	24	2007	MEB	
	Malva moschata		665375		1999	LWG	Native or introduced
	Sherardia arvensis	Small	664371	77	2007	MEB	On cliff
		Small	664373	87	2007	MEB	
		Large	665375		1999	LWG	
		Four	668372	23	2007	MEB	On cliff
	Trifolium arvense	Large	664373	87	2007	MEB	
			665374		2002	LWG	

Selected axiophytes: Helianthemum nummularium, 6637, Saxifraga granulata, 6637

Other axiophytes: Alchemilla filicaulis subsp. vestita, Briza media, Callitriche hamulata, Carex caryophyllea, Carex disticha, Carex flacca, Geum rivale, Iris pseudacorus, Ononis repens, Potentilla palustris, Ranunculus bulbosus, Senecio aquaticus, Thymus polytrichus, Vulpia bromoides

Former rare or scarce species: *Scabiosa columbaria*, 6637, 1834, Dr G Johnston, craigs by Eden near Nenthorn

16. Nenthorn House, 6737, Habitat fragmentary

Ponds, burnsides

S	Rare or scarce species	Popul ⁿ	GR-NT	10m	Date	Rec ^{der}	Comment
	Potamogeton alpinus	Large	673371		2005	LWG	In small pond adjacent to main pond
							on the Eden Water

17. Girrick, Blinkbonny, 6637, 6638, 6639, 6738, Habitat good in part ♥♥

Grassland on knowes, flushes

S	Rare or scarce species	Popul ⁿ	GR-NT	10m	Date	Rec ^{der}	Comment
	Girrick, west of lane to Nenthorn House	•					
	Dianthus deltoides	Four	661378	39, 49	2009	MEB, LWG	Knowe and road verge
	Geranium pusillum		662379	16	2009	MEB, LWG	On knowe
	Scleranthus annuus		661378	08, 18, 39	2009	MEB, LWG	
			662379	16	2009	MEB, LWG	
	Trifolium striatum		662379	16	2009	MEB, LWG	On knowe
2	Girrick, south of lane to Mellowlees Bridge						
	Dianthus deltoides	One	665380	07	2009	MEB, LWG	Knowe south of road
	Dianthus deltoides	One	665381	40	2009	MEB, LWG	Knowe
		Ten	667382	81, 82, 90	2009	MEB, LWG	Knowe
		Four	668381	76	2009	MEB, LWG	
		16	668382	00, 11, 12	2009	MEB, LWG	Knowe
		8cells, 100	669381		2009	MEB, LWG	On rocky bank
		Small	669382	80	2009	MEB, LWG	On rocky bank
		17	670382	34, 44	2009	MEB, LWG	On rocky bank
	Eleocharis quinqueflora		668381	16	2009	MEB, LWG	Flush
	Scleranthus annuus		664380	54	2009	MEB, LWG	
			665381	40	2009	MEB, LWG	
			667382	90	2009	MEB,	

						LWG	
	Scleranthus annuus		668381	76	2009		
	Scieraninas annaas		000501	/0	2009	LWG	
		Five	669381	05	2009		
		1100	007501	05	2007	LWG	
	Sherardia arvensis		6637		1991		
	Trifolium arvense	One	669382	70		LWG	
	Trifolium striatum		665381	40	2009		
			005581	40	2009	LWG	
			669381	89	2009	MEB,	
			009301	09	2009	LWG	
3	Girrick, north of lane to Mellowlees Bridge, west & east of Girrick					Lwo	
	Cerastium		667383		1995	MEB	
	semidecandrum						
	Dianthus deltoides	21	664384	30, 40	2009	MEB, LWG	Knowe
		Five	665380	81,	2009		Knowe
				82, 93		LWG	
		Small	667383	,,,,,,	1995		
	Geranium pusillum		662383	25,46			
	r			,		LWG	
			662384	36, 77	2009		
			002001	20, 77		LWG	
			664384	11	2009		
			004504	11	2007	LWG	
	Malva moschata	Large	660379	99	2009		Native or introduced
	maiva moschala	Laige	000577		2007	LWG	Turive of infoddeed
	Myosotis ramosissima		667383		1995		
	Scleranthus annuus		660379	99		MEB,	
	Scieraninas annaas		000377	,,,,,,,,,,,,,,,,,,,,,,,,,,,,,,,,,,,,,,,	2007	LWG	
			661379	26	2009		
			001577	20	2007	LWG	
			661380	00, 19	2000		
			001380	00, 19	2009	LWG	
	Scleranthus annuus		661381	00	2009	MEB,	
	scieraninus annuus		001301	00	2009	,	
			661201	50	2000	LWG	
			664384	50	2009	MEB, LWG	
		4 cells	665200		2000		
		4 cens	665380		2009	MEB, LWG	
			667202		1005		
	Tuifaling -tuint	Cma ¹¹	667383	24	1995		
	Trifolium striatum	Small	661379	34	2009		
			664204	40	2000	LWG	
			664384	40	2009	MEB,	
4	Blinkbonny, east of					LWG	
	A6089	26	((0000	24.01	2000	MED	
	Dianthus deltoides	26	668383	24, 91	2009	MEB,	Low basalt wall, north side of A6089
		C 11	660005		0000	LWG	
		6 cells,	669386		2009		On knowe
		18				LWG	
	Erodium cicutarium		669386	64	2009	MEB, LWG	
			670386	26	2009	MEB,	

					LWG
Scleranthus annuus	18	669386	64,	2009	MEB,
			75, 94		LWG
	Two	670386	26	2009	MEB,
					LWG

Selected axiophytes: *Agrimonia eupatoria*, 661379, 662379, mostly along lane, *Helianthemum nummularium*, 6537, 668381, Girrick, south of lane to Mellowlees Bridge, *Knautia arvensis*, 661379, 662379, 664380, 664384, 665381, 666382, 668383, mostly along lane, *Saxifraga granulata*, 6537, 667383, south of lane to Mellowlees Bridge, *Silene vulgaris*, 665381, lane

Other axiophytes [the wetland species are south of the lane to Mellowlees Bridge]: Achillea ptarmica, Aira caryophyllea, Briza media, Carex caryophyllea, Carex disticha, Carex flacca, Carex viridula subsp. brachyrrhyncha, Conopodium majus, Crepis paludosa, Dactylorhiza fuchsii, Galium uliginosum, Geum rivale, Helictotrichon pratense, Iris pseudacorus, Isolepis setacea, Koeleria macrantha, Lychnis flos-cuculi, Ononis repens, Ranunculus bulbosus, Thymus polytrichus, Trifolium medium, Triglochin palustre, Valeriana dioica, Vulpia bromoides

18. Lurgie Loch, 6739, Habitat fine ♥♥♥

Carr woodland, fen

S	Rare or scarce species	Popul ⁿ	GR-NT	10m	Date	Rec ^{der}	Comment
*	Carex lasiocarpa	Large	676395		1999	MEB	
*	Carex vesicaria		6739		2003	EL	Lavery
*	Corallorhiza trifida		676395		1999	MEB	
*	Galium palustre subsp.		676395		1999	MEB,	
	elongatum					LWG	
*	Pyrola minor		676395		1999	MEB,	
						LWG	
*	Stellaria palustris	35	675393	87, 88	2008	LWG	
*		Seven	676394	20, 50	2008	LWG	
*		17	679396	66,	2008	LWG	
				74, 75			
*	Vaccinium oxycoccos	Small	676395		1999	MEB	

Selected axiophytes: Carex curta, 676395, Menyanthes trifoliata, 676395, Pedicularis palustris, 6739, Salix pentandra, 676395, Salix repens, 676395

Other axiophytes: Carex disticha, Conopodium majus, Crepis paludosa, Erica tetralix, Festuca pratensis, Galium uliginosum, Geum rivale, Lychnis flos-cuculi, Potentilla palustris, Valeriana dioica, Valeriana officinalis, Veronica scutellata

Former rare or scarce species: *Carex diandra*, 6739, 1875, A Brotherston, *Carex limosa*, 6739, 1875, T Henderson, *Drosera rotundifolia*, 6739, 1960, F H Perring and BSBI party, *Utricularia intermedia sens. lat.*, 6739, 1853, J Hardy

19. Lurgie Craigs, 6739, Habitat fragmentary

Grassland on knowes

S	Rare or scarce species	Popul ⁿ	GR-NT	10m	Date	Rec ^{der}	Comment
	Montia fontana subsp.		675396		1999	MEB	
	chondrosperma						
	Scleranthus annuus	Large	675396		1999	MEB	

Other axiophytes: Conopodium majus, Koeleria macrantha, Thymus polytrichus, Vulpia bromoides

20. Nenthorn Bridge, Stichill Bridge, 6837, 6936, 6937, Habitat fragmentary Grassland on knowes, burnsides

Selected axiophytes: *Campanula latifolia*, 6936, *Chrysosplenium alternifolium*, 697370, *Saxifraga granulata*, 6936

Other axiophytes: Alchemilla filicaulis subsp. vestita, Carex flacca, Conopodium majus, Geum rivale, Iris pseudacorus, Linum catharticum, Ranunculus bulbosus, Veronica montana

Intrusive neophytes: Allium paradoxum, Rhododendron ponticum

Former rare or scarce species: [*Convolvulus arvensis*], 6837, 1853, Dr F Douglas, *Hypericum humifusum*, 6837, 1836, Dr F Douglas, *Silaum silaus*, 6837, 1964, AGL, bridge below Nenthorn

21. Hareheugh Craigs (see NT64), 6839, Habitat excellent ♥♥♥♥

Grassland on intrusive rocks

22. Hareheugh Craigs, craig near (see NT64), 6939, Habitat good ♥♥

Grassland on intrusive rocks

23. Sundry arable habitats NT63, Habitat fragmentary

S	Rare or scarce species	Popul ⁿ	GR-NT	10m	Date	Rec ^{der}	Comment
	Anthriscus caucalis	One	644338		2002	LWG	Millfield turning, field by B6404 at
	Erodium cicutarium	Four	628399	13	2009	MEB	Fans Hill, below, arable edge
	Fumaria officinalis subsp. wirtgenii		628399	02	2009	MEB	Fans Hill, below
	Fumaria purpurea		675399		2003	LWG	Hardies Mill Place, large colony in 1999
	Persicaria lapathifolia		625352		2000	LWG	Whitrighill Farm, wet area

Selected axiophytes: *Anagallis arvensis*, 605326, Clintmains, 656315, Dalcove, *Galeopsis speciosa*, 6033, Bemersyde Moss , near, 605396, West Morriston, 645373, Rachelfield, 654377, Girrick, 675399, Hardies Mill Place, 685398, Hareheugh Craigs, near, *Lamium amplexicaule*, 6432, Dalcove and Millfield, 6531, Dalcove, 605396, West Morriston, 647323, Dalcove, 649333, Millfield, *Lamium confertum*, 601393, Purvishaugh, 660376, Girrick, 696366, Stichill Bridge, near

S	Rare or scarce species	Popul ⁿ	GR-NT	10m	Date	Rec ^{der}	Comment
	Carduus nutans	One	627398	77	2009	MEB	Fans Hill, below, in headland,
							possible hybrid with C. crispus
		14	628394	25,	2009	MEB	Fans Hill, below, in game strip,
				26, 29			possible hybrid with C. crispus
		14	628395	22,	2009	MEB	Fans Hill, below, in game strip,
				25, 27			possible hybrid with C. crispus
		4 cells,	628396		2009	MEB	Fans Hill, below, in game strip,
		23					possible hybrid with C. crispus
		Four	628397	20,	2009	MEB	Fans Hill, below, in game strip,
				23, 24			possible hybrid with C. crispus
	Carex muricata subsp.	Modest	680373		1995	MEB	Nenthorn Church, car park
	lamprocarpa						
	Carex vesicaria		623378	18	2007	LWG	Brotherstone, near, wet pinewood
	Hypericum humifusum		6039		2001	KB	Brownlie, Purvishaugh
			656315		2002	LWG	Dalcove, set-aside
	Torilis nodosa		6039		2000	KB	Brownlie, Purvishaugh

24. Sundry NT63, Habitat fragmentary

Selected axiophytes: *Agrimonia eupatoria*, 6532, Dalcove, roadside, 641323, Mertoun Newstead, *Ceratocapnos claviculata*, 6039, Purvishaugh, *Equisetum sylvaticum*, 6039, Purvishaugh, *Knautia arvensis*, 6432, Dalcove and Millfield, [*Primula veris*], 644320, Dalcove, pond by, probably introduced, [*Salix pentandra*], 601394, Purvishaugh, planted, 623378, Brotherstone, near, planted, *Silene vulgaris*, 6039, Purvishaugh, Turford Burn

Former rare or scarce species: Epipactis helleborine, 623328, 1960, Dr F H Perring, Danderhall, opposite

NT64 Gordon

(resurveyed 2007)

Hectad Description

Introduction

Most of this account was written in 1988 after survey in 1987 and 1988. It has been updated following resurvey in 2007. Change between the two surveys is indicated by the use of words such as 'now' and 'recent'.

Overview

All of the hectad is in Berwickshire. It lies between 131m by the Eden Water above Mark's Bridge and 272m at Knock Hill.

This is gently undulating country for the most part underlain with deposits of the Upper Old Red Sandstone, but in the west at Hume Craigs there are conspicuous basaltic lavas from which two prongs project east. The first passes by Middle Third and Byrewalls to Hareford Bridge while the second, which may be earlier, forms the hill at Hexpath. In addition there are a variety of intrusive rocks of Carboniferous age known as the Kelso Traps with olivine dolerite at West Gordon, basalts at Hareheugh Craigs, Bellitaw Craigs and Knock Hill, and also some smaller plugs of conglomerate. In the extreme northeast at Spottiswoode the Old Red Sandstone gives way to Silurian rocks.

The post-glacial history of the hectad is interesting. A small part of the great eskers at Greenlaw Moor form a feature at the northeast but elsewhere there are a series of very extensive alluvial deposits indicating substantial post-glacial lakes. The largest, around Gordon Moss at 140m, extends to about 250 hectares. A second lies between Hume and Gordon and extends to about 150 hectares, again at 140m, and a third between Houndslow and Spottiswoode at 210m is much the same size. A fourth area, much smaller, lies south of Corsbie. The scale of these alluvial deposits much exceeds anything of this type elsewhere in the Scottish Borders.

The village of Gordon is the principal settlement. A main road crossing the hectad is the A697 from Coldstream to Edinburgh. The disused railway between Greenlaw and Earlston also crosses the hectad. There is a small disused quarry at the former railway station in Gordon which is now a pond.

Habitats

Woodland of birch and possibly pine must have been extensive in the past, but, except as an aftermath to peat-cutting on the mosses or as fragments associated with conifer plantations, it is only well-represented in this hectad at Bonarparte's Plantation, itself recolonisation following the felling of a pine plantation. *Ceratnocapnos claviculata* is perhaps the only native species of individual interest in this habitat and is surprisingly widespread. It seems to colonise pine plantations rather readily, but is also present under birch.

The *Linnaea borealis* and former *Goodyera repens* of Bonarparte's Plantation may well have been introductions with pine seedlings from the north. There is hardly a fragment of elm or oak woodland with a hint of ancient woodland flora remaining except perhaps at Gordon Common (see below) where *Chrysosplenium alternifolium* occurs near the Eden Water. *Mercurialis perennis* and *Silene dioica* are very scarce. The *Mercurialis* occurs at Hareheugh Craigs and under one roadside hedge where it may be an introduction.

There is a colony of *Cirsium heterophyllum* in wet birchwood at Sheriffmoor Plantation where *Gymnocarpion dryopteris* is also present.

Heather moorland and grasslands intergrade inextricably in the Scottish Borders and together must have covered much of this hectad a few centuries ago. The moorland has been steadily reclaimed with areas on both sides of the Greenlaw to Gordon road lost shortly before 1987. An unexpected area of moor remained at Gordon Common in 1987 but is now lost, having been drained and planted as Gordon Community Woodland. This was quite species-rich and there have been a number of losses. However *Genista anglica* has thrived in the new woodland rides but unfortunately it is now threatened as the *Calluna* amongst which it grows gives way to rank grasses. Another moor flanked Dogden Moss. Part survives within the Greenlaw Moor SSSI, but a further part, outwith the SSSI, is now conifer plantation.

Areas of acid grassland are now restricted, with the most typical example being perhaps the north side of Knock Hill. There the species diversity is largely concentrated in flushes, except for one small knowe with *Botrychium lunaria* and *Viola lutea* which is less acid. The juniper formerly known from this site has long been extinct. The best neutral grasslands are found on the prominent geological features of Greenlaw Dean and Hareheugh Craigs. In Greenlaw Dean the Blackadder Water runs through a spectacular cut in the Old Red Sandstone especially striking at De'il's Neuk. *Helianthemum numularium* is abundant on some of the outcrops but the associated species are rather modest with *Polygala vulgaris, Leontodon hispidus, Helictotrichon pratense* and *Hieracium* species some of the highlights. More locally *Saxifraga granulata* occurs with *Ranunculus bulbosus* and *Carex caryophyllea* while a few wet banks have modest quantities of *Geranium sylvaticum*.

Hareheugh Craigs carries some acid heath vegetation on the north side but most of the south-facing craigs are more basic and support notable colonies of *Carex muricata subsp. lamprocarpa* and *Dianthus deltoides. Helianthemum nummularium* is abundant and supports a population of the Northern Brown Argus butterfly while *Helictotrichon pratense*, *Koeleria macrantha*, three *Hieracium* microspecies and *Viola canina* with its hybrid *V. x intersita* are associates. *Scleranthus annuus* is locally plentiful on the craigs in some years, with other annuals including *Filago minima*, *Geranium columbinum*, *Montia fontana subsp. chondrosperma*, *Stellaria pallida*, *Trifolium striatum* and a strong population of a hybrid *Viola* now considered to be *V. arvensis x lutea* which seems to be part annual and part perennial. In the shade on the north of the craigs is a colony of *Ranunculus auricomus*. *Saxifraga granulata* and *Viola lutea* are found on the lower slopes while by the site of a medieval farmstead is a small knowe with *Cerastium semidecandrum* and *Myosotis ramosissima*. There is a further small craig to the southeast of Hareheugh with *Cerastium semidecandrum*, *Scabiosa columbaria* and *Scleranthus annuus*.

The small part of Hume Craigs in the hectad supports *Montia fontana subsp. chondrosperma*, *Stellaria pallida* and *Viola lutea*. Tiny craigs at Bellitaw, now much damaged by small-scale quarrying, carry the same flora as the nearby Hume Craigs in a depauperate form with two interesting *Cerastium* species, *C. diffusum* and *C. semidecandrum*. As a native species *C. diffusum* is nationally largely restricted to the coast but in the Scottish Borders it extends inland on these rocky knowes as far as Hawick. *Vicia lathyroides* was also present at Bellitaw but has probably now been lost. Greenlaw Kaims are of some limited interest as grassland with *Viola lutea* present.

Roadsides and the old railway line have grassland with a certain component of neophytes, though those on the railway line are now in decline. The relative botanical poverty of the roadsides is indicated by the few small colonies of *Geranium pratense* and *Knautia arvensis* and the interest of the railway is perhaps most notable where it crosses Gordon Moss as a habitat for *Botrychium lunaria* and *Salix repens*.

No significant area of **open water** remains from the post-glacial lakes and still waters comprise a few small ponds, an amenity lake at Spottiswoode Loch and a flooded quarry at Gordon village. Their flora is very restricted. *Nuphar advena* occurs as an introduction at Spottiswoode with *Elodea nuttallii* as a very recent colonist while *Callitriche hermaphroditica* is found at Rumbleton.

Two river systems are represented in the hectad: the Eden Water and the Blackadder Water. The Eden Water, with its tributary the Hareford Burn, is largely canalised and sluggish and its flora is linked to that of the wetland which it drains. The aquatic flora has been losing diversity. There is now only a little each of *Ranunculus trichophyllus*, *Potamogeton crispus* and *P. natans* though *Callitriche hamulata* and *Sparganium emersum* remain more frequent. The burns towards the head of the Eden Water catchment, above and below Hexpathdean and near Meikle Harelaw, have gravel bottoms and are well colonised by *Catabrosa aquatica*. The Blackadder and its tributary the Fangrist Burn are much brisker and their beds, together with some adjacent ox-bows and ditches are remarkable for frequent large colonies of *Berula erecta* approaching its highest altitude in Britain. *Ranunculus circinatus* has been recorded here in the past. *Carex acuta* is present in the upper reaches of the Blackadder.

The **wetland** habitats are diverse and sometimes important ranging from small flushes through wet meadows and haughs to extensive areas of fen and acid peat.

Gordon and Lightfield Mosses are deservedly the most famous. Here a post-glacial lake fed by numerous springs had developed into a varied wetland with wet meadows, spring mires, areas of deep peat with acid *Sphagnum* bog on top and peaty pools and channels. Peat-cutting and drainage in the eighteenth and nineteenth centuries much altered the area. Canalising the Hareford Burn in a

stank in 1820 eliminated much of the open water whose margins were formerly colonised by Lythrum salicaria, Ranunculus lingua, R. sceleratus, Hippuris vulgaris, Stellaria palustris, Lemna trisulca, Sparganium minimum, Utricularia minor, Typha latifolia, various Potamogeton species and *Carex aquatilis*. Of these only *Lemna trisulca* and *Typha latifolia* now survive, these being found in small quantity in ditches and pools in Gordon Moss. The drainage allowed agricultural improvements which reduced the heath and wet meadows around the margins at Lightfield eliminating Parnassia palustris and Trollius europaeus. Genista anglica and Apium inundatum survived until recently, but the Apium at least seems now to have gone. Cirsium heterophyllum is still at Gordon Moss. Peat-cutting at Gordon Moss broke up the bog surface and when it was abandoned the cuttings became colonised by birch, creating what is now the largest birchwood in the Scottish Borders. However, much interest remains. Gordon Moss reserve was acquired for its Platanthera bifolia and Coralorhiza trifida but it also has a good variety of willows including Salix pentandra and S. phylicifolia and superb colonies of Carex paniculata, C. disticha and Dryopteris carthusiana together with a surprising variety of wetland and woodland habitats within an outwardly uniform woodland appearance. However the habitat has recently become much more uniform as the wetland has dried out and the open areas have wooded over. Platanthera has declined so much that glades have recently been cut to try to recreate suitable habitat for this orchid. The woodland element of the flora includes a large population of *Listera ovata*, a grove of *Populus* tremula, several colonies of Pyrola minor and scattered Moehringia trinervia.

The areas outwith the wildlife reserve were under immediate sentence of change in 1987 following the then-recent agricultural drainage schemes but were still varied and interesting. The fields north of the Hareford Burn have now been drained and have lost much of their botanical interest, but those south of the burn are largely unchanged and retain good wetland habitat. There are very modest areas of bog with *Eriophorum angustifolium* and *E. vaginatum* and a little active *Sphagnum* where *Drosera rotundifolia* and *Narthecium ossifragum* are found. These grade into flushed grassland with *Filipendula ulmaria*, *Valeriana officinalis*, *V. dioica*, *Hydrocotyle vulgaris* and a variety of associates. The Tower Burn is more open and carries a large population of *Catabrosa aquatica* which in 1987 was also plentiful elsewhere round Gordon Moss in freshly cut ditches through the peat, but has since declined. Also in the Tower Burn is *Ranunculus hederaceus*, a once common species becoming relatively scarce in the county. *Apium nodiflorum* is present in a ditch to the west of the Moss, at its sole extant Berwickshire station.

Nothing of significance remains of the former wetlands between Hume and Gordon, where there were old records of Potamogeton alpinus, nor of the drier areas towards Hume Castle with Genista anglica, nor indeed of the former wetland between Houndslow and Spottiswoode. The continuing occurrence of Catabrosa aquatica in a ditch through the deposit of fen peat at Howlets Ha' is indicative of its wetland history. Below Corsbie something of interest does still remain. Corsbie Bog itself is a raised moss much cut-over and colonised by birch, though in 1987 it retained enough open moss to support Vaccinium oxycoccus and a colony of the large heath butterfly. It no longer supported the Carex limosa formerly known there. Vaccinium oxycoccus could not be refound in 2007, but the associated woodland still contains abundant Dryopteris carthusiana. To the south, Everett Moss is a more significant wetland. At the east end there is Juncus acutiflorus fen with Valeriana officinalis, Equisetum fluviatile, Dactylorhiza purpurella and Carex paniculata. This is adjoined by a large stand of *Phragmites* with Angelica sylvestris and Cicuta virosa and this in turn grades into an area with Carex paniculata, Juncus species, Eriophorum angustifolium and plentiful Cicuta virosa. Behind this is carr woodland with willow and birch associated with Dryopteris carthusiana. Catabrosa aquatica occurs in a muddy cattle pool at the margin. Curiously, Filipendula ulmaria appears to be absent.

An important peatland of another sort is the fine raised mire of Dogden Moss, perhaps the best preserved such mire in the Scottish Borders. The *Sphagnum* and *Eriophorum vaginatum* have but

few associates though *Drosera rotundifolia* is abundant and *Empetrum nigrum* frequent. *Vaccinium* oxycoccus is constant across the whole moss, but in varying abundance, while *Narthecium* ossifragum occurs in good quantity but more locally. The rare Northern Deergrass *Trichophorum* cespitosum subsp. cespitosum is present in several places and its hybrid with *T. c. subsp.* germanicum, *T. c. nothosubsp. foersteri*, is constant across much of the moss and is sometimes proliferous.

The modest-sized Jordanlaw Moss was somewhat similar but the part remaining today is small in comparison to that planted with conifers in the early 1970's. This fragment has now dried out and no bog community is left.

The richer flush communities are now rare following agricultural activities that have eliminated such species as *Parnassia palustris* at Lightfield and Rumbleton but good examples occur well up the Fangrist Burn and there are still flushes by the Rumbleton Burn with *Dactylorhiza incarnata* and pools with *Catabrosa aquatica*. The edges of the Fangrist Burn support colonies of *Blysmus compressus* and *Isolepis setacea* while small flushes carry the community characterised by *Carex dioica* and *Eleocharis quinqueflora* with *Eriophorum latifolium*, *Euphrasia scottica*, *Selaginella selaginoides*, *Parnassia palustris*, *Pinguicula vulgaris*, *Carex hostiana* and *C. viridula subsp. brachyrrhyncha*. The flushed areas in the haughs down the Blackadder support *Dactylorhiza incarnata* with a rich variety of associates including *Blysmus compressus*. However the best example has now been compromised by the digging of a duck pond.

The **arable weed flora** of the hectad includes *Anchusa arvensis*, *Euphorbia helioscopia*, *Fumaria muralis*, *Galeopsis speciosa*, *Lamium confertum* and *Raphanus raphanistrum*. *Galeopsis speciosa* and *Lamium confertum* are notably widespread and occasionally abundant. *Papaver dubium* and *Thlaspi arvense* are now rare but *Matricaria recutita* was found in some quantity near Gordon in 1987 and has since become more frequent. Species that are now almost confined to gardens include *Sonchus oleraceus*, *Urtica urens* and *Veronica agrestis*. Set-aside near Gordon Moss in 2007 revealed the presence of *Fumaria bastardii*, *F. densiflora*, *F. officinalis subsp. wirtgenii*, *F. purpurea*, *Geranium pusillum*, *Papaver dubium subsp. lecoqii*, *Persicaria lapathifolia* and *Viola tricolor*. *Mentha arvensis* occurs in a wet field near Gore Bridge. *Bromus hordeaceus subsp. longipedicellatus* was recorded by Hareford Bridge in 2007, but was not very distinct from *subsp. hordeaceus*. Overall, this is a hectad with a notably rich arable weed flora.

The **neophyte element in the flora** of the hectad was considered minimal in 1988 with *Matricaria discoidea* and *Veronica filiformis* the most evident species. This has been changing. The roadsides have been colonised by the usual range of halophytes and to a lesser extent by the native *Spergularia rubra*. *Buddleja davidii* and *Allium paradoxum* have colonised in Gordon village. *Rumex longifolius* (arguable native) has become quite widespread by roads and in damp places in the unimproved fields, while *Dipsacus laciniatus, Sinapis alba* and *Phacelia tanacetifolia* have been planted as game crops. *Anisantha diandra, Amsinckia micrantha* and *Erysimum cheiranthoides* are new arable weeds. A paddock near Gordon Common was planted with a wildflower mix in 2007 which included *Agrostemma githago, Anthemis arvensis, Centaurea cyanus* and *Chrysanthemum segetum*. It has since been returned to grass. Recent planting at Howlets Ha' includes two locally scarce species, *Euonymus europaeus* and *Viburnum opulus*.

GR - NT	Ref	Site	Habitats
6040, 6041, 6141	1	Gordon Bogs, west section, Fans	Birchwood, wet meadow
6043	2	Everett Moss	Fen, reed bed and willow carr
6048, 6049, 6149	3	Spottiswoode Loch	Lake, wetland, woodland
6143	4	Huntly Wood	Spruce plantation
6144	5	Corsbie Bog	Former raised bog
6147	6	Sheriffmoor Plantation	Mixed plantation with birch
6149	7	Jordanlaw Moss	Former raised bog
6342	8	Gordon Bogs, central section,	Wet birchwood
		Gordon Moss SSSI	
6242, 6342, 6442	9	Gordon Bogs, central section, outwith SSSI	Birchwood, wet meadow
6244, 6245	10	Corsbie Fen	Wet meadow and sandy knowe
6341, 6441	11	Gordon Bogs, east section, north of	Wet meadow
		Lightfield	
6440, 6441	12	Lightfield Moor, south of Lightfield	Wet meadow and heath
6440	13	Bonarparte's Covert	Birchwood and pine plantation
6443	14	Gordon Meadow	Grassland on rocky knowes
6541, 6641	15	Hareford Burn	Canalised burn
6640	16	Eden Water	Canalised burn
6543, 6544, 6643,	17	Gordon Community Woodland,	Mixed woodland on heath
6644		south of old railway	
6544, 6644	18	Gordon Community Woodland,	Mixed woodland on heath
	10	north of old railway	<u></u>
6547	19	Meikle Harelaw	Ditch through improved
< 7 4 <i>4</i>	•		grassland
6546	20	Hexpathdean, lower section	Burnsides and sandy knowes
6547, 6647	21	Hexpathdean, upper section	Burnsides and sandy knowes
6648, 6649, 6747,	22	Halliburton, Blackadder Water	Haughs, banks and scaurs
6748, 6847, 6848	• • •	near	
6749, 6849	23	Dogden Moss, west section	Raised bog with rand intact
6949	1	Dogden Moss, east section	Raised bog with rand intact
6839, 6840, 6940	25	Hareheugh Craigs (part NT63)	Grassland on intrusive rocks
6939, 6940	26	Hareheugh Craigs, craig near (part NT63)	Grassland on intrusive rocks
6842, 6843, 6942	27	Gore Bridge, Middlemoor	Plantation and wetland
6943	28	Bellitaw Craigs	Grassland on intrusive rocks
6941	29	Hume Craigs, west section	Grassland on intrusive rocks
6945, 7045	30	Rumbleton Burn (part NT74)	Wet meadow and heath
6946, 6947, 6948	31	Greenlaw Dean, main section	Haughs, banks and scaurs
6948, 6949	32	Fangrist Burn	Flushes and burnsides
64	33	Sundry	Arable habitats
64	34	Sundry	Sundry habitats

Index of Sites NT64 Gordon

Site Register NT64 Gordon

1. Gordon Bogs, west section, Fans, 6040, 6041, 6141, Habitat fragmentary

Birchwood on fragment of former raised bog, wet meadow, ponds, ditches and sandy knowe

S	Rare or scarce species	Popul ⁿ	GR-NT	10m	Date	Rec ^{der}	Comment
	Catabrosa aquatica	Small	605404	03	2002	MEB	Pond
		Small	608410		1987	MEB	Ditch, probably lost by 2002
	Cerastium semidecandrum	30	607408	81	2002	MEB	Knowe
	[Erodium cicutarium]	Three	610416	41	2002	MEB	Knowe, probably casual
	Montia fontana subsp. variabilis	Small	615417	34	2002	MEB	
		Small	617418		1987	MEB, MM	
	Spergularia rubra	Twelve	615417	90	2002	MEB	Knowe
		Small	616417	04	2002	MEB	

Selected axiophytes: Anthyllis vulneraria, 607414, Carex curta, 610412, 614417, Carex paniculata, 614418, Ceratocapnos claviculata, 6141, Hydrocotyle vulgaris, 618418, Potamogeton pectinatus, 604404, Salix repens, 618418

Other axiophytes: Ajuga reptans, Alchemilla filicaulis subsp. vestita, Briza media, Carex acutiformis, Carex disticha, Carex flacca, Crepis paludosa, Dryopteris carthusiana, Erica tetralix, Galium uliginosum, Geum rivale, Iris pseudacorus, Lychnis flos-cuculi, Potentilla palustris, Trifolium medium, Triglochin palustre, Valeriana dioica, Valeriana officinalis, Veronica scutellata, Vulpia bromoides

Intrusive neophytes: Rhododendron ponticum, by pond

2. Everett Moss, 6043, Habitat fine *******

Fen, reed bed and willow carr

S	Rare or scarce species	Popul ⁿ	GR-NT	10m	Date	Rec ^{der}	Comment
	Catabrosa aquatica	Small	605432	35	2007	MEB	Spring
						et al	
		Large	605434	95	2007	MEB	Spring
						et al	
	Cicuta virosa	Large	603430	27	2007	MEB	Fen, most of colony inaccessible
						et al	

Selected axiophytes: *Carex curta*, 602430, *Carex paniculata*, 604432, *Menyanthes trifoliata*, 6043, *Pedicularis palustris*, 6043, *Salix repens*, 6043

Other axiophytes: Achillea ptarmica, Carex disticha, Conopodium majus, Dactylorhiza purpurella, Dryopteris carthusiana, Galium uliginosum, Geum rivale, Lychnis flos-cuculi, Potentilla palustris, Valeriana dioica, Valeriana officinalis, Veronica scutellata

Former rare or scarce species: Potamogeton pusillus, 6043, 1880, J Hardy, in Eden Water

3. Spottiswoode Loch, 6048, 6049, 6149, Habitat fragmentary

Artificial lake in former wetland with extensive policy woodlands and plantations

S	Rare or scarce species	Popul ⁿ	GR-NT	10m	Date	Rec ^{der}	Comment
	Listera ovata	Modest	603498		2007	DGL	Conservation woodland
	Vicia sativa subsp. segetalis	Large	608486	19	2007	MEB, LWG	Forestry tracksides

Selected axiophytes: *Callitriche hermaphroditica*, 6049, *Carex paniculata*, 6049, 610490, *Ceratocapnos claviculata*, 6048, 6049, *Potamogeton pectinatus*, 610493

Other axiophytes: Achillea ptarmica, Ajuga reptans, Callitriche hamulata, Carex disticha, Geum rivale, Iris pseudacorus, Lychnis flos-cuculi, Potentilla palustris, [Quercus petraea], planted, Stellaria holostea, Veronica scutellata

Intrusive neophytes: Doronicum pardalianches, Rhododendron ponticum

4. Huntly Wood, 6143, Habitat lost

Former pine wood, now spruce plantation

Former rare or scarce species: *Goodyera repens*, 6143, 1880, W Stobbs, *Linnaea borealis*, 6143, 1929, J Readman, *Pyrola minor*, 6143, 1880, W Stobbs

5. Corsbie Bog, 6144, Habitat fragmentary

Pine and birch on fragment of former raised bog

Selected axiophytes: Carex curta, 613444

Other axiophytes: Dryopteris carthusiana, Erica tetralix, Iris pseudacorus, Potentilla palustris

Former rare or scarce species: *Carex laevigata*, 6144, 1892, C Stuart, A H Evans, *Carex limosa*, 6144, 1892, C Stuart, A H Evans, *Drosera rotundifolia*, 6144, 1880, J Hardy, *Vaccinium oxycoccos*, Small, 611442, 1987, MEB, PFB

6. Sheriffmoor Plantation, 6147, Habitat moderately good in part ♥

Mixed plantation including birchwood on site of moorland and wetland

S	Rare or scarce species	Popul ⁿ	GR-NT	10m	Date	Rec ^{der}	Comment
	Cirsium heterophyllum	Large	610476	23	2002	MEB	

Selected axiophytes: Gymnocarpium dryopteris, 6247, Hydrocotyle vulgaris, 622477

Other axiophytes: Achillea ptarmica, Callitriche hamulata, Carex disticha, Dryopteris carthusiana, Iris pseudacorus, Luzula pilosa, Potentilla palustris, Veronica scutellata

7. Jordanlaw Moss, 6149, Habitat lost

Spruce plantation and birchwood fragment on former raised bog

Selected axiophytes: Carex curta, 619498, Menyanthes trifoliata, 617501

Other axiophytes: Achillea ptarmica, Dryopteris carthusiana, Erica tetralix, Potentilla palustris

Former rare or scarce species: *Drosera rotundifolia*, small, 619498, 619499, 1987, MEB, PFB, *Sparganium natans*, 6149, 1880, Anon, *Trientalis europaea*, small, once plenty, 6149, 1870, Lady John Scott, *Vaccinium oxycoccos*, 6149, 1881, J Ferguson

8. Gordon Bogs, central section (within SSSI), Gordon Moss, 6342, Habitat fine ♥♥♥

Wet birchwood on site of former spring mire and raised bog (the canalised burns at the boundaries are treated as outwith SSSI), site progressively drying out and declining in interest

Botrychium lunaria			10m	Dave	Rec ^{der}	Comment (with compartment ref.)
	3, 1	634424	13, 86	2006	DGL	Old railway, E3
	Lots	635425		2006	AW	West, old railway, F4
Cirsium heterophyllum	13 fl	630425	55,96	2007	LWG	A4
1	60 fl	631425			LWG	B4
Corallorhiza trifida	1, 1	633425	69, 97	2007	MEB	D4
J. J	,				et al	
	Five	634423	36	2006		E2
						Gray, Spalding, E4
						20 in 2006, DGL, E5
		001120		_007		20 2000, 202, 20
		635425	,	2006		West, F4
Galium palustre subsp.	Few		25			F5
		000.20				
-		631423		1980		B2
Lenina mistica	4 cells					E5
						E6
						F5
	5 00115		00			F6
			00			I3
Listera ovata						B4
						C2
	1/		04 02			C3
						D4
	200	033420		2007	PFB	D5
	Modest	637425	,	1991	MEB	H4
Molinia caerulea subsp.	Patch	634423	56	2007	LWG	Det. MEB, E2
arundinacea						
Platanthera bifolia		630425		1980	MEB	A4
	1, 1	631425	35, 67	1996	AG, RS	Gray, Spalding, B4
		631426		1980	MEB	B5
		632423		1988	MEB	C2
	One	632425	69	1996	AG, RS	Gray, Spalding, C4
	1, 1	632426	10, 59	2007	LWG	C5
		632427				C6
	33					
	4 cells, 9	633425		2002	ND et	Dickson, D4
	,				al	,
	3 cells,	633426		1996		Gray, Spalding, D5
	11					· • •
	One	633427	16	2006	MEB	D6
		634424				E3
	3 cells, 5					Dickson, E4
	- 7					,
	1, 1	634426	11, 43	2007		E5
	7		.,			F4
	One		00			Gray, Spalding, F5
						H3
Pyrola minor	Patches	634423	34, 54			E2
	4 cells	634426	54, 54		MEB	E5
	arundinacea Platanthera bifolia	elongatum Lemna trisulca 4 cells 5 cells 5 cells Listera ovata 14 Modest 200 Modest 200 Modest 200 Modest Platanthera bifolia 1, 1 1, 1 3 cells, 33 4 cells, 9 3 cells, 11 One 1, 1 3 cells, 5 1, 1 One 1, 1 0 one 1, 1 1, 1 0 one 1, 1 1, 1 0 one 1, 1 1, 1 1	36 634425 14 634426 14 634426 14 635425 Galium palustre subsp. elongatumFew14 631423 4 cells 634426 5 cells 634427 5 cells 635426 635427 635426 635427 635426 14 632424 Listera ovata 631425 14 632424 Modest 637425 200 633426 Molinia caerulea subsp. arundinaceaAcells, 6304251, 1 631425 632423 630425 1, 1 631426 632423 630425 1, 1 631426 632423 630425 1, 1 631426 632423 630425 1, 1 631426 3 cells, 632427 33 3 633426 11 634424 3 cells, 5 634425 1, 1 634426 11 634426 11 634426 11 634426 11 634426 11 634426 11 634426 11 634426 12 635425 13 634426 14 635425 15 634426 16 635425 17 634426 18 635425 19 635426 11 635425 11 635425 12 635425 13 635425 14 635425 <td>36$634425$$15, 28$$14$$634426$$11, 23, 33$$635425$$635426$$25$<math>Galium palustre subsp.elongatumFew$635426$$25$$Lemna trisulca$$631423$$4 cells$$634426$$5 cells$$634427$$5 cells$$635426$$635426$$635427$$00$$638424$$631425$$632423$$632423$$14$$Listera ovata$$631425$$56$$633426$$63, 67, 93$$14$$632424$$04, 92$$633426$$63, 67, 93$$200$$633426$$63, 67, 93$$63425$$56$$200$$633426$$63, 67, 93$$63425$<math>Audinia caerulea subsp.arundinaceaPatch$634423$$56$$Platanthera bifolia$$630425$$69$$1, 1$$632425$$69$$1, 1$$632426$$10, 59$$3 cells, 632427$$33$$633426$$10, 59$$3 cells, 9$$3 cells, 633426$$11, 633426$$11, 633426$$11, 633426$$11$$634424$$3 cells, 5$$634424$$3 cells, 5$$634424$$3 cells, 5$$634425$$11, 43$$635425$$11, 143$$635425$$11, 1$$634426$$11, 43$$635425$$0ne$$635426$$00$$0ne$$635426$$00$</math></math></td> <td>36$634425$$15, 28$$1996$14$634426$$11, 23, 33$$2007 23, 33$$635425$$2007$$23, 33$$2006$Galium palustre subsp. elongatumFew$635426$$25$$2007$$631423$1980$4$ cells$631423$1980$4$ cells$634426$2007$5$ cells$634427$2007$5$ cells$635426$2007$635427$002007$635427$002007$635427$002007$638424$1987Listera ovata$631425$1988$14$$632423$1988$14$$632423$1988$14$$632423$1991Modest$637425$1991Molinia caerulea subsp. arundinaceaPatch$634423$56$1, 1$$631423$562007$3$$632423$19881, 1$631423$$632423$1980$632423$1980$1, 1$$631426$1980$1, 1$$632426$10, 592007$3$$3$$632427$$2007$$3$$3$$633425$$2002$$3$$3$$633425$$2002$$3$$633425$$10, 59$$2007$$3$$3$$633425$$10, 59$$2007$$3$$633425$$2007$$3$$3$$633425$$10, 59$$2007$$3$$633425$$10, 59$<</td> <td>Five$634423$$36$$2006DGL36$$634425$$15, 28$$1996AG, RS14$$634426$$11,$ $23, 33$$2006$AWGalium palustre subsp. elongatumFew$635426$$25$$2007$MEB et al$4$ cells$631423$$1980MEB4$ cells$634426$$2007LWG5$ cells$634427$$2007LWG5$ cells$635426$$2007LWG635427$$00$$2007LWG635427$$00$$2007LWG635427$$00$$2007LWG635427$$00$$2007LWG635427$$00$$2007LWG635425$$1988$MEBListera ovata$631425$$1988MEB14$$632424$$04, 92$$2007$PFBModest$633426$$63, 2007$PFBModest$633426$$63, 2007PFB14$$632423$$1991MEB14$$632423$$1991MEB14$$632423$$1991MEB14$$633426$$63, 2007LWG2000$$633426$$63, 2007LWG3$$63422$$1980MEB11$$63423$$1980MEB11$$63423$$1980MEB12$$63, 2427$$2007LWG3$$611, 1$$634227$$1996$AG, RS<</td>	36 634425 $15, 28$ 14 634426 $11, 23, 33$ 635425 635426 25 $Galium palustre subsp.elongatumFew63542625Lemna trisulca6314234 cells6344265 cells6344275 cells6354266354266354270063842463142563242363242314Listera ovata6314255663342663, 67, 931463242404, 9263342663, 67, 9320063342663, 67, 93634255620063342663, 67, 9363425Audinia caerulea subsp.arundinaceaPatch63442356Platanthera bifolia630425691, 1632425691, 163242610, 593 cells, 6324273363342610, 593 cells, 93 cells, 63342611, 63342611, 63342611, 633426116344243 cells, 56344243 cells, 56344243 cells, 563442511, 4363542511, 14363542511, 163442611, 436354250ne635426000ne63542600$	36 634425 $15, 28$ 1996 14 634426 $11, 23, 33$ $2007 23, 33$ 635425 2007 $23, 33$ 2006 Galium palustre subsp. elongatumFew 635426 25 2007 631423 1980 4 cells 631423 1980 4 cells 634426 2007 5 cells 634427 2007 5 cells 635426 2007 635427 002007 635427 002007 635427 002007 638424 1987Listera ovata 631425 1988 14 632423 1988 14 632423 1988 14 632423 1991Modest 637425 1991Molinia caerulea subsp. arundinaceaPatch 634423 56 $1, 1$ 631423 562007 3 632423 19881, 1 631423 632423 1980 632423 1980 $1, 1$ 631426 1980 $1, 1$ 632426 10, 592007 3 3 632427 2007 3 3 633425 2002 3 3 633425 2002 3 633425 $10, 59$ 2007 3 3 633425 $10, 59$ 2007 3 633425 2007 3 3 633425 $10, 59$ 2007 3 633425 $10, 59$ <	Five 634423 36 2006 DGL 36 634425 $15, 28$ 1996 AG, RS 14 634426 $11,$ $23, 33$ 2006 AWGalium palustre subsp. elongatumFew 635426 25 2007 MEB et al 4 cells 631423 1980 MEB 4 cells 634426 2007 LWG 5 cells 634427 2007 LWG 5 cells 635426 2007 LWG 635427 00 2007 LWG 635425 1988 MEBListera ovata 631425 1988 MEB 14 632424 $04, 92$ 2007 PFBModest 633426 $63, 2007$ PFBModest 633426 $63, 2007$ PFB 14 632423 1991 MEB 14 632423 1991 MEB 14 632423 1991 MEB 14 633426 $63, 2007$ LWG 2000 633426 $63, 2007$ LWG 3 63422 1980 MEB 11 63423 1980 MEB 11 63423 1980 MEB 12 $63, 2427$ 2007 LWG 3 $611, 1$ 634227 1996 AG, RS<

*	Salix phylicifolia	Five	635425	01	2007	MEB	F4
						et al	

Selected axiophytes: *Callitriche hermaphroditica*, 632423, *Carex curta*, 6342, *Carex paniculata*, 6342, *Ceratocapnos claviculata*, 6342, *Chenopodium bonus-henricus*, 635428, naturalised introduction, *Chrysosplenium alternifolium*, 6342, *Hydrocotyle vulgaris*, 631425, *Menyanthes trifoliata*, 6342, *Narthecium ossifragum*, 631425, 632425, 637425, *Populus tremula*, 630423, 630424, 630425, 632425, *Salix pentandra*, 6342, *Salix repens*, 633427, *Saxifraga granulata*, 637426

Other axiophytes: Achillea ptarmica, Ajuga reptans, Alchemilla filicaulis subsp. vestita, Carex disticha, Carex pulicaris, Crepis paludosa, Dactylorhiza fuchsii, Dactylorhiza maculata, Dactylorhiza purpurella, Dryopteris carthusiana, Erica tetralix, Galium uliginosum, Geum rivale, Iris pseudacorus, Luzula pilosa, Lychnis flos-cuculi, Potentilla palustris, Rhinanthus minor, Triglochin palustre, Valeriana dioica, Valeriana officinalis

Intrusive neophytes: Symphoricarpos albus, edge of tip

Former rare or scarce species: *Carex aquatilis*, 6342, 1915, J J M L Aiken, *Carex diandra*, 6342, 1880, C Stuart, *Carex laevigata*, 6342, 1869, C Stuart, *Carex pallescens*, 6342, 1880, C Stuart, *Dactylorhiza incarnata*, 635426, 1982, MEB, *Drosera rotundifolia*, few, 634425, 1993, MEB, *Genista anglica*, 6342, 1880, C Stuart, *Hippuris vulgaris*, 6342, 1880, C Stuart, *Lythrum salicaria*, 6342, 1886, C Stuart, grows at sides of moss holes, *Platanthera bifolia*, 634427, 1957, G Grahame, GR approx. only, *Potamogeton alpinus*, 6342, 1881, R C C Renton, *Potamogeton coloratus*, 6342, 1880, C Stuart, *Ranunculus lingua*, 6342, 1976, A Somerville, *Salix myrsinifolia*, 6342, 1880, A Brotherston, *Schoenus nigricans*, 63423, 1982, MEB, *Spergularia rubra*, 6342, 1960, D Bayliss, probably railway, *Stellaria palustris*, three, 634426, 1993, MEB, *Trifolium arvense*, 6342, 1982, A Dickson, *Vaccinium oxycoccos*, 6342, 1960, A J Younger, *Valerianella locusta*, 6342, 1967, A Somerville, probably railway

Former charophytes: *Chara globularis*, 6342, 1881, Anon, det. A Bennett, herb BM, *Nitella opaca*, 6342, 1881, Anon, herb BM

9. Gordon Bogs, central section (outwith SSSI), 6242, 6342, 6442, Habitat moderately good ♥

Birchwood fragments, raised bog fragments, wet meadows and canalised burns

S	Rare or scarce species	Popul ⁿ	GR-NT	10m	Date	Rec ^{der}	Comment
	Apium nodiflorum	2x1m	629425	49	2007	MEB	Ditch to west of moss
		1x1m	629426	40	2007	MEB	Ditch to west of moss
	Catabrosa aquatica	12 cells	624421-		2007	MEB	Hareford Burn
		of 100m	631425				
		4 cells of	628425-		2007	MEB	Ditch to west of moss
		100m	630425				
		Casual	632422	96	2007	MEB	Hareford Burn at moss
		Casual	633422	53	2007	MEB	Hareford Burn at moss
		4 cells of	636421-		1987	MEB	Hareford Burn at moss
		100m	639423				
		Casual	639424	66, 77	2007	MEB	Moss Burn at moss
		4 cells of	639425-		2007	MEB	Tower Burn
		100m	640425				
	Drosera rotundifolia	Modest	627421		2007	LWG	South of moss
		One	630420	87	2007	MEB	South of moss
		One	631420	07	2007	MEB	South of moss
	Sparganium emersum		6342		1982	MEB	Probably lost by 2007

Selected axiophytes: *Carex paniculata*, 6242, 6341, *Ceratocapnos claviculata*, 6241, 6242, 6341, 6342, *Chrysosplenium alternifolium*, 623421, *Hydrocotyle vulgaris*, 6241, 6341, 6342, *Menyanthes trifoliata*, 6342, *Narthecium ossifragum*, 6242, 6342, *Salix repens*, 6242, 6341, 6342

Other axiophytes: Achillea ptarmica, Ajuga reptans, Erica tetralix, Galium uliginosum, Lychnis flos-cuculi, Potentilla palustris, Triglochin palustre, Valeriana dioica, Valeriana officinalis

10. Corsbie Fen, 6244, 6245, Habitat good ♥♥

Fen, wet meadow and sandy knowe

S	Rare or scarce species	Popul ⁿ	GR-NT	10m	Date	Rec ^{der}	Comment
	Botrychium lunaria	Five	622450		2002	MEB	
		Six	623450		2002	MEB	
	Catabrosa aquatica	Small	623449	46	2002	MEB	
	-	Small	623449	58	2002	MEB	
	Galium palustre subsp.	Small	620449	11	2002	MEB	
	elongatum						

Selected axiophytes: Carex paniculata, 6244, 6245, Viola lutea, 622450, 623450

Other axiophytes: Achillea ptarmica, Anemone nemorosa, Cardamine amara, Carex caryophyllea, Carex disticha, Conopodium majus, Dryopteris carthusiana, Geum rivale, Iris pseudacorus, Lychnis flos-cuculi, Potentilla palustris, Trifolium medium, Veronica scutellata

11. Gordon Bogs, east section, north of Lightfield, 6341, 6441, Habitat moderately good ♥

Wet meadows and canalised burn

S	Rare or scarce species	Popul ⁿ	GR-NT	10m	Date	Rec ^{der}	Comment
	Drosera rotundifolia		641418		2006	TR	Rafferty
	Montia fontana subsp. variabilis	Small	630418	10	2007	MEB	
	Sparganium emersum	Small	643419	97	2007	MEB	Hareford Burn
		Large	644419	35, 74	2007	MEB	Hareford Burn
		Modest	645419	42	2007	MEB	Hareford Burn
		Small	647418	17	2007	MEB	Hareford Burn

Selected axiophytes: *Carex paniculata*, 643420, 645419, *Chrysosplenium alternifolium*, 643419, 643420, *Hydrocotyle vulgaris*, 6441, *Narthecium ossifragum*, 644418, *Salix repens*, 6441

Other axiophytes: Achillea ptarmica, Ajuga reptans, Briza media, Callitriche hamulata, Carex disticha, Carex flacca, Carex hostiana, Carex pulicaris, Crepis paludosa, Dactylorhiza maculata, Dryopteris carthusiana, Erica tetralix, Festuca pratensis, Galium uliginosum, Geum rivale, Iris pseudacorus, Linum catharticum, Lychnis flos-cuculi, Potentilla palustris, Triglochin palustre, Valeriana dioica, Valeriana officinalis, Veronica scutellata

Former rare or scarce species: *Eleocharis quinqueflora*, 6441, 1869, C Stuart, *Hippuris vulgaris*, 6441, 1869, C Stuart, *Pyrola minor*, 6441, 1842, G Darling, *Trollius europaeus*, 6441, 1842, G Darling

12. Lightfield Moor, south of Lightfield, 6440, 6441, Habitat moderately good ♥

Wet meadow and heath, damaged by drainage

S	Rare or scarce species	Popul ⁿ	GR-NT	10m	Date	Rec ^{der}	Comment
	Genista anglica		643409		1988	MEB	
			643411		2006	TR	Rafferty

Selected axiophytes: *Ceratocapnos claviculata*, 641410, 641411, *Hydrocotyle vulgaris*, 641411, 643411 *Menyanthes trifoliata*, 644418

Other axiophytes: Carex pulicaris, Dactylorhiza fuchsii, Dactylorhiza maculata, Erica tetralix, Galium uliginosum, Lychnis flos-cuculi, Veronica scutellata

Former rare or scarce species: Apium inundatum, 644412, 1988, MEB

13. Bonarparte's Covert, 6440, Habitat good ♥♥

Birchwood and second generation pine plantation on former moorland, birch ageing and site likely to decline in interest unless colonisation of scarce species occurs as pines mature

S	Rare or scarce species	Popul ⁿ	GR-NT	10m	Date	Rec ^{der}	Comment
	[Hypericum		645405		1995	PSL	Lusby, perhaps casual
	humifusum]						
	Linnaea borealis	20x20m	646406	74	2007	MEB	Under birch

Selected axiophytes: Ceratocapnos claviculata, 6440, Salix pentandra, 645405

Other axiophytes: Luzula pilosa

Former rare or scarce species: *Goodyera repens*, 6440, 1956, H M Brown, *Listera cordata*, 6440, 1886, C Stuart

14. Gordon Meadow, 6443, Habitat moderately good ♥

Grassland on rocky knowes, an outcrop of the Kelso Traps

Selected axiophytes: Viola lutea, 646435, 646436, 647435, 647436

Other axiophytes: Anemone nemorosa, Conopodium majus

15. Hareford Burn, 6541, 6641, Habitat fragmentary

Canalised burn

S	Rare or scarce species	Popul ⁿ	GR-NT	10m	Date	Rec ^{der}	Comment
	Sparganium emersum	Small	653415	74	2007	MEB	
		12 cells	657411-		2007	MEB	
			660412				

Selected axiophytes: *Carex paniculata*, 6541, 6641, *Chrysosplenium alternifolium*, 653415, 654414, *Ranunculus trichophyllus*, 658411, 659412.

Other axiophytes: Callitriche hamulata, Carex acutiformis, Geum rivale, Iris pseudacorus, Valeriana officinalis

16. Eden Water, 6640, Habitat fragmentary

Canalised burn

S	Rare or scarce species	Popul ⁿ	GR-NT	10m	Date	Rec ^{der}	Comment
	Sparganium emersum	Large	661400	86	2007	MEB	
		Modest	661401	82	2007	MEB	
			661403		1987	MEB	
		Large	662407	66	2007	MEB	

Other axiophytes: Callitriche hamulata, Ranunculus aquatilis, Valeriana officinalis

17. Gordon Common, now Gordon Community Woodland, section south of old railway, 6543, 6544, 6643, 6644, Habitat moderately good ♥

Mixed woodland on site of former lowland heath and burnsides. The planting and associated drainage has destroyed much of the botanical interest but *Genista anglica* has prospered

S	Rare or scarce species	Popul ⁿ	GR-NT	10m	Date	Rec ^{der}	Comment
	Botrychium lunaria	Three	663439	63	2005	DGL	
	Genista anglica	Few	658441	91	2007	MEB	
		4 cells	659436		2007	MEB	
		8 cells	659437		2007	MEB	
		11 cells	659438		2007	MEB	
		6 cells	659439		2007	MEB	
		One	661436	92	2007	MEB	
		4 cells	661438		2007	MEB	
			662439	35	2002	DGL	
	Montia fontana subsp.	Small	662437	74	2005	MEB,	In rut on track
	variabilis					DGL	
	Ophioglossum	30x30m	662440	29	2005	MEB,	
	vulgatum					DGL	
	-		662441	00	2005	MEB,	
						DGL	

Selected axiophytes: *Berula erecta*, 6543, *Carex paniculata*, 658438, 658440, *Chrysosplenium alternifolium*, 6543, 6644, *Hydrocotyle vulgaris*, 6644, *[Juniperus communis subsp. communis*], 6644, planted, [*Populus tremula*], 6644, planted, [*Salix pentandra*], 6644, planted, *Salix repens*, 661438, *Saxifraga granulata*, 659435, *Viola lutea*, 6644, 658436

Other axiophytes: Ajuga reptans, Brachypodium sylvaticum, Callitriche hamulata, Carex acutiformis, Carex hostiana, Iris pseudacorus, Isolepis setacea, Luzula pilosa, Potentilla palustris, Valeriana officinalis

Intrusive neophytes: Rhododendron ponticum

18. Gordon Common, now Gordon Community Woodland, section at and north of old railway, 6544, 6644, Habitat moderately good ♥

Mixed woodland on site of former lowland heath and burnsides, track of old railway. The planting and associated drainage has destroyed much of the botanical interest but *Genista anglica* has prospered

S	Rare or scarce species	Popul ⁿ	GR-NT	10m	Date	Rec ^{der}	Comment
	Genista anglica	Four	658441	69, 77	2007	MEB	
		Several	658442	62, 74	2007	MEB	
		Several	659442	29	2007	MEB	
		10 cells	660442		2007	MEB	
		Several	661445	74, 85	2007	MEB	
		3 cells	662445		2007	MEB	

Sagina apetala subsp. apetala		661447	35	2007	MEB	
Sparganium emersum		660447		1988	MEB	Probably lost by 2007
Spergularia rubra	Few	661447	34, 63	2007	MEB	Sandy roadside
	Modest	666444	32	2007	MEB	Car park and verge
Veronica catenata		660447		1988	MEB	May well have been hybrid
		661443		1988	MEB	May well have been hybrid
Veronica x lackschewitzii		658441	44	2007	MEB	Runnel by railway, partly fertile
	Three	662450	76	2007	MEB	Muddy margin of burn
Vicia sativa subsp. segetalis	Frequent	6644		2005	MEB, DGL	Old railway

Selected axiophytes: Carex curta, 6644, Ranunculus trichophyllus, 658441

Other axiophytes: Achillea ptarmica, Ajuga reptans, Briza media, Callitriche hamulata, Carex acutiformis, Carex caryophyllea, Carex disticha, Carex flacca, Carex hostiana, Carex pulicaris, Conopodium majus, Dactylorhiza maculata, Dactylorhiza purpurella, Erica tetralix, Festuca pratensis, Galium uliginosum, Helictotrichon pubescens, Iris pseudacorus, Linum catharticum, Lychnis flos-cuculi, Potentilla palustris, Senecio aquaticus, Triglochin palustre, Valeriana dioica, Valeriana officinalis, Veronica scutellata

Intrusive neophytes: Rhododendron ponticum, Rosa rugosa

Former rare or scarce species: Potamogeton pusillus, 6543, 1843, G Johnston, Eden Water

19. Meikle Harelaw, 6547, Habitat fragmentary

Ditch through improved grassland

S	Rare or scarce species	Popul ⁿ	GR-NT	10m	Date	Rec ^{der}	Comment
	Catabrosa aquatica		653476	66	2007	MEB	Cattle plodged ditch
			653477	09	2007	MEB	Cattle plodged ditch

20. Hexpathdean, lower section, 6546, Habitat fragmentary

Burnsides and ditches through improved grassland and sandy knowes

S	Rare or scarce species	Popul ⁿ	GR-NT	10m	Date	Rec ^{der}	Comment
	Catabrosa aquatica	Large	654463	56	2007	MEB	Gravel in cleaned ditch
		Large	655465	02	2007	MEB	Gravel in cleaned ditch
		Large	656468	33	2007	MEB	Gravel in cleaned ditch

Other axiophytes: Ajuga reptans, Carex disticha, Geum rivale, Potentilla palustris

21. Hexpathdean, upper section, 6547, 6647, Habitat fragmentary

Burnsides and ditches through improved grassland and sandy knowes

S	Rare or scarce species	Popul ⁿ	GR-NT	10m	Date	Rec ^{der}	Comment
	Catabrosa aquatica		658472	58	2007	MEB	Burn open to cattle
			659473	03, 37	2007	MEB	Burn open to cattle
			660474	62	2007	MEB	Burn open to cattle
			660475	93	2007	MEB	Burn open to cattle
			661474	04	2007	MEB	Burn open to cattle

22. Halliburton, Blackadder Water near, 6648, 6649, 6747, 6748, 6847, 6848, Habitat good ♥♥

Haughs, sandstone banks and scaurs by Blackadder Water

S	Rare or scarce species	Popul ⁿ	GR-NT	10m	Date	Rec ^{der}	Comment
	Montia fontana subsp.		680478		1988	MEB	Oxbow pond
	variabilis						

Selected axiophytes: *Berula erecta*, 6648, 6747, 6847, 6848, *Carex acuta*, 665484, *Geranium sylvaticum*, 6747, 6748, *Helianthemum nummularium*, 6747, 6847, 6848, *Polygala vulgaris*, 682480, *Ranunculus trichophyllus*, 677478

Other axiophytes: Achillea ptarmica, Aira caryophyllea, Ajuga reptans, Alchemilla filicaulis subsp. vestita, Briza media, Carex acutiformis, Carex disticha, Carex flacca, Dactylorhiza fuchsii, Dactylorhiza maculata, Dactylorhiza purpurella, Dryopteris carthusiana, Erica tetralix, Festuca pratensis, Galium uliginosum, Geum rivale, Helictotrichon pratense, Helictotrichon pubescens, Iris pseudacorus, Leontodon hispidus, Linum catharticum, Luzula pilosa, Lychnis flos-cuculi, Potentilla palustris, Rhinanthus minor, Scirpus sylvaticus, Stellaria holostea, Thymus polytrichus, Trifolium medium, Triglochin palustre, Valeriana dioica, Valeriana officinalis

23. Dogden Moss, west section, 6749, 6849 (see also NT65), Habitat outstanding

Raised bog with rand intact

S	Rare or scarce species	Popul ⁿ	GR-NT	10m	Date	Rec ^{der}	Comment
*	Drosera rotundifolia	Large	6749		2007	MEB	Constant across moss, scarce in lagg
*		Large	6849		2007	MEB	Constant across moss, scarce in lagg
*	Trichophorum cespitosum subsp. cespitosum	Small	677493	54	2002	MEB et al	
*	Trichophorum cespitosum nothosubsp. foersteri	Large	6749		2007	MEB	Frequent across moss
*	-	Large	6849		2007	MEB	Frequent across moss
*		One	682499	82	2004	MEB	Proliferous
*		Few	689495	74	2002	MEB et al	Proliferous
*	Vaccinium oxycoccos	10 cells of 100m	6749		2007	MEB	Across all the moss, local in lagg
*		60 cells of 100m	6849		2007	MEB	Across all the moss, local in lagg

Selected axiophytes: Narthecium ossifragum, 6749, 6849

24. Dogden Moss, east section, 6949 (see also NT65), Habitat outstanding ♥♥♥♥♥

Raised bog with rand intact

S	Rare or scarce species	Popul ⁿ	GR-NT	10m	Date	Rec ^{der}	Comment
*	Drosera rotundifolia	Large	6949		2007	MEB	Constant across moss, scarce in lagg
*	Trichophorum cespitosum subsp. cespitosum	Modest	690493	77	2002	MEB et al	
*		Small	691492		2000	MEB	Flush at edge of raised bog
*		Few	691494	88	2007	MEB	
*			692494	54	2005	MEB, MP	Porter
*		Few	692495	30, 32, 34	2007	MEB	
*		Modest	693496	87, 88	2007	MEB	Flush on raised bog
*	Trichophorum cespitosum nothosubsp. foersteri	Large	6949		2007	MEB	Frequent across moss
*	Vaccinium oxycoccos	24 cells of 100m	6949		2007	MEB	Across all the moss, local in lagg

Selected axiophytes: Narthecium ossifragum, 6949

Other axiophytes: Dryopteris carthusiana, Erica tetralix

25. Hareheugh Craigs (part NT63), 6839, 6840, 6940, Habitat excellent ♥♥♥♥

Grassland on intrusive rocks, an outcrop of the Kelso traps

S	Rare or scarce species	Popul ⁿ	GR-NT	10m	Date	Rec ^{der}	Comment
	Botrychium lunaria	Three	687401		1991	DGL	Probably lost by 2007
	Carex muricata subsp. lamprocarpa	4 cells	688399		2007	MEB	Good colony
	lamprocarpa		687400	91	2007	MEB	
		5 cells	688400	71		MEB	
	Catabrosa aquatica	5 00115	686401			MEB	Cattle trampled mud
	Cuidorosa aquanca		687401			MEB	Cattle trampled mud
			688401			MEB	Cattle trampled mud
			689400	90	2007		Spring
			689401	10	2007		Spring
	Cerastium		688399	60, 81	2007	MEB	Spring
	semidecandrum		000077	00,01			
			689399	58, 71	2007	MEB	
			689400		1991	MEB	Near mediaeval farmstead.
	Dianthus deltoides	13 cells	687399		2007		Fine colony on craig and talus slope
			688398	69	2007	MEB	
		25 cells	688399		2007		
		7 cells	689399		2007		
		Few	687400	70, 92	2007		
		9 cells	688400	,	2007		
		Few	688401	91		MEB	
	Filago minima	4 cells	687399	-		MEB	Good colony in 2007, few in 2008
	Geranium columbinum	30-50	688399	92		MEB	
	Montia fontana subsp.	plants Large	686399	94	2006	MEB	Colony in wheel ruts near entrance, none in 2007
	chondrosperma	Small	690400	14	2007	MEB	
	Myosotis ramosissima	4 cells	690400	14	2007		Low slope
	Ranunculus auricomus	8x1m	687400	73		MEB	Foot of crag
	Kununculus auricomus	Small	688401	52		MEB	By whins
	Rosa pimpinellifolia	Sman	688399	14		MEB	In rock cleft
	Scleranthus annuus		685398	58		MEB	Track to craigs, none in 2008
	scieraninus annuus	7 cells	686399	30		MEB	Track to craigs, none in 2008
		6 cells	687399			MEB	Drought-prone rocks
		4 cells	688399			MEB	Drought-prone rocks
		Five	687400	00		MEB	
		TIVE	688401	00		MEB	
		Ten	690400	06		MEB	
	Tuifolium stuistum	1011	688399	68		MEB	Good colony
	Trifolium striatum Viola arvensis x lutea	100's	688399	44, 81		MEB	Good colony Plentiful 2007 in gully, few 2008
	viola arvensis x lutea	100 8	689400	44, 01		MEB	May relate to colonies in NT63, just a few metres away
	Viola canina	Few	687399	73, 93	2007	MEB	
		One	688401	15, 75		MEB	Large plant
	Viola x intersita	Few	687399	55, 74		MEB	Large plan
		Few	688399	16, 19		MEB	
		Six	687400	10, 19		MEB	
		DIA	688400	20		MEB	Large plant

Selected axiophytes: *Helianthemum nummularium*, 688399, 6840, *Hieracium spp*. 6840, *Polygala vulgaris*, 687399, *Saxifraga granulata*, 689399, 6840, 690400, *Stellaria pallida*, 687399, 688399, 688400, 688401, 689401, *Viola lutea*, 688399, 689399, 688401, 688402

Other axiophytes: Adoxa moschatellina, Aira caryophyllea, Ajuga reptans, Alchemilla filicaulis subsp. vestita, Anemone nemorosa, Carex caryophyllea, Conopodium majus, Helictotrichon pratense, Koeleria macrantha, Mercurialis perennis, Stellaria holostea, Thymus polytrichus, Vulpia bromoides

26. Hareheugh Craigs, craig near (part NT63), 6939, 6940, Habitat good ♥♥

Grassland on intrusive rocks, an outcrop of the Kelso traps

S	Rare or scarce species	Popul ⁿ	GR-NT	10m	Date	Rec ^{der}	Comment
	Cerastium		693399	11, 67	2007	MEB	
	semidecandrum						
	Scabiosa columbaria	Two	693399	58	2007	MEB	At base of craig
	Scleranthus annuus		693399	11	2007	MEB	

Selected axiophytes: Anthyllis vulneraria, 693400, Helianthemum nummularium, 693399, 693400, Stellaria pallida, 693399, Viola lutea, 696402

Other axiophytes: Aira caryophyllea, Koeleria macrantha, Vulpia bromoides

27. Gore Bridge, Middlemoor, 6842, 6843, 6942, Habitat fragmentary

Plantation and wetland with old drove road

S	Rare or scarce species	Popul ⁿ	GR-NT	10m	Date	Rec ^{der}	Comment
	[Malva moschata]	One	694424	94	2003	MEB,	Middlemoor Plantation, dumped
						PFB	
	Mentha arvensis	Large	699423	12	2003	MEB	Wet field
	Potamogeton pusillus		6842		2003	MEB,	Pond
						JW	

Selected axiophytes: *Carex curta*, 6843, *Ceratocapnos claviculata*, 682439, 697424, *Hydrocotyle vulgaris*, 686430, 686434

Other axiophytes: Achillea ptarmica, Ajuga reptans, Alchemilla filicaulis subsp. vestita, Briza media, Carex acutiformis, Carex disticha, Carex flacca, Conopodium majus, Dactylorhiza purpurella, Erica tetralix, Festuca pratensis, Galium uliginosum, Geum rivale, Helictotrichon pratense, Helictotrichon pubescens, Iris pseudacorus, Isolepis setacea, Lychnis flos-cuculi, Potentilla palustris, Ranunculus aquatilis, Thymus polytrichus, Trifolium medium, Triglochin palustre, Valeriana dioica, Valeriana officinalis, Veronica scutellata

Former rare or scarce species: *Cryptogramma crispa*, 695424, 1987, MEB, ancient wall, probably lost by 2003, *Eleogiton fluitans*, 6842, 1875, J Hardy, ditches in Falside Hill Bog, *Potamogeton alpinus*, 6842, 1843, G Johnston, Eden Water and ditches near

28. Bellitaw Craigs, 6943, Habitat fragmentary

Grassland on intrusive rocks, a tiny outcrop of the Kelso traps, part damaged by quarrying and intensive grazing, part damaged by tree planting

S	Rare or scarce species	Popul ⁿ	GR-NT	10m	Date	Rec ^{der}	Comment
	Cerastium		695435		1987	MEB	Probably lost by 2008
	semidecandrum						
	Scleranthus annuus	Four	694433	66, 68	2008	MEB	Extreme east end of craig
	Vicia lathyroides		695435		1987	MEB	Probably lost by 2008

Selected axiophytes: Ceratocapnos claviculata, 694424

Other axiophytes: Helictotrichon pratense, Koeleria macrantha, Thymus polytrichus

29. Hume Craigs, west section, 6941, Habitat good ♥♥

Grassland on intrusive rocks, an outcrop of the Kelso traps

S	Rare or scarce species	Popul ⁿ	GR-NT	10m	Date	Rec ^{der}	Comment
	Montia fontana subsp.		699416	88	2007	MEB	
	chondrosperma						

Selected axiophytes: *Stellaria pallida*, 699416, *Viola lutea*, 698417

Other axiophytes: Carex caryophyllea, Koeleria macrantha, Thymus polytrichus

30. Rumbleton Burn (part NT74), 6945, 7045, Habitat good in part ♥♥

Wet meadow and heath, old railway

S	Rare or scarce species	Popul ⁿ	GR-NT	10m	Date	Rec ^{der}	Comment
	Catabrosa aquatica	Small	703454	79	2007	MEB	Sandy runnel
	Dactylorhiza incarnata	Small	699454		1988	MEB	
		Six	699455		2000	MEB	
		Small	700454	22	2007	MEB	
	Erodium cicutarium	One	705455	10	2007	MEB	On disused railway
	Spergularia rubra	Small	7045		1998	DW	Wood [presumably disused railway]

Selected axiophytes: *Carex curta*, 689460, *Carex paniculata*, 702457, 703457, *Menyanthes trifoliata*, 699455,700454, *Pinguicula vulgaris*, 699454, *Saxifraga granulata*, 702455, *Viola lutea*, 701455

Other axiophytes: Alchemilla filicaulis subsp. vestita, Anemone nemorosa, Briza media, Carex disticha, Carex flacca, Carex pulicaris, Crepis paludosa, Conopodium majus, Dactylorhiza fuchsii, Dactylorhiza maculata, Dactylorhiza purpurella, Galium uliginosum, Geum rivale, Iris pseudacorus, Leontodon hispidus, Lychnis flos-cuculi, Potentilla palustris, Triglochin palustre, Valeriana dioica

Former rare or scarce species: *Apium inundatum*, 7045, 1838, H G C Clarke, *Coeloglossum viride*, 7045, 1838, H G C Clarke, *Genista anglica*, 707450, 1927, J R Simpson, Greenlaw Golf Course, *Hippuris vulgaris*, 6945, 1853, G Johnston, *Listera ovata*, 6945, 1838, H G C Clarke

31. Greenlaw Dean, main section, 6946, 6947, 6948, Habitat fine ♥♥♥

Haughs, sandstone banks and scaurs by Blackadder Water

S	Rare or scarce species	Popul ⁿ	GR-NT	10m	Date	Rec ^{der}	Comment
	Blysmus compressus	Large	692474	60	2000	MEB	
		Large	695470	14, 23	2000	MEB	
	Catabrosa aquatica	Few	692475	13	2002	MEB et al	New pond, recent colonist
	Dactylorhiza incarnata subsp. incarnata	28	691475	67, 95	2000		Flush, damaged by pond construction, colony reduced
			693475		1987	MEB	
	Lemna trisulca		691475	90	2000	MEB	In ox-bow

Selected axiophytes: *Berula erecta*, 6946, 6947, 6948, *Geranium sylvaticum*, 6946, *Helianthemum nummularium*, 6946, 6947, *Hieracium spp*, 6947, *Polygala vulgaris*, 698469, *Ranunculus trichophyllus*, 6947, *Saxifraga granulata*, 699467

Other axiophytes: Alchemilla filicaulis subsp. vestita, Briza media, Callitriche hamulata, Carex disticha, Carex flacca, Conopodium majus, Crepis paludosa, Dactylorhiza purpurella, Dryopteris carthusiana, Festuca pratensis, Geum rivale, Helictotrichon pratense, Iris pseudacorus, Leontodon hispidus, Linum catharticum, Luzula pilosa, Ranunculus aquatilis, Ranunculus bulbosus, Stellaria holostea, Thymus polytrichus, Trifolium medium Former rare or scarce species: Lythrum portula, 6946, 1843, F Douglas, Ranunculus circinatus, 6947, 1969, AGL

32. Fangrist Burn, 6948, 6949, Habitat excellent ♥♥♥♥

Flushes and burnsides

S	Rare or scarce species	Popul ⁿ	GR-NT	10m	Date	Rec ^{der}	Comment
	Blysmus compressus	Small	693482	92	2000	MEB	
		Small	695482	08	2000	MEB	
		Large	697483	79	2002	MEB	Away from burn
						et al	-
		Large	697486	71	2000	MEB	
		Large	698486	09	2000	MEB	
		Large	698487	14	2000	MEB	
*			698488	93	2000	MEB	
*		Modest	698493	29	2000	MEB	
*		Modest	698495	99	2002	MEB	
*			699495	33, 56	2000	MEB	
*		Modest	699496	76, 78	2000	MEB	
*	Carex dioica		699496		1987	MEB, PFB	Probably lost by 2002
	Dactylorhiza incarnata subsp. pulchella	One	694482	56, 67	2000	MEB	
*	Eleocharis quinqueflora		698495	99	2002	MEB	
*	Eriophorum latifolium		698495	99	2002	MEB	
*	Euphrasia scottica	Modest	698495	99	2002	MEB	
	Potamogeton pusillus		693480	07	2000	MEB	In ox-bow
*	Selaginella	Very few	698495	99	2002	MEB	By fence post
	selaginoides	-					
	Veronica catenata		698486		1988	MEB	Could have been hybrid

Selected axiophytes: Berula erecta, 6949, Geranium sylvaticum, 698487, Helianthemum nummularium, 6949, Parnassia palustris, 698495, 699496, Pedicularis palustris, 6949, Pinguicula vulgaris, 698495, Viola lutea, 696499

Other axiophytes: Achillea ptarmica, Alchemilla filicaulis subsp. vestita, Briza media, Carex disticha, Carex flacca, Carex hostiana, Carex pulicaris, Carex viridula subsp. brachyrrhyncha, Dactylorhiza maculata, Dryopteris carthusiana, Galium uliginosum, Geum rivale, Helictotrichon pubescens, Iris pseudacorus, Isolepis setacea, Leontodon hispidus, Linum catharticum, Lychnis flos-cuculi, Oreopteris limbosperma, Phyllitis scolopendrium, Potentilla palustris, Thymus polytrichus, Valeriana dioica, Veronica scutellata

33. Sundry arable habitats NT64, Habitat fragmentary

S	Rare or scarce species	Popul ⁿ	GR-NT	10m	Date	Rec ^{der}	Comment
	Chrysanthemum segetum	Large	645427		1991	COB	Gordon, near, probably lost by 2007
	Fumaria bastardii		626426		2007	LWG	Gordon Moss, near
	Fumaria densiflora		626426		2007	LWG	Gordon Moss, near
	Fumaria officinalis subsp. wirtgenii	Few	628431		2007	MEB	Gordon Moss, near, setaside strip
			635428		2007	MEB et al	Gordon Moss, near
			651446		2008	LWG	Greenknowe, near
	Fumaria purpurea	One	636429		2006	LWG	Gordon Moss, near, road verge
			675400		1999	MEB	Lurgie Craigs, near
		One	675442		2005	LWG	East Gordon, setaside
		Four	675443		2005	LWG	East Gordon, setaside
	Geranium pusillum		614428		2006	LWG	Huntlywood
	Papaver dubium subsp. lecoqii	One	628431		2007	MEB	Gordon Moss, near, setaside strip
			635428		2007	MEB et al	Gordon Moss, near
	Persicaria lapathifolia		6343		2007	LWG	Gordon Moss, near, field margin
		Few	657413	02	2007	MEB	Hareford Bridge
	Vicia sativa subsp. segetalis		6343		2007	LWG	Gordon Moss, near, field margin
	Viola tricolor subsp. tricolor	Few	6343		2007	LWG	Gordon Moss, near, field margin
3 3	[Centaurea cyanus]		661434		2007	MEB	Gordon Common, paddock near, sown
3 3	[Chrysanthemum segetum]		661434		2007	MEB	Gordon Common, paddock near, sown

Selected axiophytes: *Erysimum cheiranthoides*, 614424, Huntlywood, 614428, Huntlywood, 678441, East Gordon, *Galeopsis speciosa*, 6040, 6044, 6048, 6140, 6141, 6142, 6243, 6245, 6248, 6249, 6340, 6342, 6343, 6349, 6440, 6441, 6442, 6443, 6541, 6542, 6641, 6643, 6644, 6744, 6842, *Lamium amplexicaule*, 609413, Fans, 627436, Upper Huntlywood, 628431, Huntlywood, 630430, Huntlywood, 632427, Huntlywood, 672445, East Gordon, *Lamium confertum*, 6140, 6141, 6142, 6243, 6249, 6443, 6445, 6644, 6744, 6846, *Lamium hybridum*, 630430, Gordon, Huntlywood Farm, 632427, Gordon, Huntlywood South, 634499, Kelmscott, *Sinapis alba*, 627436, Upper Huntlywood, 628435, Nether Huntlywood, 654415, Hareford Burn, east of Hareford Bridge, 672445, East Gordon

Former rare or scarce species: *Centaurea cyanus*, 6442, 1894, G Gunn, *Chrysanthemum segetum*, 6441, 1964, DGL, Lightfield, cornfield near, *Mentha arvensis*, 6443, 1958, I McWhan, *Persicaria lapathifolia*, 6442, 1913, W B Boyd, Gordon, near

S	Rare or scarce species	Popul ⁿ	GR-NT	10m	Date	Rec ^{der}	Comment
	Catabrosa aquatica		621487		1987	MEB	Howlet's Ha', east of, probably lost by 2003
			628488		2003	LWG	Kelmscott
		Small	662450	85	2007	MEB	Macks Mill, near, muddy edge of burn
	[Centaurea scabiosa]		699462		2006	JTM	Mercer, Greenlawdean, sown wildflower meadow
	[Chelidonium majus]		644430	95	2007	MEB	Gordon, double-flowered, probably originally planted
	[Cirsium heterophyllum		632499		1987	MEB	Westertown, probably lost by 2007
	[Echium vulgare]		667444		2007	LWG	Gordon Common, road end near, dumped
	[Euonymus europaeus]		622496		2003	LWG	Howlet's Ha, probably planted
	[Galium mollugo]		613426		2003	LWG	Huntlywood, road near, probable introduction
			684433		1987	MEB	Middlethird, east of, probably lost by 2003
	[Geranium lucidum]	Small	639427	56	2006	MEB	Greenknowe Tower, wall
			647431	69	2007	MEB	Gordon, outside old factory
	Lythrum portula		689460		1997	JJD	Day, Rumbleton, near
	Ranunculus peltatus		689460		1997	JJD	Day, Rumbleton, near
	[Rosa pimpinellifolia]		682448	94	2007	MEB	Rumbletonlaw, below, probable hybrid, planted
	Sherardia arvensis	Patch	651437	18	2007	MEB	Gordon, old quarry near, fishermen's car park
	Spergularia rubra		672445	21	2007	LWG	Gordon Common, old railway near
			673445	56	2007	MEB	Rumbletonlaw, old railway below
		Few	696448	53	2007	MEB	Road verge, A6105
	Ulex gallii	One	683437		2003	MEB, PFB	Middlethird Moor Wood, others recently lost to snowplough
	[Viburnum opulus]		622496		2003	LWG	Howlet's Ha, probably planted

Selected axiophytes: *Viola lutea*, 649436, Gordon, knowe at old quarry and station yard, 682448, East Gordon, by old railway

Former rare or scarce species: [*Chelidonium majus*], 6342, 1842, G Darling, Greenknowe Tower, *Euphrasia rostkoviana*, 6342, 1907, G C Druce, Gordon, near, *Hypericum humifusum*, 6443, 1894, G Gunn, Gordon, near, *Listera ovata*, 6545, 1880, W Stobbs, Fawside, near, *Lycopodium clavatum*, 6443, 1880, W Stobbs, Gordon Manse, in a plantation, [*Rosa micrantha*], 6245, 1880, A Brotherston, Skinlaws Toll, near, *Sedum villosum*, 6844, 1843, G Johnston, Lightfield and Greenlaw, between, *Sparganium emersum*, 6345, 1853, F Douglas, Greenknowe, near

NT65 Longformacus (resurveyed 2008)

Hectad Description

Overview

All of the hectad NT65 is in Berwickshire. It lies between 187m by the Dye Water at Longformacus and 470m on Blythe Edge. While the Upper Old Red Sandstone underlies a strip at the east and south edges of the hectad, there is little productive farmland and the in-by fields are mainly used as grass in conjunction with more extensive sheep farming, though there is a large cattle enterprise at Flass. Acid Silurian rocks underlie the rest of the hectad, except for the intrusive rocks at the Dirringtons, two hills standing apart from the Lammermuirs. Much of the Dye Water catchment is open grouse moor as is the Watch Water catchment above the Watch Water reservoir. South of Twin Law at 447m is Harecleugh Forest, a large conifer plantation, and nearby the Boondreigh Burn marks the head of the catchment of the Leader Water. The highest summit is Meikle Law at 468m to the north of the Dye Water but the upper slopes Blythe Edge to the south just exceed it.

Longformacus has diverse habitats with burnside woodland and the policies of Longformacus House as well as the ruderal habitats of the village itself. There are few arable fields in the hectad but the recent development of Horseupcleugh as a shooting estate has led to the introduction of annually-cultivated game strips or longer-term sowings. New ponds have been dug there and elsewhere.

Access is available to the upper Dye Water from Byrecleugh and to the upper Watch Water from the reservoir. The Southern Upland Way crosses the hectad from Twin Law to Longformacus.

Habitats

The **heather moorland** is almost exclusively managed by muirburn optimised to the grouseshooting interests. This is not a happy outcome from a botanical viewpoint as it leaves very uniform species-poor communities. While the moors can never have been at all species-rich it is the peatland communities that have suffered most. The Lammermuir peats are mostly very thin and active *Sphagnum* has now been wholly destroyed over much of the area by centuries of muirburn. Species that have suffered include *Erica tetralix*, *Eriophorum vaginatum*, *Empetrum nigrum* and *Vaccinium myrtillus*. Species of the drier slopes have continued to prosper, especially *Erica cinerea* which is locally abundant. *Vaccinium vitis-idaea* is extraordinarily scarce. It is only on Dirrington Great Law that this species is plentiful: elsewhere there is one good colony near Byrecleugh and a few tiny patches on steep burnside banks with *Sphagnum*. These patches of *Sphagnum* are also the haunt of *Listera cordata* known in Green Cleugh and in two places up the Watch Water. *Genista anglica* occurs in small quantity on Dirrington Great Law but there is a better colony at Bog Park near Bedshiel where a rather wet area of moor with much *Erica tetralix* escapes frequent burning.

The botanical interest of the Dye Water cleughs is concentrated in the few slightly base-rich flushes. Green Cleugh has excellent colonies of *Sedum villosum* while Brock's Cleugh has *Eleocharis quinqueflora* and *Euphrasia scottica*, Stot Cleugh *Selaginella selaginoides* with *Parnassia palustris* and Hall Burn *Sagina nodosa*. The upper Watch Water has *Euphrasia scottica* in Easter Grain, an upland population of *Chrysosplenium alternifolium* and two small populations of *Parnassia palustris*. Boondreigh Burn has one good flush with *Carex dioica*, *Eleocharis quinqueflora*, *Euphrasia scottica* and *Pedicularis palustris*. *Euphrasia micrantha* occurs in a few places on dry acid banks with sparse *Calluna* as at Heron Scar by the Dye Water where it grows with *Populus tremula*. *Epilobium brunnescens* is now widespread in the hill cleughs.

Lycopodium clavatum is almost absent from the moorland, with just a few plants near tracks by the Dye Water, but has colonised quite freely on the stony ditch-banks by forestry tracks in Harecleugh Forest where it is accompanied by a little *Diphasiastrum alpinum*.

Grassland communities replace the *Calluna* lower in the Dye and Watch Water valleys and there are some excellent examples of communities that favour skeletal soils. Nuns' Bank below Trottingshaws carries fine populations of *Helianthemum nummularium* and this community is repeated by the Wester Burn at Horseupcleugh and down the Dye to Wrunklaw. On banks above the Wester Burn there are several colonies of *Vicia orobus*, at its sole surviving Berwickshire station, and one of *Antennaria dioica*. *Gymnadenia conopsea* is present but rare. Other well-represented species of interest are *Aira caryophyllea* and *Carex caryophyllea* while *Rosa pimpinellifolia* occurs on rock ledges above Wrunklaw. Similar grasslands are found near the Watch Water between Rathburne and the reservoir, again with *Antennaria dioica* and *Rosa pimpinellifolia*. *Euphrasia spp*, particularly *E. confusa*, may be abundant in the acid grasslands at the moorland edge. There is a colony of *Viola lutea* on Greenlaw Kaims.

Ancient woodland is rare in the hectad, with the Dye Water burnsides the best example. The trees present include much birch and alder with some oak, elm and ash as well as introduced species. *Sambucus racemosa* has naturalised rather widely. Former woodland is indicated by an unexpected colony of *Phegopteris connectilis* on a wet bank near Trottingshaw. Between Wrunklaw and Rathburne, *Carex laevigata* occurs in what is, in effect, a wet woodland-edge community while *Salix phylicifolia* is quite frequent by the Dye Water from above Wrunklaw to near Rathburne. *Rubus saxatilis* is found under a rock by a shady pool at Heron's Hole. Hereabouts *Cardamine amara, Equisetum sylvaticum, Gymnocarpion dryopteris, Prunus padus* and *Solidago virgaurea* are more or less frequent. *Cirsium heterophyllum* is present with *Populus tremula* near the foot of Watch Water. *Geranium sylvaticum* is notably plentiful right through to Longformacus with a little *Adoxa moschatellina, Campanula latifolia* and *Ceratocapnos claviculata*. Longformacus strip, to the north of the village, is a beech plantation with old trees and some birch. Here *Pyrola minor* flourishes and a small clump of *Carex muricata subsp. lamprocarpa* survives.

There are several **wetland** habitats additional to the flush communities of the cleughs. The north edge of the raised mire at Dogden Moss falls in the hectad and here the lagg is especially well preserved and *Vaccinium oxycoccus* occurs in peaty areas between the mire proper and the kaims. Just north of the kaims there is a network of small burns and wetland, part drained, indicative of a former glacial lake. Here *Eleocharis quinqueflora* is rare, *Parnassia palustris* moderately widespread and *Salix repens* occasional. The burns themselves have frequent *Veronica x lackschewitzii* with *Berula erecta*, *Callitriche hermaphroditica* and *Ranunculus trichophyllus*. A very different community occurs by the Crook Burn, Dyeshaugh where a bank with a strong spring line has wet areas with *Carex paniculata*, *Cirsium heterophyllum* and a fine colony of *Trollius europaeus*. By the Millknowe Burn northeast of Bedshiel there is a wet field with a large population of *Ophioglossum vulgatum*.

The **open water** of Watch Water Reservoir has much *Littorella uniflora* and *Ranunculus peltatus* while *Lythrum portula* occurs near the boathouse and the charophyte *Nitella flexilis* has been recorded. Grazing is excluded from the banks of the reservoir and here *Salix repens* is rather frequent with *Equisetum sylvaticum*.

Arable weeds are poorly represented in the hectad for want of habitat. *Galeopsis speciosa* is found near Longformacus and Westruther while *Lamium confertum* has been recorded near Watch Water Reservoir. Game crops near Horseupcleugh include *Secale cereale* and *Phalaris arundinacea*.

Neophytes naturalised near Longformacus include *Claytonia sibirica* by the Dye Water, *Scilla lilio-hyacinthus* in several places in the policies of Longformacus House and *Allium paradoxum* in the village. *Veronica polita* occurs as a garden weed at Longformacus and Westruther.

The **roadsides**, especially the B6456, have the usual halophytes, *Atriplex prostrata, Puccinellia distans* and *Spergularia marina*, and also, near Bedshiel, *Juncus ambiguus*.

Index of Sites NT65 Longformacus

GR - NT	Ref	Site	Habitats
6052	1	Boondreigh Burn	Acid burnsides with a single
			base-rich flush
6057, 6058, 6158	2	Dye Water Cleughs	Cleughs with acid and base-rich
			flushes, managed by muirburn
6053, 6153	3	Harecleugh Forest	Commercial conifers with stony
			tracksides
6251	4	Flass Old Wood	Wet birchwood, largely
			destroyed
6257, 6258, 6358,	5	Byrecleugh	Cleughs and burnsides with
6359			heather moor, grassy knowes
			and flushes
6355, 6356, 6455,	6	Watch Water, upper section	Acid burnsides, intensively
6456, 6556			managed by muirburn
6457, 6458, 6558	7	Trottingshaw, Nuns' Bank	Burnsides and rocky banks
6459, 6558, 6559,	8	Horseupcleugh	Burnsides with rocky banks
6658			
6556, 6656	9	Watch Water Reservoir	Reservoir with flushes and un-
			burnt moorland banks
6658, 6757, 6758,	10	Dye Water, Rathburne to	Burnsides with birchwood
6857		Wrunklaw	
6750, 6850	11	Dogden Moss, north edge	Raised bog with rand
6756, 6856	12	Watch Water, Rathburne to Watch	Burnsides, part wooded with
		Water Reservoir	rocky banks
6857, 6858, 6957	13	Longformacus	Burnsides, moorland edge,
			village and mansion house
			policies
6950, 6951	14	Greenlaw Kaims and Burns, west	Glacial kaims, burns and
		section	wetland (former glacial lakes),
			drained in part to leave flushed
			grassland
6954	15	Dirrington Great Law, west section	Heather moor on volcanic
			outcrop, intensively managed by
	1 -		muirburn
6857, 6957	16	Longformacus Strip	Plantation on former moorland-
			edge
6956	17	Dronshiel, west section	Springs and rills, drained
6958, 6959	18	Crook Burn, Dyeshaugh, west	Burnsides with strong spring line
<u> </u>	10	section	
65	19	Sundry	Arable habitats
65	20	Sundry	Sundry habitats

Site Register NT65 Longformacus

1. Boondreigh Burn, 6052, Habitat moderately good in part ♥

Acid burnsides with a single base-rich flush

S	Rare or scarce species	Popul ⁿ	GR-NT	10m	Date	Rec ^{der}	Comment
	Carex dioica	Small	602522		1992	MEB	
	Eleocharis	Modest	601522	68	2000	MEB	
	quinqueflora						
	Euphrasia micrantha	Modest	601522	49	2000	MEB	Deep purple flowers
	Euphrasia scottica		601522	68	2000	MEB	

Selected axiophytes: Carex curta, 605531, Pedicularis palustris, 601522, 602522, Pinguicula vulgaris, 601522

Other axiophytes: Ajuga reptans, Briza media, Carex flacca, Carex hostiana, Carex pulicaris, Carex viridula subsp. brachyrrhyncha, Crepis paludosa, Dryopteris carthusiana, Galium uliginosum, Geum rivale, Potentilla palustris, Triglochin palustre, Veronica scutellata

Former rare or scarce species: Genista anglica, 6052, 1831, J Thomson

2. Dye Water Cleughs, 6057, 6058, 6158, Habitat good in part ♥♥

Cleughs with acid and base-rich flushes, managed by muirburn

S	Rare or scarce species	Popul ⁿ	GR-NT	10m	Date	Rec ^{der}	Comment
	Eleocharis	Small	616586	23	2008	MEB,	Brock's Cleugh, flush
	quinqueflora					LWG	
	Euphrasia micrantha	20m	608587	59, 60	2008	,	Dye Water, steep sandy bank
						LWG	
	Euphrasia scottica	Good	616586	23	2008	· · ·	Brock's Cleugh, flush
						LWG	
	Listera cordata	Three	604573	64	2008	· · ·	Green Cleugh, bank with Sphagnum
						LWG	
			607583		1979		Green Cleugh
	Lycopodium clavatum	One	603584	24	2009		Meikle Law, below, rocky bank
		Three	607584	16, 26	2008		Green Cleugh, below, low mound
						LWG	
		One	608585	08	2009	MEB	Heron Scar, near, old track in
							Calluna
	Sedum villosum	40	604573	05, 58	2008	,	Green Cleugh, flush on slope
						LWG	
		40	605575	60, 85	2008	-	Green Cleugh, watery flush
						LWG	
		10	607581	20	2008	MEB,	Green Cleugh, bryophyte flush
						LWG	
		One	607582	75	2008	MEB,	Green Cleugh, flush
						LWG	

Selected axiophytes: *Pinguicula vulgaris*, 616586, *Populus tremula*, 608587, *Vaccinium vitis-idaea*, 604573, 604574, 609586

Other axiophytes: Alchemilla filicaulis subsp. vestita, Briza media, Callitriche hamulata, Carex caryophyllea, Carex flacca, Carex pulicaris, Carex viridula subsp. brachyrrhyncha, Crepis paludosa, Erica tetralix, Galium uliginosum, Geum rivale, Linum catharticum, Luzula pilosa, Lysimachia nemorum, Oreopteris limbosperma, Thymus polytrichus, Trifolium medium, Triglochin palustre, Veronica scutellata

3. Harecleugh Forest, 6053, 6153, Habitat fragmentary

Commercial conifers with stony tracksides

S	Rare or scarce species	Popul ⁿ	GR-NT	10m	Date	Rec ^{der}	Comment
	Diphasiastrum alpinum	Five	612533	51,	2008	MEB	Stony trackside ditch
				75, 88			
		One	612534		2008	MEB	Stony trackside
	Lycopodium clavatum	Two	609530	46, 88	2008	MEB	Stony trackside
		Three	610531	42	2008	MEB	Stony trackside
		Three	612532	26, 38	2008	MEB	Stony trackside
		25	612533		2008	MEB	Stony trackside
		Three	612534	91	2008	MEB	Stony trackside

4. Flass Old Wood, 6251, Habitat lost

Wet birchwood, largely destroyed

Selected axiophytes: Pedicularis palustris, 606512, Populus tremula 622513, Prunus padus 6051

Former rare or scarce species: *Listera ovata*, 6251, 1885, J Hardy, Flass Old Wood, *Osmunda regalis*, 6251, 1902, Kelly & Shaw

5. Byrecleugh, 6257, 6258, 6358, 6359, Habitat moderately good in part ♥

Cleughs and burnsides with heather moor, grassy knowes and flushes

S	Rare or scarce species	Popul ⁿ	GR-NT	10m	Date	Rec ^{der}	Comment
	Antennaria dioica		6358		1992	SW	Williams
	Euphrasia micrantha	Small	635584	61	2008	MEB	Stot Cleugh, grass in Calluna
		Small	637581	62	2008	MEB	Stot Cleugh, near foot, road verge
							with Calluna
	Euphrasia scottica	Small	634593	47	2008	MEB	Stot Cleugh
	Genista anglica	Small	634586		1989	MEB	Stot Cleugh
	Sagina nodosa	8x4m	624572	06	2008	MEB	Hall Burn, bryophyte flush
	Selaginella	7x5m	631592	39	2008	MEB	Stot Cleugh, bryophyte flush
	selaginoides						

Selected axiophytes: Geranium sylvaticum, 635583, Parnassia palustris, 631592, Pinguicula vulgaris, 632590, Salix repens, 632590, Vaccinium vitis-idaea, 626587, 626588

Other axiophytes: Achillea ptarmica, Ajuga reptans, Briza media, Carex caryophyllea, Carex disticha, Carex flacca, Carex pulicaris, Carex viridula subsp. brachyrrhyncha, Conopodium majus, Crepis paludosa, Dactylorhiza maculata, Erica tetralix, Galium uliginosum, Geum rivale, Isolepis setacea, Leontodon hispidus, Linum catharticum, Luzula pilosa, Lychnis flos-cuculi, Lysimachia nemorum, Oreopteris limbosperma, Potentilla palustris, Thymus polytrichus, Triglochin palustre, Valeriana dioica

Former rare or scarce species: *Platanthera bifolia*, 6258, 1956, H M Brown, *Ulex gallii*, 6358, 1956, H M Brown, *Vicia orobus*, 6258, 1929, J H Craw

6. Watch Water, upper section, 6355, 6356, 6455, 6456, 6556, Habitat moderately good ♥

Acid burnsides, intensively managed by muirburn

S	Rare or scarce species	Popul ⁿ	GR-NT	10m	Date	Rec ^{der}	Comment
	Euphrasia micrantha	Good	648560	87	2008	MEB	With Erica cinerea
		Small	649560	68	2008	MEB	Ledge on bank
	Euphrasia scottica	Modest	640564	94	2008	MEB	Easter Grain, with hybrids
	Listera cordata	14	631559	25, 44	2008	MEB	Bank with Sphagnum
		Two	637557	64	2008	MEB	Bank with Sphagnum
	Lycopodium clavatum	Two	631559	16	2008	MEB	Stony slope
		Five	638557	97	2008	MEB	Bank with Calluna
			645558		1989	MEB	
		Two	647558	29	2008	MEB	
		Four	647559	40, 50	2008	MEB	Stony bank

Selected axiophytes: *Chrysosplenium alternifolium*, 630560, *Geranium* sylvaticum 651562, *Parnassia palustris*, 645558, 651562, *Solidago virgaurea*, 643557, *Vaccinium vitis-idaea*, 636550

Other axiophytes: Achillea ptarmica, Ajuga reptans, Alchemilla filicaulis subsp. vestita, Briza media, Carex caryophyllea, Carex disticha, Carex flacca, Carex hostiana, Carex pulicaris, Carex viridula subsp. brachyrrhyncha, Conopodium majus, Crepis paludosa, Erica tetralix, Galium uliginosum, Geum rivale, Helictotrichon pubescens, Leontodon hispidus, Linum catharticum, Luzula pilosa, Lychnis flos-cuculi, Lysimachia nemorum, Oreopteris limbosperma, Potentilla palustris, Stellaria holostea, Thymus polytrichus, Trifolium medium, Triglochin palustre, Valeriana dioica, Veronica scutellata

Former rare or scarce species: *Eleocharis quinqueflora*, 652561, 1989, MEB, *Selaginella selaginoides*, 651562, 1989, MEB

7. Trottingshaw, Nuns' Bank, 6457, 6458, 6558, Habitat moderately good ♥ Burnsides and rocky banks

S	Rare or scarce species	Popul ⁿ	GR-NT	10m	Date	Rec ^{der}	Comment
	Phegopteris connectilis	Small	646578	95	2008	MEB,	Carle, wet bank
						IC	

Selected axiophytes: *Equisetum sylvaticum*, 651580, *Helianthemum nummularium*, very frequent and fine on Nuns' Bank 656581, 658580

Other axiophytes: Aira caryophyllea, Carex caryophyllea, Carex disticha, Conopodium majus, Galium uliginosum, Geum rivale, Leontodon hispidus, Linum catharticum, Luzula pilosa, Oreopteris limbosperma, Stellaria holostea, Thymus polytrichus, Trifolium medium

Intrusive neophytes: Rhododendron ponticum, policies

Former rare or scarce species: *Diphasiastrum alpinum*, 6458, 1956, H M Brown, *Drosera rotundifolia*, 6458, 1965, AGL, *Euphrasia micrantha*, 6458, 1965, AGL, *Genista anglica*, 6457, 1967, E O Pate, *Gentianella campestris*, 6458, 1956, H M Brown, *Vicia orobus*, 6458, 1907, A M Brown

8. Horseupcleugh, 6459, 6558, 6559, 6658, Habitat fine ♥♥♥

Burnsides with rocky banks

S	Rare or scarce species	Popul ⁿ	GR-NT	10m	Date	Rec ^{der}	Comment
	Antennaria dioica	Good	653590	65, 75, 76	2008	MEB, IC	Carle, Wester Burn, with Erica cinerea
	Gymnadenia conopsea	One	661585	03	2008	MEB, PFB	Wester Burn, dry bank
	Rosa pimpinellifolia	Good	668583	13	2008	MEB, LWG	Rocky burnside
	Salix phylicifolia	One	668583	13	2008	MEB, LWG	
		One	668584		1989	MEB	
	Vicia orobus	Large	657587	20,30	2008	MEB, PFB	Wester Burn, with Helianthemum
		Three	659586	61	2008	MEB	Wester Burn
		One	659586		2008	MEB, PFB	Wester Burn, dry bank
		Six	660585		2008	MEB	Wester Burn
		Three	661585		2008	MEB, PFB	Wester Burn
		Six	663582		2008	MEB, IC	Carle, Nuns' Bank, east of
		12	664582		2008	MEB, IC	Carle, Nuns' Bank, east of
		One	669584	60	2008	MEB, LWG	Wrunklaw, near, bank below Calluna

Selected axiophytes: Helianthemum nummularium, very frequent and fine 660586, 662585

Other axiophytes: Aira caryophyllea, Anemone nemorosa, Briza media, Callitriche hamulata, Carex caryophyllea, Carex hostiana, Conopodium majus, Dactylorhiza maculata, Geum rivale, Helictotrichon pubescens, Linum catharticum, Lychnis flos-cuculi, Thymus polytrichus, Trifolium medium

Former rare or scarce species: *Genista anglica*, 6658, 1968, E O Pate, *Gentianella campestris*, 6658, 1968, E O Pate, *Lycopodium clavatum*, 663581, 1989, MEB, *Persicaria lapathifolia*, 6658, 1966, E O Pate, *Platanthera bifolia*, 6658, 1966, E O Pate, *Sagina nodosa*, 6559, 1966, Easter Burn, E O Pate, *Sedum villosum*, 6459, 1963, E O Pate, *Vicia orobus*, 664584, 1989, MEB

9. Watch Water Reservoir, 6556, 6656, Habitat moderately good ♥

Reservoir with flushes and un-burnt moorland banks

S	Rare or scarce species	Popul ⁿ	GR-NT	10m	Date	Rec ^{der}	Comment
	Littorella uniflora	Large	6656		2008	MEB	At intervals on sandy/gravel shore
	Lythrum portula	Few	661566	89	2008	MEB	Near boat stage
	Ranunculus peltatus	Large	658562		2008	MEB	Mouth of burn
		Good	661566		2008	MEB	
		Large	664560		2008	MEB	Mouth of burn

Charophytes: Nitella flexilis, 6656, 1979, Anon, det. J A Moore, herb BM

Selected axiophytes: *Equisetum sylvaticum*, 663561, *Geranium sylvaticum*, 653562, *Pinguicula vulgaris*, 651562, *Ranunculus trichophyllus*, 653563, *Salix repens*, 652562, 659562, 661562, *Solidago virgaurea*, 6556, *Vaccinium vitis-idaea*, 653562

Other axiophytes: Anemone nemorosa, Callitriche hamulata, Carex disticha, Carex flacca, Carex pulicaris, Crepis paludosa, Dactylorhiza maculata, Iris pseudacorus, Potentilla palustris, Rhinanthus minor, Stellaria holostea, Trifolium medium

10. Dye Water, Rathburne to Wrunklaw, 6658, 6757, 6758, 6857, Habitat moderately good in part ♥

Burnsides with birchwood

S	Rare or scarce species	Popul ⁿ	GR-NT	10m	Date	Rec ^{der}	Comment
	Carex laevigata	Good	673583	32	2008	MEB, LWG	Flushed area
	Rubus saxatilis	2x0.3m	681571	49	2008	MEB, LWG	Heron's Hole, under rock by shady pool
	Salix phylicifolia	One	670581	48	2008	MEB, LWG	Dye Water
		One	673579	96	2008	MEB, LWG	Dye Water, islet
		Two	678577		2008	MEB, LWG	Dye Water

Charophytes: Nitella flexilis/opaca agg., 671583, 1989, MEB, Wrunklaw, below, only male plants seen

Selected axiophytes: Ceratocapnos claviculata, 672583, Equisetum sylvaticum, 681571, Geranium sylvaticum, 6757, 6758, Gymnocarpium dryopteris, 679577, 680572, 680576, 681571, 685571, Helianthemum nummularium, 669583, 673581, 681578, Prunus padus, 670582, 683576, Solidago virgaurea, 687571

Other axiophytes: Ajuga reptans, Anemone nemorosa, Brachypodium sylvaticum, Callitriche hamulata, Cardamine amara, Carex caryophyllea, Carex disticha, Carex flacca, Conopodium majus, Crepis paludosa, Geum rivale, Hyacinthoides non-scripta, Luzula pilosa, Lysimachia nemorum, Mercurialis perennis, Oreopteris limbosperma, Potentilla palustris, Quercus petraea, Stellaria holostea, Thymus polytrichus, Trifolium medium, Valeriana officinalis

Former rare or scarce species: *Crepis mollis*, 6857, 1882, J Farquharson, *Diphasiastrum alpinum*, 6758, 1956, H M Brown, *Gentianella campestris*, 6757, 1834, G Johnston, *Ophioglossum vulgatum*, 6758, 1931, A A Falconer

11. Dogden Moss, north edge, 6750, 6850, Habitat outstanding

Raised bog with rand

S	Rare or scarce species	Popul ⁿ	GR-NT	10m	Date	Rec ^{der}	Comment
*	Drosera rotundifolia		6850		2008	JM et al	Muscott
*	Trichophorum cespitosum nothosubsp. foersteri	Frequent	6850		2008	MEB et al	On moss
*	Vaccinium oxycoccos	Small	677500		2007	MEB	Lagg
*		Frequent	6850		2007	MEB	Lagg

Selected axiophytes: Carex curta, 684503, Narthecium ossifragum, 6850

Other axiophytes: Dryopteris carthusiana, Erica tetralix, Geum rivale

12. Watch Water, Rathburne to Watch Water Reservoir, 6756, 6856, Habitat good in part ♥♥

Burnsides, part wooded with rocky banks

S	Rare or scarce species	Popul ⁿ	GR-NT	10m	Date	Rec ^{der}	Comment
	Antennaria dioica	60x30m	673568		2008	MEB	Stony bank
	Cirsium heterophyllum	Good	682565	38	2008	MEB	Wet wood edge
	Rosa pimpinellifolia	Two	680565		2008	MEB	Rock face

Selected axiophytes: *Geranium sylvaticum*, 6856, *Helianthemum nummularium*, 670569, 674568, *Populus tremula*, 683567, *Prunus padus*, 682565, 684568, *Solidago virgaurea*, 672567, 680565

Other axiophytes: Adoxa moschatellina, Ajuga reptans, Alchemilla filicaulis subsp. vestita, Anemone nemorosa, Cardamine amara, Carex caryophyllea, Carex disticha, Carex flacca, Conopodium majus, Crepis paludosa, Dactylorhiza purpurella, Erica tetralix, Galium uliginosum, Geum rivale, Luzula pilosa, Lysimachia nemorum, Mercurialis perennis, Oreopteris limbosperma, Stellaria holostea, Thymus polytrichus, Valeriana officinalis

Intrusive neophytes: Rhododendron ponticum

13. Longformacus, 6857, 6858, 6957, Habitat fragmentary

Burnsides, moorland edge, village and mansion house policies

S	Rare or scarce species	Popul ⁿ	GR-NT	10m	Date	Rec ^{der}	Comment
	[Veronica polita]		692573		1989	MEB	Garden
			693573		1986	MEB	Garden

Selected axiophytes: *Campanula latifolia*, 687571, *Ceratocapnos claviculata*, 680576, [*Cystopteris fragilis*], 692572, village wall, *Equisetum sylvaticum*, 688580, *Geranium sylvaticum*, frequent and rather fine, *Prunus padus*, 6957, *Solidago virgaurea*, 689571

Intrusive neophytes: Doronicum pardalianches, Hyacinthoides x massartiana, Rhododendron ponticum, Sedum album, Symphoricarpos albus

Other axiophytes: Achillea ptarmica, Adoxa moschatellina, Ajuga reptans, Anemone nemorosa, Cardamine amara, Carex flacca, Conopodium majus, Crepis paludosa, Dactylorhiza maculata, Hyacinthoides nonscripta, Hypericum hirsutum, Iris pseudacorus, Linum catharticum, Luzula pilosa, Lysimachia nemorum, Mercurialis perennis, Oreopteris limbosperma, Polystichum aculeatum, Stellaria holostea, Thymus polytrichus, Trifolium medium, Valeriana officinalis

Former rare or scarce species (some localities are uncertain and could be up the valley): *Coeloglossum viride*, 6957, 1947, E K Swinton, [*Euphorbia exigua*], 6957, 1957, M McC Webster, probably introduced to vegetable garden at Longformacus House, *Genista anglica*, 6857, 1941, E K Swinton, *Lycopodium clavatum*, 6857, 1952, E K Swinton, near bridge at Rathburne, *Melampyrum pratense*, 6857, 1949, E K Swinton, *Persicaria lapathifolia*, 6957, 1948, E K Swinton, [*Plantago media*], 6957, 1946, H M Brown, probably lawn at Longformacus House, *Pyrola media*, 6857, 1886, C Stuart, banks of Dye, *Pyrola minor*, 6957, 1946, H M Brown, *Ranunculus auricomus*, 6957, 1956, H M Brown, Manse road, *Rosa pimpinellifolia*, 690572, 1988, MEB, *Salix phylicifolia*, 6857, 1966, E O Pate, Manse, *Sambucus ebulus*, 6957, 1956, H M Brown, Churchyard

14. Greenlaw Kaims and Burns, west section, 6950, 6951, Habitat good ♥♥

Glacial kaims, burns and wetland (former glacial lakes), drained in part to leave flushed grassland

S	Rare or scarce species	Popul ⁿ	GR-NT	10m	Date	Rec ^{der}	Comment
	Drosera rotundifolia		6950		1989	MEB	By Dogden Moss
	Eleocharis		698508	14	2002	MEB	Bog Park Burn, ditch off
	quinqueflora						
	Genista anglica	Eight	696512	44, 55	2008	MEB	Bog Park
*	Vaccinium oxycoccos		692500	71	2007	MEB	Long Kaim, lagg by
	Veronica x		697506	78	2002	MEB	Bog Park Burn, ditch off
	lackschewitzii						
			697507	63	2002	MEB	Bog Park Burn
*			699500	74	2008	MEB	Fangrist Burn, near

Selected axiophytes: *Berula erecta*, 6950, frequent, *Callitriche hermaphroditica*, 697506, *Geranium sylvaticum*, 694508, *Parnassia palustris*, 697509, 698509, 699503, *Ranunculus trichophyllus*, 695510, *Salix repens*, 698507, *Viola lutea*, 687502

Other axiophytes: Achillea ptarmica, Alchemilla filicaulis subsp. vestita, Briza media, Carex disticha, Carex flacca, Carex hostiana, Carex pulicaris, Carex viridula subsp. brachyrrhyncha, Erica tetralix, Festuca pratensis, Galium uliginosum, Geum rivale, Iris pseudacorus, Linum catharticum, Lychnis flos-cuculi, Potentilla palustris, Ranunculus aquatilis, Rhinanthus minor, Thymus polytrichus, Trifolium medium, Valeriana dioica, Veronica scutellata

Former rare or scarce species: Ranunculus circinatus, 698511, 697503, 1989, MEB

15. Dirrington Great Law, west section, 6954, Habitat moderately good V

Heather moor on volcanic outcrop, intensively managed by muirburn

S	Rare or scarce species	Popul ⁿ	GR-NT	10m	Date	Rec ^{der}	Comment
	Euphrasia micrantha		6954		1960	EBB	Bangeter, recent survey inadequate
	Genista anglica	Four	696547	89	2008	MEB	Most in young Calluna
	Veronica catenata		690547		1989	MEB	Kippetlaw Burn

Selected axiophytes: *Equisetum sylvaticum*, 692548, *Festuca filiformis*, 690545, *Vaccinium vitis-idaea*, abundant towards summit

Other axiophytes: Achillea ptarmica, Adoxa moschatellina, Alchemilla filicaulis subsp. vestita, Anemone nemorosa, Briza media, Carex flacca, Dactylorhiza maculata, Erica tetralix, Galium uliginosum, Geum rivale, Iris pseudacorus, Linum catharticum, Luzula pilosa, Lychnis flos-cuculi, Potentilla palustris, Valeriana dioica, Veronica scutellata

Former rare or scarce species: *Arctostaphylos uva-ursi*, 6954, 1886, C Stuart, *Cerastium arvense*, 6955, 1931, A A Falconer, locality uncertain, *Genista anglica*, 694548, 694553, 1985, MEB, *Huperzia selago*, 6954, 1853, G Johnston, *Lycopodium clavatum*, 6955, 1985, MEB, *Pyrola media*, 6954, 1834, T Brown, *Sagina nodosa*, 6954, 1946, H M Brown, locality uncertain

16. Longformacus Strip, 6857, 6957, Habitat fragmentary

Plantation on former moorland-edge

S	Rare or scarce species	Popul ⁿ	GR-NT	10m	Date	Rec ^{der}	Comment
	Carex muricata subsp.	1x1m	690576	88	2008	MEB	
	lamprocarpa						
	Pyrola minor	2x2m	689578	80	2008	MEB	Under Beech
			691576	38, 43	2008	MEB	Under Beech

Selected axiophytes: Solidago virgaurea, 690577, 690578, 691576

17. Dronshiel, west section, 6956, Habitat lost (but retained to east)

Springs and rills, drained

Former rare or scarce species: Apium inundatum, 698565, 1969, G Grahame

18. Crook Burn, Dyeshaugh, west section, 6958, 6959, Habitat good ♥♥ Burnsides with strong spring line

S	Rare or scarce species	Popul ⁿ	GR-NT	10m	Date	Rec ^{der}	Comment
*	Cirsium heterophyllum	Modest	699589	89, 99	2008	MEB	
*	Trollius europaeus	5 cells	698590		2008	MEB	Spring flush
*		Good	699590	40, 41	2008	MEB	Spring flush

Selected axiophytes: Carex paniculata, 696591

Other axiophytes: Ajuga reptans, Alchemilla filicaulis subsp. vestita, Briza media, Carex disticha, Carex flacca, Conopodium majus, Crepis paludosa, Dactylorhiza fuchsii, Galium uliginosum, Geum rivale, Helictotrichon pubescens, Leontodon hispidus, Lychnis flos-cuculi, Potentilla palustris, Stellaria holostea, Trifolium medium, Valeriana dioica, Valeriana officinalis

Former rare or scarce species: Listera ovata, 699590, 1980, MEB

19. Sundry arable habitats NT65, Habitat fragmentary

Selected axiophytes: *Galeopsis speciosa*, 625512, Westruther, near, 6350, Westruther, 691574, Longformacus, near, *Lamium confertum*, 660563, Watch Water Reservoir, near

20. Sundry NT65, Habitat fragmentary

S	Rare or scarce species	Popul ⁿ	GR-NT	10m	Date	Rec ^{der}	Comment
	Carex pallescens		610500		2002	DGL	Eastside, S of, trackside
	Euphrasia x electa (E. micrantha x scottica)		618559		2000	MEB	Blythe Edge
	[Juncus ambiguus]	20m	697517	68	2008	MEB	Kettleshiel, B6456 near, gravel at verge edge, roadside halophyte
	Ophioglossum vulgatum	Good	677517	80	2008	MEB, LWG	Millknowe Burn
		4 cells	678516		2008	MEB, LWG	Millknowe Burn
	Potamogeton pusillus		654503		2008	MEB	Cammerlaws Pond
	[Veronica polita]		632503		1989	MEB	Westruther, garden

Charophytes: *Chara globularis/virgata agg.*, 654503, 1997, J J Day et al, Cammerlaws, pond at, recorded as *C. virgata*

Selected axiophytes: *Callitriche hermaphroditica*, 654503, Cammerlaws Pond, *Carex paniculata*, 6650, Hurdlaw, *Equisetum sylvaticum*, 611507, Raecleugh, near, 680526, Dirrington Little Law, *Geranium sylvaticum*, 6358, Lamb Hill, near, 6650, Hurdlaw, *Hydrocotyle vulgaris*, 694538, Kippetlaw Moss, *Populus tremula*, 662505, Hurdlaw, *Potamogeton pectinatus*, 654504, Cammerlaws, [*Primula veris*], 606506, Spottiswoode, Northwoode Roundel, *Prunus padus*, 662506, Hurdlaw, [*Rosa rubiginosa*], 633501, Westruther School, 643511, Weddrerlie, *Salix pentandra*, 662506, Hurdlaw

Former rare or scarce species: *Botrychium lunaria*, 6050, 1869, Lady John Scott, Spottiswoode, near, *Cirsium heterophyllum*, 632500, 1989, MEB, Westruther, *Drosera rotundifolia*, 6254, 1964, DGL, Twin Law, below, *Genista anglica*, 6254, 1964, DGL, Twin Law, below, *Listera cordata*, 6759, 1956, H M Brown, Wrunklaw Moor, *Lycopodium clavatum*, 6557, 1964, DGL, Scar Law, *Lycopodium clavatum*, 602504, 2003, DGL, Spottiswoode, near, *Lycopodium clavatum*, 689552, 1985, MEB, Dirrington Lees, Spottiswoode, near, *Trientalis europaea*, 6754, 1956, H M Brown, Rawburn, Longformacus, south of, *Vaccinium oxycoccos*, 682527, 1988, MEB, Dirrington Little Law, near

NT66 Cranshaws (Systematic sample survey 1998, further samples to 2010)

Hectad Description

Overview

Only 16% of the upland hectad NT66 is in Berwickshire. It lies between 174m by the Whiteadder Water below Smiddyhill and 451m on the slopes of Meikle Law in the heart of the Lammermuirs. Much of the land is open grouse moor or grassland on acid Silurian rocks but the southeast corner below Smiddyhill is on the Old Red Sandstone and is cultivated. In the west a modest area of land near Meikle Law drains to the Dye Water. The remainder drains to the Whiteadder Water. The Whiteadder Reservoir and the north side of the Whiteadder around 'The Bell', a birchwood, fall in the vice-county of East Lothian, though The Bell is now in the Scottish Borders Region.

There are a series of forestry shelter belts around Cranshaws House and a long-established pond. Some smaller ponds have been dug there quite recently.

Cranshaws hamlet boasts a church.

Habitats

No botanical records are held for the modest area near Meikle Law that falls in the hectad. It appears to be **species-poor moorland**.

Below Duddy Bank there are modest flushes by Crow Cleugh and Little Crow Cleugh and the heathery banks here have a good colony of *Lycopodium clavatum*, recorded here in 1967, 1983 and 2010 giving it a continuity that is unusual in Berwickshire. *Vaccinium vitis-idaea* grows nearby at 300m. Two colonies of *Sedum villosum* found in 1983 had disappeared by 2010.

Killmade Burn, with its associated cleughs, is perhaps the finest **hill burn** in Berwickshire with vestiges of woodland and small base-rich flushes. Only the east bank is in the vice-county but similar habitat occurs on both banks. There is birchwood near the foot of the burn and, much further upstream above Rough Cleugh, there is a narrow wooded gorge with a little *Prunus padus*. *Geranium sylvaticum, Gymnocarpion dryopteris* and *Solidago virgaurea* are also found in the gorge with *Hyacinthoides non-scripta* in the cleughs nearby. There are a series of flushes near the burn but much the most species-rich is near the foot of Rough Cleugh with *Carex dioica, Eriophorum latifolium, Euphrasia scottica* and *Selaginella selaginoides*. A little *Antennaria dioica* was seen in

1998 on a dry bank close by, but was not refound in 2010. *Sedum villosum* was found in two places by the main burn in 1998 but was only refound in very small quantity at one of these in 2000 and not at all in 2010. A steep bank near Berrybank Wood and not far from the foot of Killmade Burn has a small colony of *Vaccinium vitis-idaea*. Hinds Cleugh to the east is much less interesting.

The Whiteadder downstream of Killmade Burn has a number of haughs which are very incompletely drained and some **wetland** species are in evidence such as *Potentilla palustris*, *Ranunculus aquatilis*, *R. peltatus*, *Senecio aquaticus* and *Veronica scutellata*. The Whiteadder itself is colourful with *Mimulus* species including *M. luteus* (*sensu* Stace). Below Cranshaws the haughs are on the Old Red Sandstone and have a very different flora with **grassland** species such as *Anthyllis vulneraria*, *Leontodon hispidus* and *Rhinanthus minor*. However there is little such habitat as the haughs are cultivated. *Linaria vulgaris* grows on a crag by the Whiteadder at the foot of Howbog Burn. *Ceterach officinarum* grew on Smiddyhill Bridge in 1986, but it was lost when the bridge was repointed a few years later.

The **arable** fields are not very rich in weeds except for one steep field near Smiddyhill with *Fumaria purpurea, Galeopsis speciosa* and *Persicaria lapathifolium*.

The policies, shelter belts and small burns around Cranshaws House have not been much botanised. *Potamogeton obtusifolius* is in the main pond and *Rubus spectabilis* is all-too-well naturalised in a small dean by the Well Burn.

GR - NT	Ref	Site	Habitats
6360, 6361, 6461	1	Crow Cleugh, Duddy Bank	Burnsides, moorland
6561, 6661, 6662,	2	Killmade Burn, Rough Cleugh (VC	Burnsides, moorland
6663		81 part, also VC 82)	
6762	3	Hinds Cleugh	Burnsides, moorland
6663, 6763	4	Berrybank Wood, Whiteadder below	Burnsides
		(VC 81 part, also VC 82)	
6862, 6863	5	St Agnes, Whiteadder near	Burnsides
6761, 6861, 6961,	6	Cranshaws	Burnsides, policies, pond, ruderal
6962			
6960, 6961	7	Smiddyhill, Howbog	Burnsides
66	8	Sundry	Arable habitats

Index of Sites NT66 Cranshaws

Site Register NT66 Cranshaws

1. Crow Cleugh, Duddy Bank, 6360, 6361, 6461, Habitat fragmentary Burnsides, moorland

S	Rare or scarce species	Popul ⁿ	GR-NT	10m	Date	Rec ^{der}	Comment
	Lycopodium clavatum	Large	636609	55,	2010	MEB	
		_		64, 65			

Selected axiophytes: Festuca filiformis, 635610, Vaccinium vitis-idaea, 636611

Other axiophytes: Alchemilla filicaulis subsp. vestita, Carex caryophyllea, Carex disticha, Carex flacca, Erica tetralix, Galium uliginosum, Geum rivale, Luzula pilosa, Lysimachia nemorum, Oreopteris limbosperma, Stellaria holostea, Thymus polytrichus, Veronica scutellata

Former rare or scarce species: *Lycopodium clavatum*, 636610, 1983, MEB, 636611, 1983, MEB, burnt heather, *Sedum villosum*, 636609, 1983, MEB, 636610, 1983, MEB

2. Killmade Burn, Rough Cleugh (VC 81 part, also VC 82), 6561, 6661, 6662, 6663, Habitat fine ♥♥♥

Burnsides, moorland

S	Rare or scarce species	Popul ⁿ	GR-NT	10m	Date	Rec ^{der}	Comment
	Antennaria dioica	Five	663625	30	2002	MEB,	
						ENHS	
	Carex dioica		6662		1998	MEB	
	Eriophorum latifolium	Large	662624	98, 99	2010	MEB	
	Euphrasia scottica		662624	98	2010	MEB	
	Genista anglica		668624		1998	MEB	In fairly old heather
	Lycopodium clavatum		661617	15, 20	2010	MEB	Scarlaw Cleugh, edge of burnt
							heather
			664627		1986	MEB	Heathery burnside
	Sedum villosum		665629		1998	MEB	Not refound 2010
		Modest	665631	51	2000	MEB,	Not refound 2010
						BNC	
	Selaginella	One	662624	99	2010	MEB	
	selaginoides						

Selected axiophytes: *Festuca filiformis*, 663625, 665630, *Geranium sylvaticum*, 661623, *Gymnocarpium dryopteris*, 663626, *Parnassia palustris*, 662624, 663626, *Pinguicula vulgaris*, 6662, *Prunus padus*, 664628, *Solidago virgaurea*, 661623, 662624, 663623

Other axiophytes: Achillea ptarmica, Ajuga reptans, Alchemilla filicaulis subsp. vestita, Anemone nemorosa, Briza media, Carex caryophyllea, Carex flacca, Carex hostiana, Carex pulicaris, Carex viridula subsp. brachyrrhyncha, Conopodium majus, Dactylorhiza fuchsii, Dactylorhiza maculata subsp. ericetorum, Erica tetralix, Galium uliginosum, Geum rivale, Helictotrichon pratense, Hyacinthoides non-scripta, Luzula pilosa, Lychnis flos-cuculi, Lysimachia nemorum, Oreopteris limbosperma, Potentilla palustris, Stellaria holostea, Thymus polytrichus, Triglochin palustre, Valeriana dioica, Veronica scutellata

3. Hinds Cleugh, 6762, Habitat fragmentary

Burnsides, moorland

Selected axiophytes: Geranium sylvaticum, 6762

Other axiophytes: Achillea ptarmica, Briza media, Carex pulicaris, Conopodium majus, Galium uliginosum, Geum rivale, Luzula pilosa, Lychnis flos-cuculi, Lysimachia nemorum, Oreopteris limbosperma, Thymus polytrichus

4. Berrybank Wood, Whiteadder below (VC 81 part, also VC 82), 6663, 6763, Habitat fragmentary

Burnsides

S	Rare or scarce species	Popul ⁿ	GR-NT	10m	Date	Rec ^{der}	Comment
	Ranunculus peltatus		6663		1998	MEB	Ox-bow

Selected axiophytes: Vaccinium vitis-idaea, 668633

Other axiophytes: Potentilla palustris, Ranunculus aquatilis, Veronica scutellata

5. St Agnes, Whiteadder near, 6862, 6863, Habitat fragmentary Burnsides

Selected axiophytes: *Geranium sylvaticum*, 685631, Cranshaws Smiddy, Whiteadder Water near, *Populus tremula*, 683632, Cranshaws Smiddy, by

Other axiophytes: *Senecio aquaticus*

6. Cranshaws, 6761, 6861, 6961, 6962, Habitat fragmentary

Burnsides, policies, pond, ruderal

S	Rare or scarce species	Popul ⁿ	GR-NT	10m	Date	Rec ^{der}	Comment
	Potamogeton		681619		1997	JJD	Day and 'CC', Cranshaws Pond
	obtusifolius						
	Ranunculus peltatus		681619		1997	JJD	Day and 'CC', Cranshaws Pond

Selected axiophytes: Equisetum sylvaticum, 680616, Well Burn, Geranium sylvaticum, 694613

Other axiophytes: Achillea ptarmica, Ajuga reptans, Carex disticha, Conopodium majus, Crepis paludosa, Dactylorhiza maculata, Lychnis flos-cuculi, Stellaria holostea, Trifolium medium, Valeriana dioica, Veronica scutellata

Intrusive neophytes: Doronicum pardalianches, Hyacinthoides x massartiana, Rhododendron ponticum, Symphoricarpos albus, [Rubus spectabilis is also intrusive]

Former rare or scarce species: Genista anglica, 6761, 1889, J Hardy, Cranshaws Castle, above

7. Smiddyhill, Howbog , 6960, 6961, Habitat fragmentary Burnsides

Selected axiophytes: Anthyllis vulneraria, 697612, Chenopodium bonus-henricus, 6961, Geranium sylvaticum, 693615, Pinguicula vulgaris, 6960, Howbog

Other axiophytes: Briza media, Carex flacca, Crepis paludosa, Geum rivale, Leontodon hispidus, Linum catharticum, Rhinanthus minor, Stellaria holostea, Thymus polytrichus

8. Sundry arable habitats NT66, Habitat fragmentary

S	Rare or scarce species	Popul ⁿ	GR-NT	10m	Date	Rec ^{der}	Comment
	Fumaria purpurea		697613		1998	MEB	Smiddyhill Bridge
	Persicaria lapathifolia		696613		1998	MEB	Smiddyhill Bridge

Selected axiophytes: Galeopsis speciosa, 6961, Smiddyhill Bridge

NT73 Birgham (Systematic sample survey 1995, further samples to 2009)

Hectad Description

Overview

Only 9% of the hectad NT73 is in Berwickshire. It lies between 18m by the Tweed below Birgham Haugh and 85m at Newton Don. It falls into two separate main sections: that around the mansion at Newton Don and that around the village of Birgham. Separate again are some tiny parcels of land which are not considered here.

Stichill Linn on the Eden Water at Newton Don marks the boundary between the basalt lavas of the Kelso Traps and the Carboniferous sandstones and is an unexpectedly dramatic feature in a gentle landscape. The basalt is exposed on the banks above the north side of the burn and at knowes in the fields towards Stichill which fall in Roxburghshire. The park at Newton Don lies on the Carboniferous. The Carboniferous sandstones continue east to Birgham and, just below Birgham, there is a limestone feature on the north bank of the Tweed at the boundary with hectad NT83.

Newton Don is set in fine landscape and there is botanical interest in its policies. Birgham Wood stands on the site of former moorland. It is a plantation with oak as well as conifers within which there is some wetland. There is scrubby woodland on the banks of the River Tweed below Lochton and Springhill and again just below Birgham Haugh while the aquatic flora of the river is some interest.

The village of Birgham is the only settlement.

Habitats

Newton Don has **wooded burnsides and a park**. Its flora was noted in some detail in the *History* of the Berwickshire Naturalists' Club in 1893 by W Wood with further notes in 1938 by J Brown but there are difficulties in guessing the exact areas botanised by these men and thus in knowing which records related to Berwickshire and which to Roxburghshire. Species that have apparently been lost from the woods include *Epipactis helleborine, Listera ovata* and *Pyrola minor*, but these are just the sort of species that could have been overlooked since.

Potentilla argentea has long been known as a speciality of Stichill Linn and it just survives on the Roxburghshire bank. It is not known for certain whether it ever grew on the Berwickshire bank. The wooded burnsides still have a varied flora with *Campanula latifolia, Chrysosplenium alternifolium, Sanicula europaea* and *Senecio aquaticus*. The grassland in the park has a bank with a well-preserved flora including *Opioglossum vulgatum, Primula veris* and *Saxifraga granulata*. Nearby, a variety of bluebells has naturalised. It appears that *Hyacinthoides non-scripta, H. hispanica* and *H. x massartiana* have all been planted, as more or less discrete patches of each can be found, but there has also been hybridization.

The **pond** has silted up and is completely dominated by *Glyceria maxima*. First recorded here in 1938, a first for the Tweed catchment, its introduction here has probably led to it spreading all too abundantly to many places by the lower Tweed, though interestingly it was not recorded by the Tweed until 1981. This is also one of the policies to which *Heracleum mantegazzianum* is thought to have been deliberately introduced, though Riddell, by the Ale Water in Roxburghshire, is generally considered to have been the first point of introduction in the area for that species.

The **walled garden** is home to two *Veronica* species that are weeds of this specialised habitat, *V. peregrina* and *V. polita*.

Birgham Wood is part of a complex of former bogs and sandy moorland, once known as Birgham Muir, that falls in four hectads, but mainly NT73, NT74 and NT84. Only Birgham Wood is described here. The northwest part is mainly conifer plantation but there is a strip on the southwest side with old oaks and some pine, beech and birch. Here there are fine colonies of *Pyrola minor*. The wet woodland tracks are home to a large population of *Mentha arvensis*. The southeast part of the wood is wet and there is some willow carr, however a pond has recently been dug here and some of the best wetland communities have been lost. All the *Carex vesicaria* and half the *Cirsium heterophyllum* have been casualties though a large patch of *Cirsium heterophyllum* remains to the northeast of the pond and to the southwest there is a splendid colony of *Equisetum x litorale* with *Carex riparia* nearby. *Prunus padus* and *Viburnum opulus* have been amongst recent plantings. The lane at the southwest end of the wood has a colony of *Sedum telephium*, but this is considered to have arisen from garden material dumped there at some time in the past.

In scub by the **River Tweed** at Lochton there is a small colony of *Lathraea squamaria* with *Carex acuta* at the river's edge. Just upstream there is a thicket of willows by the river. Here, in a glade, there is a small colony of *Poa palustris* on bare alluvium. A little downstream below Springhill *Potamogeton perfoliatus, P. x salicifolius* and *Ranunculus x kelchoensis* have been found in the river. The wood below Birgham Haugh has large specimens of *Prunus padus*, but these appear to have been introduced. There are wet seepages with *Eupatorium cannabinum*, the upstream limit for this species. A **limestone outcrop** at the hectad boundary has *Cerastium arvense, Echium vulgare* and *Galium boreale* together with *Allium carinatum* as an incomer. *Ranunculus fluitans* is in the river nearby.

A grass bank between Birgham Haugh and the village has *Geranium pusillum* with *Medicago arabica* as a naturalised introduction, perhaps derived from plants that occurred as wool aliens by the river, though this species can also be introduced when lime is spread on fields.

The lane below the **village** of Birgham has colonies of *Ballota nigra*, *Malva neglecta*, *Silybum marianum* and *Symphytum orientale*. *Buddleja davidii* has recently naturalised away from the houses.

Chrysanthemum segetum was seen as an **arable weed** near Newton Don in 1981 but has not been found since. *Persicaria lapathifolium* grows in a damp field corner near the pond that now marks the site of the former Lochton or Crawboat Loch.

GR - NT	Ref	Site	Habitats
7036, 7037, 7136,	1	Newton Don	Policies, burnsides, grassland
7137			
7738	2	Lochton, River Tweed	Riverside
7838	3	Springhill, River Tweed	Riverside
7938	4	Birgham Haugh	Woodland, grassland, riverside
7838, 7839, 7939	5	Birgham	Ruderal
7939, 7940, 8040	6	Birgham Wood (part NT74, NT84)	Mixed woodland on former sandy
			moorland with fen area and pond
73	7	Sundry	Arable habitats
73	8	Sundry	Sundry habitats

Index of Sites NT73 Birgham

Site Register NT73 Birgham

1. Newton Don, 7036, 7037, 7136, 7137, Habitat good in part ♥♥

Policies, burnsides, grassland

S	Rare or scarce species	Popul ⁿ	GR-NT	10m	Date	Rec ^{der}	Comment
	Carex divulsa subsp. leersii	Modest	712373	01	2002	MT	Tebble
	[Euonymus europaeus]		7137		2002	MEB, ENHS	Planted
	[Geranium lucidum]		706375		1995	MEB	Stichill Linn, probable introduction
	Mycelis muralis		7137		1995	MEB	
	Ophioglossum vulgatum	Large	711374		1995	MEB	Two colonies

Selected axiophytes: Agrimonia eupatoria, 704373, Campanula latifolia, 7136, 7137, Chrysosplenium alternifolium, 706375, Cystopteris fragilis, 706375, Primula veris, 7137, [Prunus padus], 7137, planted, Saxifraga granulata, 7137

Other axiophytes: Ajuga reptans, Alchemilla filicaulis subsp. vestita, Allium ursinum, Callitriche hamulata, Cardamine amara, Carex caryophyllea, Carex flacca, Conopodium majus, Geum rivale, Hypericum hirsutum, Mercurialis perennis, Phyllitis scolopendrium, Ranunculus bulbosus, Sanicula europaea, Senecio aquaticus, Valeriana officinalis, Veronica montana

Intrusive neophytes: Allium paradoxum, Doronicum pardalianches, Glyceria maxima, Heracleum mantegazzianum, Hyacinthoides x massartiana, Rhododendron ponticum, Symphoricarpos albus

Former rare or scarce species [some records may relate to fields on the north side of Stichill Linn in VC 80 Roxburghshire]: *Arabis hirsuta*, 7037, 1893, W Wood, *Chelidonium majus*, 7037, 1893, W Wood, [*Convolvulus arvensis*], 7037, 1893, W Wood, *Daucus carota subsp. carota*, 7037, 1893, W Wood, *Dianthus deltoides*, 7037, 1893, W Wood, *Epipactis helleborine*, 7037, 1874, A Brotherston, *Galium boreale*, 7037, 1893, W Wood, *Galium mollugo*, 7037, 1893, W Wood, *Hippuris vulgaris*, 7037, 1938, J Brown, *Hypericum maculatum subsp. obtusiusculum*, 7037, 1938, J Brown, *Listera ovata*, 7037, 1938, J Brown, *Malva moschata*, 7037, 1893, W Wood, *Myosotis ramosissima*, 7037, 1893, W Wood, *Plantago media*, 7037, 1893, W Wood, *Pyrola minor*, 7037, 1893, W Wood, *Sagina apetala subsp. apetala*, 7037, 1893, A Brotherston, *Stachys officinalis*, 7037, 1893, W Wood, *Valerianella locusta*, 7037, 1893, W Wood, *Viburnum opulus*, 7037, 1893, W Wood

2. Lochton, River Tweed, 7738, Habitat fragmentary Riverside

S	Rare or scarce species	Popul ⁿ	GR-NT	10m	Date	Rec ^{der}	Comment
*	Allium vineale		7738		1995	MEB	Recent colonist
	Hypericum x		778386		1999	MEB	
	desetangsii						
	Lathraea squamaria	Small	777385	82	2005	MEB	Clump at foot of <i>Acer</i> <i>pseudoplatanus</i> with <i>Fraxinus</i> above, former elm bank
	Malva neglecta		775385		1995	MEB, PFB	

Selected axiophytes: *Carex acuta*, 776384, *Potamogeton pectinatus*, 775385, [*Prunus padus*], 7738, planted, *Saxifraga granulata*, 7738, *Silene vulgaris*, 774383, *Stellaria nemorum*, 7738

Other axiophytes: Adoxa moschatellina, Allium ursinum, Brachypodium sylvaticum, Carex acutiformis, Mercurialis perennis, Ranunculus bulbosus, Scirpus sylvaticus Intrusive neophytes: Allium paradoxum, Doronicum pardalianches, Fallopia japonica, Glyceria maxima, Heracleum mantegazzianum, Impatiens glandulifera

Former rare or scarce species: *Sanguisorba officinalis*, 7738, 1874, A Brotherston, island in Tweed, *Scabiosa columbaria*, 7738, 1874, A Brotherston, Tweed banks, near

3. Springhill, River Tweed, 7838, Habitat fragmentary

Riverside

S	Rare or scarce species	Popul ⁿ	GR-NT	10m	Date	Rec ^{der}	Comment
	Cerastium arvense		786383		1995	MEB	
*	Potamogeton x salicifolius		785385		1995	MEB	
*			787384	31	2006	MEB, PFB	
*	Ranunculus x kelchoensis		787384	31	2006	MEB, PFB	

Selected axiophytes: *Carex acuta*, 785385, *Potamogeton pectinatus*, 785385, *Potamogeton perfoliatus*, 785385, *Ranunculus fluitans*, 788382, *Saxifraga granulata*, 787384

Other axiophytes: Ononis repens, Origanum vulgare

4. Birgham Haugh, 7938, Habitat moderately good in part ♥

Woodland, grassland, riverside

S	Rare or scarce species	Popul ⁿ	GR-NT	10m	Date	Rec ^{der}	Comment
*	Allium vineale		792389	24	2006	MEB	Low limestone rock
*			799389		1983	MEB	
*	Cerastium arvense		799389		1983	MEB	
	[Chelidonium majus]		793388		1995	MEB	
	[Convolvulus arvensis]		794389	43	2007	MEB	
*	Echium vulgare		799389		1983	MEB	
	Erodium cicutarium		794381		1983	MEB	
*	Galium boreale		799389		1983	MEB	
	Geranium pusillum		794389	43	2007	MEB	Bank in field
*	Potamogeton x		795388		1995	MEB	
	salicifolius						

Selected axiophytes: Campanula latifolia, 799389, Elymus caninus, 7938, Knautia arvensis, 783398, 799389, Potamogeton pectinatus, 795388, Prunus padus, 795389, Ranunculus fluitans, 7938, Stellaria nemorum, 7938

Other axiophytes: Adoxa moschatellina, Allium ursinum, Brachypodium sylvaticum, Bromopsis ramosa, Cardamine amara, Crepis paludosa, Eupatorium cannabinum, Iris pseudacorus, Mercurialis perennis, Ononis repens, Ranunculus aquatilis, Ranunculus bulbosus, Valeriana officinalis

Intrusive neophytes: Allium paradoxum, Buddleja davidii, Doronicum pardalianches, Heracleum mantegazzianum, Impatiens glandulifera, Sedum album

Former rare or scarce species: *Clinopodium vulgare*, 7938, 1834, Dr R D Thomson, *Gymnadenia conopsea*, 7938, 1916, A H Evans, *Lathraea squamaria*, 7938, 1954, Mrs E K Swinton, under elms and laurels, *Potamogeton pusillus*, 7938, 1971, Dr N T H Holmes, *Potamogeton x olivaceus*, 7938, 1971, Dr N T H

Holmes, *Sanguisorba officinalis*, 7938, 1853, Dr G Johnston, in the bed of the Tweed below Birgham, sparingly

5. Birgham,	7838, 78	839, 7939	, Habitat fragmentary
Ruderal			

S	Rare or scarce species	Popul ⁿ	GR-NT	10m	Date	Rec ^{der}	Comment
	Ballota nigra		793390		2007	MEB	
	[Centaurea cyanus]		786389		2009	MEB	Sown
			795393		2009	MEB	Sown
	[Chrysanthemum segetum]		786389		2009	MEB	Sown
			795393		2009	MEB	Sown
	[Convolvulus arvensis]		794390		1995	MEB	
	Malva neglecta		794390		1995	MEB	

Intrusive neophytes: Buddleja davidii

Former rare or scarce species: [*Geranium lucidum*], 7939, 1834, introduction, Dr R D Thomson, *Malva moschata*, 7939, 1836, Dr F Douglas, native or introduced

6. Birgham Wood (part NT74, NT84), 7939, 7940, 8040, Habitat good in part ♥♥

Mixed woodland on former sandy moorland with fen area and pond

S	Rare or scarce species	Popul ⁿ	GR-NT	10m	Date	Rec ^{der}	Comment
	Carex vesicaria		802401		1993	MEB	Possibly lost to new pond
	Cirsium heterophyllum	10 cells	801401		2009	MEB	Second colony lost to new pond
	Equisetum x litorale	Large	799399		2009	MEB	
		Large	799400		2009	MEB	
	Galium palustre subsp. elongatum		800400	25	2009	MEB	Fen
	Mentha arvensis		797400	48	2009	MEB	Ride
			797401	34, 44	2009	MEB	Ride
			797402	28	2010	MEB,	
						ENHS	
	Pyrola minor	5 cells	794401		2009	MEB	Under birch, oak
		8 cells	795400		2009	MEB	Under birch, oak, pine
		8 cells	795401		2009	MEB	Under birch, oak
		10 cells	796399		2009	MEB	Under birch, oak, beech
			796400	02	2009	MEB	
			798401		1983	MEB	
	Potamogeton pusillus		800400	82	2009	MEB	New pond
	[Viburnum opulus]	Two	799400	44, 87	2009	MEB	Planted
			802401		1993	MEB	Planted

Selected axiophytes: *Agrimonia eupatoria*, 794402, *Campanula latifolia*, 797399, *Carex riparia*, 799399, 800400, 802401, [*Prunus padus*], 799400, 800401, planted, [*Sedum telephium*], 797397, 797398, wood edge, probable neophyte

Other axiophytes: Alisma plantago-aquatica, Carex disticha, Geum rivale, Lychnis flos-cuculi, Potentilla palustris, Sanicula europaea, Veronica montana

Intrusive neophytes: Hyacinthoides x massartiana, Symphoricarpos albus

Former rare or scarce species: *Cirsium heterophyllum*, 800400, 1983, MEB, *Genista tinctoria*, 7940, 1834, Dr G Johnston, Birgham Moor, 8040, 1961, AGL, *Gentianella campestris*, 7940, 1834, Dr G Johnston, Birgham Moor, *Radiola linoides*, 7940, 1878, A Brotherston, Birgham Moor, *Viola tricolor subsp. tricolor*, 796400, 1985, MEB, 802401, 1993, MEB

7. Sundry arable habitats NT73, Habitat fragmentary

S	Rare or scarce species	Popul ⁿ	GR-NT	10m	Date	Rec ^{der}	Comment
	Persicaria lapathifolia		784393		1995	MEB	Lochton or Crawboat Loch
	Veronica polita	Modest	707374		1990	MEB	Newton Don Walled Garden
	Viola tricolor subsp.	One	774383		2005	MEB	Lochton, near, cereal crop
	tricolor						_

Selected axiophytes: *Lamium amplexicaule*, 707374, 7037, Newton Don, 785393, 7839, Lochton Burn, *Lamium confertum*, 785393, 7839, Birgham, near, 788392, 7839, Birgham, near

Former rare or scarce species: *Aethusa cynapium*, 7037, 1893, W Wood, Newton Don, *Anthriscus caucalis*, 7037, 1893, W Wood, Newton Don, *Centaurea cyanus*, 7037, 1893, W Wood, Newton Don, *Chrysanthemum segetum*, 705362, 1981, MEB, Newton Don, turnips and potatoes, *Euphorbia exigua*, 7938, 1834, Dr R D Thomson, Birgham Haugh, *Valerianella dentata*, 7738, 1874, A Brotherston, Lochton, fields at

8. Sundry NT73, Habitat fragmentary

S	Rare or scarce species	Popul ⁿ	GR-NT	10m	Date	Rec ^{der}	Comment
	Rumex maritimus	Six	783387		2008	LWG	Springhill, on small tip of dumped
							soil

Selected axiophytes: Carex riparia, 774389, 7738, Lochton Pond

Former rare or scarce species: *Anagallis tenella*, 7738, 1853, Miss A Hunter, Lochton or Crawboat Loch, *Hypericum humifusum*, 7839, 1834, Dr R D Thomson, St Foin, Birgham

NT74 Greenlaw (Systematic sample survey 1998, further samples to 2009)

Hectad Description

Overview

99% of the hectad NT74 is in Berwickshire. It lies between 82m by the Blackadder Water below Bogend and 285m at Kyles Hill.

Marchmont, much of Greenlaw Moor, Greenlaw and a strip south towards Hume lie on the upper Old Red Sandstone, while Eccles, Leitholm and Charterhall lie on the Carboniferous sandstones. Intrusive rocks outcrop at Kyles Hill, around Hume and near Lintmill Bridge.

A great deal of the hectad is productive arable land with very little botanical interest. Greenlaw Moor is much the largest block of semi-natural habitat. The Marchmont estate nearby has a wide variety of habitats in small parcels, some associated with the Howe Burn. The Blackadder Water is the principal river and although it becomes eutrophic below Greenlaw it has some modestly interesting botanical habitats along its banks. The former moorland and wetland at Birgham Moor is largely lost, leaving Birgham Wood and the partly-drained wetlands of Bishop's Bog and Horse

Bog. The intrusive rocks of the Kelso Traps provide the best grassland habitats in the hectad at Hume Mill, Hume Castle, Hume Craigs and Lintmill Bridge.

The town of Greenlaw is the main settlement, with villages at Eccles and Leitholm.

The disused railway from Greenlaw to Duns follows the Blackadder Water and the Howe Burn.

Habitats

Greenlaw Moor harbours an important winter goose roost at Hule Moss but is profoundly dispiriting to the botanist, especially the section in this hectad. The formerly fine flush at the head of the Flourishwalls Burn was damaged by drainage a number of years ago, a breach of the SSSI regulations. Although *Blysmus compressus, Dactylorhiza incarnata, Sagina nodosa* and *Selaginella selaginoides* survive there for the present, their numbers are reduced and their future is uncertain. Only a small section of the rich burnside communities by the Fangrist Burn with *Berula erecta* and *Blysmus compressus* fall in the hectad. Hule Moss itself is a eutrophic reservoir and the more natural moss to the east with *Lythrum portula* is just a small feature. The rest of the moor is over-managed grouse moor where the temporary reappearance of *Genista anglica* in 2002 and *Platanthera bifolia* in 2000 are but poignant reminders of what might have been. Across the A6105, Woodheads Strip and Blaeberry Plantation lie on former moorland and there is some *Vaccinium myrtillus* with *Pyrola minor*, which is favoured rather than hindered by shade of the old beeches in the strip.

At **Marchmont**, to the south, the mansion lies on a ridge between the Swardon Burn and the Howe Burn, giving the setting for the fine avenue that runs two kilometres northeast from the house. There are woodland and wetland habitats by the burns with *Allium ursinum*, *Carex paniculata*, *Equisetum sylvaticum*, *Hypericum hirsutum*, *Valeriana dioica* and *V. officinalis*. The walled vegetable garden was in cultivation when visited in 1998 and *Lamium amplexicaule*, *L. confertum* and *Veronica polita* were noted there. The charophyte *Chara globularis/virgata agg*. is plentiful in a pond.

The **Blackadder Water** is now too eutrophic for most aquatic species and *Ranunculus circinatus* was last seen there in 1973. However an enigmatic hybrid clone of *Ranunculus* is still quite frequent whose parents have been repeatedly suggested to be *R. circinatus* and *R. fluitans*. No molecular studies have been made to confirm this. This clone is not known elsewhere in Britain or further afield. The riversides near Sisterpath are moderately rich with *Agrimonia eupatoria, Carex paniculata, Chrysosplenium alternifolium* and *Saxifraga granulata. Sparganium emersum* is recorded near Fogo, as is *Campanula latifolia. Butomus umbellatus* has now become quite frequent by the Blackadder.

There is a complex of modified habitats that marks the former **Birgham Moor** with Birgham Wood the most interesting. This is described under hectad NT73. Bishop's Bog still has *Carex riparia*, *Salix pentandra* and *Solanum dulcamara* while Horse Bog also has *Carex riparia*.

The knowes in a small meadow at Hume Mill have an excellent **grassland** community. Dianthus deltoides is accompanied by *Helianthemum chamaecistus, Koeleria macrantha, Myosotis ramosissima, Saxifraga granulata, Scleranthus annuus, Trifolium striatum* and *Vicia lathyroides* with *Iris pseudacorus* by the burn. The building of Hume Castle modified the eminence on which it stands, but *Malva neglecta* is now naturalised there and small populations of *Geranium pusillum, Scleranthus annuus, Stellaria pallida* and *Vicia lathyroides* survive. To the north of the houses, Hume Craigs have similar communities in small quantity. Most of the craigs are acid, with *Montia fontana subsp. chondrosperma* and *Stellaria pallida* much more widespread than *Sherardia arvensis, Trifolium striatum* and *Vicia lathyroides*. *Viola lutea* and *V. tricolor* are also present.

Catabrosa aquatica occurs in a spring. A further outcrop of the Kelso traps is to be seen in the railway cutting near Lintmill Bridge and on a knowe to the south of the Blackadder nearby. This is now the only known station in Berwickshire for *Plantago media* as a native. Other notable species are *Anthyllis vulneraria, Cerastium semidecandrum, Dianthus deltoides, Knautia arvensis, Silene vulgaris* and *Trifolium arvense*.

Other **wetland** habitats are few. The wetland by the Rumbleton Burn (see also hectad NT64) has *Catabosa aquatica* in a runnel and *Dactylorhiza incarnata* in a flush with *Carex paniculata* and *Menyanthes trifoliata* in fen. *Saxifraga granulata* and *Viola lutea* occur on the knowes adjacent. A pond by the farm at Greenlawdean is a station for *Potamogeton obtusifolius*. *Senecio aquaticus* occurs by the Lambden Burn. The pond at Rowchester House has an elaborate Japanese-style bridge with a splendid specimen of *Platanus orientalis* nearby but is not otherwise of botanical interest. Eccles Pools are believed to have a post-glacial origin as kettlehole lakes, but this is hardly evident today though *Carex riparia* and *C. vesicaria* are present.

There are some farmhouses and mansions with **policies** of interest. At Hassington there was formerly fairly pristine habitat in small elm wood where *Tulipa sylvestris* and an attractive pale form of *Primula vulgaris* are naturalised. However the wych elms have largely succumbed to Dutch elm disease and *Allium paradoxum* has invaded. The policies at Charterhall have not been properly botanised nor have those at Anton's Hill, but *Milium effusum* is known at the latter. This grass is probably an introduction as it is associated with *Luzula luzuloides*. However *Allium ursinum* is plentiful alongside, a rather surprising occurrence for a species that tends to specialise in burnsides in Berwickshire, so there is some evidence of woodland history here.

The **arable weeds** of the hectad are very much in decline. *Anagallis arvensis* has become rare and *Lamium amplexicaule*, *L. confertum* and *L. hybridum* are scarce. *Sinapis alba* occurs as residue from game crops.

Lactuca virosa occurred as a casual by Puncheon Bridge in 1999, the only recent record away from its usual haunts on cliffs and banks near the River Tweed.

Index of Sites NT74 Greenlaw

GR - NT	Ref	Site	Habitats
7040	1	Hume Mill	Grassland on intrusive rocks
7041	2	Hume Castle	Grassland on intrusive rocks
7041	3	Hume Craigs, east section	Grassland on intrusive rocks
7045	4	Rumbleton Burn (see NT64)	Wet meadow, heath, disused railway
7045, 7046, 7145,	5	Greenlaw, Greenlaw Dean, lower	Ruderal, riverside, grassland
7146		section	
7047	6	Greenlaw Dean Pond	Pond
7047, 7048, 7049,	7	Greenlaw Moor, Flourishwalls	Moorland, flushes, reservoir
7147, 7148, 7149,		Burn, Hule Moss, Kyles Hill	
7248, 7249, 7349			
7248, 7249, 7349		Woodheads Strip, Blaeberry Plantation	Plantation on former moorland
7241, 7341, 7342	9	Lambden Burn	Burnside grassland
7343, 7344	10	Rowchester House	Policies
7246, 7346, 7446,	11	Lintmill Bridge	Grassland on intrusive rocks,
7447			riverside, disused railway
7347, 7348, 7448,	12	Marchmont, Howe Burn, upper	Policies, wetland, grassland
7548, 7549, 7649		section	
7441	13	Hassington Wood	Former policies
7446, 7447, 7546,	14	Charterhall House, Charterhall Wood	Policies, plantation
7547, 7647			
7645, 7646	15	Charterhall Aerodrome	Grassland
7547, 7548, 7648	16	Sisterpath	Riverside
7641	17	Eccles	Ruderal
7741	18	Eccles Pools	Former kettlehole lakes
7649, 7749	19	Fogo, Caldra	Riverside
7840	20	Bishop's Bog (Fernyrig Bog)	Mire, part drained
7843	21	Anton's Hill	Policies
7844, 7944	22	Leitholm	Ruderal
7940	23	Birgham Wood (see NT73)	Plantation on former moorland
7940		Horse Bog	Mire, part drained
7841, 7941	25	Fernyrig, Paxton Wood, Crown Gorse	Plantations on former moorland
7849, 7949	26	Cairns Mill	Riverside
74	27	Sundry	Arable habitats
74		Sundry	Sundry habitats

Site Register NT74 Greenlaw

1. Hume Mill, 7040, Habitat fine ♥♥♥

Grassland on intrusive rocks

S	Rare or scarce species	Popul ⁿ	GR-NT	10m	Date	Rec ^{der}	Comment
	Cerastium		707406		1998	MEB	
	semidecandrum						
	Dianthus deltoides	Large	707406		1998	MEB	
	Montia fontana subsp.		707406		1998	MEB	
	chondrosperma						
	Myosotis ramosissima		707406		1998	MEB	
	Scleranthus annuus		7040		1998	DJMcC	
	Trifolium striatum		707406		1998	MEB	
	Vicia lathyroides		707406		1998	MEB	

Selected axiophytes: *Helianthemum nummularium*, 707406, *Lamium amplexicaule*, 707406, *Saxifraga granulata*, 707406, *Stellaria pallida*, 707406

Other axiophytes: Aira caryophyllea, Alchemilla filicaulis subsp. vestita, Carex caryophyllea, Conopodium majus, Geum rivale, Helictotrichon pratense, Iris pseudacorus, Koeleria macrantha, Ranunculus bulbosus, Thymus polytrichus, Trifolium medium, Vulpia bromoides

2. Hume Castle, 7041, Habitat moderately good in part ♥

Grassland on intrusive rocks

S	Rare or scarce species	Popul ⁿ	GR-NT	10m	Date	Rec ^{der}	Comment
	Cerastium		704413		1998	MEB	Habitat much degraded by added
	semidecandrum						nitrogen
	Geranium pusillum		705414		1998	DW	Wood
	[Malva neglecta]		705414		1998	DW	Wood, naturalised
	Scleranthus annuus		705414		1983	MEB	
	Vicia lathyroides	Modest	704413	17	2006	MEB	On ledges

Selected axiophytes: *Lamium amplexicaule*, 704413, *Saxifraga granulata*, 705414, *Stellaria pallida*, 704413, 704419

Former rare or scarce species: *Myosotis ramosissima*, 7041, 1956, Miss H M Brown, *Trifolium striatum*, 7041, 1965, Miss J Blance

3. Hume Craigs, east section, 7041, Habitat good in part ♥♥

Grassland on intrusive rocks

S	Rare or scarce species	Popul ⁿ	GR-NT	10m	Date	Rec ^{der}	Comment
	Catabrosa aquatica		7041		1998	DW,	Wood
						DJMcC	
	Cerastium		7041		1998	DW,	Wood
	semidecandrum					DJMcC	
	[Geranium lucidum]		705415	21	2007	MEB	Introduction
	Montia fontana subsp.	Large	701417	25	2007	MEB	
	chondrosperma						
			701417	26	2007	MEB	
		Modest	702414	98	2006	MEB	
			702417	82	2007	MEB	
	Scleranthus annuus	One	702414	98	2006	MEB	
		Small	704414	07	2006	MEB	
	Sherardia arvensis		7041		1998	DW,	Wood
						DJMcC	
	Trifolium striatum	Small	7041		1998	DW,	Wood
						DJMcC	
	Vicia lathyroides	Small	702414	98	2006	MEB	
		Small	703414	87	2006	MEB	Near top of rocks, rather acid habitat
							with Rumex acetosella
	Viola tricolor subsp.		7041		1998	DW,	Wood
	tricolor					DJMcC	

Selected axiophytes: *Festuca filiformis*, 7041, *Lamium amplexicaule*, 7041, *Rosa rubiginosa*, 7041, *Saxifraga granulata*, 700417, 704414, *Stellaria pallida*, 700417, 701417, 703417, *Viola lutea*, 7041

Other axiophytes: Carex caryophyllea, Carex flacca, Conopodium majus, Dactylorhiza purpurella, Helictotrichon pratense, Koeleria macrantha sens. lat., Lychnis flos-cuculi, Ranunculus bulbosus, Thymus polytrichus

Intrusive neophytes: Allium paradoxum, near houses, Hyacinthoides x massartiana, near houses

Former rare or scarce species: Sedum villosum, 7041, 1872, J Hardy, formerly grew here

4. Rumbleton Burn (see NT64), 7045, Habitat moderately good ♥

Wet meadow, heath, disused railway

5. Greenlaw, Greenlaw Dean, south end, 7045, 7046, 7145, 7146, Habitat fragmentary

Ruderal, riverside, grassland

S	Rare or scarce species	Popul ⁿ	GR-NT	10m	Date	Rec ^{der}	Comment
	Genista anglica		7046		1990	PSL,	Lusby, top of bank, south side slopes
						COB	
*	Ranunculus circinatus x		711457		2005	MEB	
	fluitans						
*			712457		2005	MEB	
*			712458		2005	MEB	
*			714459		2005	MEB	
*			714460		2005	MEB	
*			717460	31	2005	MEB	
	Viburnum opulus		7146		1997	MEB	Planted

Selected axiophytes: *Berula erecta*, 708460, 716460, *Geranium sylvaticum*, 7046, *Helianthemum nummularium*, 7046, *Polygala vulgaris*, 704466, [*Prunus padus*], 705465, planted, *Saxifraga granulata*, 7046

Other axiophytes: Anemone nemorosa, Carex acutiformis, Festuca pratensis, Geum rivale, Iris pseudacorus, Linum catharticum, Luzula pilosa, Lychnis flos-cuculi, Mercurialis perennis, Phyllitis scolopendrium, Polystichum aculeatum, Stellaria holostea, Thymus polytrichus, Veronica scutellata

Intrusive neophytes: Allium paradoxum, Heracleum mantegazzianum, Rhododendron ponticum, Rosa rugosa

Former rare or scarce species: [*Geranium lucidum*], 7045, 1969, AGL, Old Red Sandstone scaurs near bridge, *Ranunculus circinatus*, 7046, 1973, NTHH, 7146, 1973, NTHH

6. Greenlaw Dean Pond, 7047, Habitat fragmentary

Pond

S	Rare or scarce species	Popul ⁿ	GR-NT	10m	Date	Rec ^{der}	Comment
	Potamogeton		704470		1998	MEB	
	obtusifolius						

7. Greenlaw Moor, Flourishwalls Burn, Hule Moss, Kyles Hill, 7047, 7048, 7049, 7147, 7148, 7149, 7248, 7249, 7349 Habitat good in part ♥♥

Moorland, flushes, reservoir

S	Rare or scarce species	Popul ⁿ	GR-NT	10m	Date	Rec ^{der}	Comment
*	Blysmus compressus	_	701496	24	2000	MEB	Moorland flush with Briza media
*			702496	94	2000	MEB	Moorland flush with <i>Pinguicula vulgaris</i>
*			720485		1998	JW, RWMC	Waddell
*	Dactylorhiza incarnata		720485		1995	MEB	
*	Eleocharis quinqueflora		720485		1995	MEB	
*	Euphrasia micrantha		718489		1998	JW, RWMC	Waddell
*	Euphrasia scottica		719485		1998	JW, RWMC	Waddell
*			720485		1995	MEB	
*	Genista anglica	Ten	706485		2002	AMcB	McBride, Heriots Dyke, on dyke east of disused rifle range
*	Lythrum portula	Modest	719493		1998	JW, RWMC	Waddell, moss east of Hule Moss
*	Platanthera bifolia	Two	719487		2000	COB	Flush with <i>Dactylorhiza fuchsii</i> and <i>D. maculata</i>
*	Sagina nodosa	Large	720485		2002	MEB, PFB	
*	Selaginella selaginoides		720485		1995	MEB	

Selected axiophytes: *Berula erecta*, 7049, *Carex curta*, 713490, 718492, *Hydrocotyle vulgaris*, 7149, *Parnassia palustris*, 720485, *Pinguicula vulgaris*, 720485

Other axiophytes: Achillea ptarmica, Alchemilla filicaulis subsp. vestita, Briza media, Carex caryophyllea, Carex flacca, Carex hostiana, Carex pulicaris, Carex viridula subsp. brachyrrhyncha, Erica tetralix, Festuca pratensis, Galium uliginosum, Geum rivale, Helictotrichon pubescens, Isolepis setacea, Linum

catharticum, Luzula pilosa, Lychnis flos-cuculi, Oreopteris limbosperma, Potentilla palustris, Ranunculus aquatilis, Thymus polytrichus, Triglochin palustre, Valeriana dioica, Veronica scutellata

Former rare or scarce species: *Filago vulgaris*, 7349, 1956, AGL, on moor, *Listera cordata*, 7149, 1960, AGL, *Listera ovata*, 7248, 1963, DGL, *Lycopodium clavatum*, 7148, 1838, Dr C Stuart, *Lythrum portula*, 721488, 1952, G Grahame, *Sagina nodosa*, 721488, 1952, G Grahame, *Sedum villosum*, 721488, 1952, G Grahame

8. Woodheads Strip, Blaeberry Plantation, 7248, 7249, 7349, Habitat fragmentary

Plantation on former moorland

S	Rare or scarce species	Popul ⁿ	GR-NT	10m	Date	Rec ^{der}	Comment
	Pyrola minor	4x3m	734496	66, 99	2009	MEB	Mossy ground under beech with
							bilberry, also at passing place, shoots coming up through gravel
			737498	28,	2009	MEB	Mossy bank under beech and oak
				38, 39			

Selected axiophytes: Geranium sylvaticum, 729491

Former rare or scarce species: *Lycopodium clavatum*, 7349, 1952, AGL, *Pyrola media*, 7249, 1853, Dr G Johnston

9. Lambden Burn, 7241, 7341, 7342, Habitat fragmentary

Burnside grassland

Other axiophytes: Senecio aquaticus, Trifolium medium

10. Rowchester House, 7343, 7344, Habitat fragmentary

Policies

Other axiophytes: Galium odoratum, Geum rivale, Iris pseudacorus, Veronica montana

Intrusive neophytes: Doronicum pardalianches, Fallopia japonica, Rhododendron ponticum, Symphoricarpos albus

11. Lintmill Bridge, 7246, 7346, 7446, 7447, Habitat moderately good ♥

Grassland on intrusive rocks, riverside, disused railway

S	Rare or scarce species	Popul ⁿ	GR-NT	10m	Date	Rec ^{der}	Comment
	Cerastium semidecandrum		7246		1996	PSL	Lusby
	Dianthus deltoides	20	731462	88, 89, 99	2005	MEB	Rock outcrop
		Five	732463	14	2005	MEB	Railway cutting, rock outcrop, at very top of bank
	[Geranium lucidum]		734464		1994	PSL	Lusby, probable introduction
	Plantago media	Twelve	734464	71	2005	MEB	With Dactylorhiza sp.
	Rumex conglomeratus		7346		2004	RVL, TJP	
	Spergularia rubra		7346		1997	ML	Little, disused railway, on cinders
	Trifolium arvense		731462	88	2005	MEB	

Selected axiophytes: *Anthyllis vulneraria*, 731462, 732463, *Berula erecta*, 7346, *Carex riparia*, 7346, *Knautia arvensis*, 734464, *Menyanthes trifoliata*, 7246, *Saxifraga granulata*, 7346, *Silene vulgaris*, 731463

Other axiophytes: Aira caryophyllea, Ajuga reptans, Briza media, Carex acutiformis, Carex flacca, Conopodium majus, Dactylorhiza fuchsii, Dactylorhiza purpurella, Galium uliginosum, Geum rivale, Helictotrichon pratense, Iris pseudacorus, Koeleria macrantha, Leontodon hispidus, Linum catharticum, Ononis repens, Ranunculus bulbosus, Rhinanthus minor, Stellaria holostea, Thymus polytrichus, Trifolium medium, Vulpia bromoides

Intrusive neophytes: Sedum album

Former rare or scarce species: Filago vulgaris, 7349, 1952, AGL, roadside

12. Marchmont, Howe Burn, upper section, 7347, 7348, 7448, 7548, 7549, 7649, Habitat moderately good in part ♥

Policies, wetland, grassland

S	Rare or scarce species	Popul ⁿ	GR-NT	10m	Date	Rec ^{der}	Comment
	Blysmus compressus	Small	742488		1998	MEB,	Stewart
						OMS	
	Veronica polita		744484		1998	MEB	Walled garden

Charophytes: Chara globularis/virgata agg., 754490, 1998, MEB, recorded as C. globularis, pond, large colony

Selected axiophytes: *Carex paniculata*, 755492, *Equisetum sylvaticum*, 755492, 761495, *Geranium sylvaticum*, 747486, *Lamium amplexicaule*, 744484, walled garden, *Lamium confertum*, 744484, walled garden, *Saxifraga granulata*, 7549

Other axiophytes: Ajuga reptans, Alchemilla filicaulis subsp. vestita, Allium ursinum, Brachypodium sylvaticum, Briza media, Bromopsis ramosa, Carex disticha, Carex flacca, Conopodium majus, Crepis paludosa, Dactylorhiza fuchsii, Festuca pratensis, Galium uliginosum, Geum rivale, Hypericum hirsutum, Iris pseudacorus, Isolepis setacea, Leontodon hispidus, Linum catharticum, Lychnis flos-cuculi, Lysimachia nemorum, Mercurialis perennis, Oreopteris limbosperma, Phyllitis scolopendrium, Sanicula europaea, Stellaria holostea, Trifolium medium, Triglochin palustre, Valeriana dioica, Valeriana officinalis

Intrusive neophytes: Rhododendron ponticum

13. Hassington Wood, 7441, Habitat fragmentary

Former policies [with Tulipa sylvestris long-naturalised]

Intrusive neophytes: Allium paradoxum

14. Charterhall House, Charterhall Wood, 7446, 7447, 7546, 7547, 7647, Habitat fragmentary

Policies, plantation

Other axiophytes: Ajuga reptans, Carex flacca, Crepis paludosa, Lychnis flos-cuculi, Senecio aquaticus

Intrusive neophytes: Crocosmia x crocosmiiflora, Rhododendron ponticum, Symphoricarpos albus

15. Charterhall Aerodrome, 7645, 7646, Habitat fragmentary

Grassland [only visited out of season]

16. Sisterpath, 7547, 7548, 7648, Habitat moderately good ♥ Riverside

S	Rare or scarce species	Popul ⁿ	GR-NT	10m	Date	Rec ^{der}	Comment
	[Malva moschata]		7547		1998	MEB,	Muscott, probable introduction
						JM	_

Selected axiophytes: Agrimonia eupatoria, 7547, Carex paniculata, 7547, Chrysosplenium alternifolium, 754478, Saxifraga granulata, 753478, 757479

Other axiophytes: Alchemilla filicaulis subsp. vestita, Brachypodium sylvaticum, Conopodium majus, Dactylorhiza fuchsii, Festuca gigantea, Geum rivale, Hypericum hirsutum, Iris pseudacorus, Leontodon hispidus, Ranunculus aquatilis, Rhinanthus minor, Trifolium medium, Valeriana officinalis

Intrusive neophytes: Allium paradoxum, Symphoricarpos albus

Former rare or scarce species: Scutellaria galericulata, 7548, 1956, Miss H M Brown

17. Eccles, 7641, Habitat fragmentary

Ruderal

Intrusive neophytes: Doronicum pardalianches, Hyacinthoides x massartiana

18. Eccles Pools, 7741, Habitat fragmentary

Former kettlehole lakes

S	Rare or scarce species	Popul ⁿ	GR-NT	10m	Date	Rec ^{der}	Comment
	Carex vesicaria		771413		1979	COB,	
						MEB	

Selected axiophytes: Carex riparia, 771413, 771415, Solanum dulcamara, 771413

Other axiophytes: Alisma plantago-aquatica, Carex disticha, Geum rivale, [Quercus petraea], planted, Trifolium medium

19. Fogo, Caldra, 7649, 7749, Habitat fragmentary

Riverside

S	Rare or scarce species	Popul ⁿ	GR-NT	10m	Date	Rec ^{der}	Comment
	[Carex pendula]		773494		1998	MEB	Introduction
*	Ranunculus circinatus x fluitans		772492	19	2005	MEB	
*			773493	99	2005	MEB	
*			774494	72	2005	MEB	
*	Sparganium emersum		7649		1995	AC	Cooney, as 769491, but this seems to be site centroid

Selected axiophytes: Campanula latifolia, 7649

Other axiophytes: Allium ursinum, Anemone nemorosa, Brachypodium sylvaticum, Galium odoratum, Mercurialis perennis, Phyllitis scolopendrium

Intrusive neophytes: Crassula helmsii, ornamental pond, Hyacinthoides x massartiana

Former rare or scarce species: Ranunculus circinatus, 7749, 1973, NTHH

20. Bishop's Bog (Fernyrig Bog), 7840, Habitat moderately good ♥ Mire, part drained

Selected axiophytes: Carex riparia, 785405, Salix pentandra, 7840, Solanum dulcamara, 7840

Other axiophytes: Alisma plantago-aquatica, Dryopteris carthusiana, Geum rivale, Iris pseudacorus

Intrusive neophytes: Heracleum mantegazzianum

Former rare or scarce species: *Hippuris vulgaris*, 7840, 1831, Dr R D Thomson, *Listera ovata*, 780400, 1979, COB, MEB, *Oenanthe aquatica*, 7840, 1838, Rev T Knight, *Potamogeton coloratus*, 7840, 1838, Dr R D Thomson, *Potamogeton gramineus*, 7840, 1829, Dr R D Thomson, *Potentilla anglica*, 7840, 1831, Dr R D Thomson, *Ranunculus lingua*, 7840, 1834, Dr R D Thomson, *Rumex conglomeratus*, 7840, 1979, COB, MEB, *Sagina nodosa*, 7840, 1845, Dr R D Thomson, *Samolus valerandi*, 7840, 1834, Miss E Bell, *Schoenoplectus lacustris*, 7840, 1834, Dr R D Thomson, *Utricularia vulgaris sens*. *lat.*, 7840, 1834, Dr R D Thomson

21. Anton's Hill, 7843, Habitat fragmentary

Policies

S	Rare or scarce species	Popul ⁿ	GR-NT	10m	Date	Rec ^{der}	Comment
	Milium effusum		784434		1999	MEB	Probable well-naturalised
							introduction, associated with Luzula
							luzuloides

Other axiophytes: Allium ursinum, Brachypodium sylvaticum, Conopodium majus, Galium odoratum, Geum rivale, Hyacinthoides non-scripta, Iris pseudacorus, Polystichum aculeatum

Intrusive neophytes: Symphoricarpos albus

Former rare or scarce species: *Cirsium heterophyllum*, 7843, 1853, Miss E Bell, Miss A Hunter, *Galium boreale*, 7843, 1834, Miss E Bell, *Galium mollugo*, 7843, 1834, Miss A Hunter, Miss E Bell, field near, *Senecio erucifolius*, 7843, 1831, Dr R D Thomson

22. Leitholm, 7844, 7944, Habitat fragmentary

Ruderal

Selected axiophytes: Solanum dulcamara, 7844

23. Birgham Wood, 7940 (see NT73), Habitat good in part ♥♥

Plantation on former moorland

24. Horse Bog, 7940, Habitat moderately good ♥

Mire, part drained

Selected axiophytes: Carex riparia, 7940

Other axiophytes: Crepis paludosa, Geum rivale

Former rare or scarce species: Listera ovata, 7940, 1979, COB, MEB

25. Fernyrig, Paxton Wood, Crown Gorse, 7841, 7941, Habitat fragmentary Plantations on former moorland

[No relevant species data held]

26. Cairns Mill, 7849, 7949, Habitat fragmentary

Riverside

S	Rare or scarce species	Popul ⁿ	GR-NT	10m	Date	Rec ^{der}	Comment
*	Ranunculus circinatus x		7949		2004	RVL,	
	fluitans					TJP	

Other axiophytes: Iris pseudacorus

Former rare or scarce species: Potamogeton pusillus, 7949, 1973, NTHH

27. Sundry arable habitats NT74, Habitat fragmentary

Selected axiophytes: *Anagallis arvensis*, 715475, A6105, Marchmont, 776424, Orange Lane, beans, 7840, Bishop's Bog, near, *Galeopsis speciosa*, 704434, Hume Castle, rape near, *Lamium amplexicaule*, 7246, Lintmill, near, 7648, Sisterpath, near, 788453, Kames West Mains, *Lamium confertum*, 7648, Sisterpath, near, 709415, Hume, near, 719462, Greenlaw, near, 737437, Cowrig, 782485, Fogorig, near, 783447, Leitholm, near, 784425, Grizlerig, near, 789439, Leitholm, broccoli field, *Lamium hybridum*, 782485, Fogorig, near, 789439, Leitholm, broccoli field

Former rare or scarce species: *Persicaria lapathifolia*, 7749, 1967, Mrs E O Pate, Caldra, *Silene noctiflora*, 7940, 1959, I McWhan, Horse Bog, near

28. Sundry NT74, Habitat fragmentary

Rare or scarce species	Popul ⁿ	GR-NT	10m	Date	Rec ^{der}	Comment
[Lactuca virosa]		788417		1999	MEB	Puncheon Bridge, casual
Spergularia rubra		7045		2000	MEB	A6105 between Gordon and
						Greenlaw
	15m	722486		1998	RWMC	A6105, Flourishwalls Plantation
Vicia sativa subsp. segetalis		788417		1999	MEB	Puncheon Bridge

Selected axiophytes: Agrimonia eupatoria, 756410, Eccles, near

Former rare or scarce species: *Galium boreale*, 7442, 1831, Dr R D Thomson, Hardacres, bog south of, *Genista tinctoria*, 7841, 1831, Rev A Baird, Whiterig, near Eccles, *Hypericum humifusum*, 7742, 1834, Dr R D Thomson, Bankhead Wood, Eccles, *Listera ovata*, 7442, 1845, Dr R D Thomson, Hardacres, 777401, 1979, MEB, Bishop's Bog, near, *Nuphar lutea*, 7845, 1831, Dr R D Thomson, Kames, pond at, introduced, *Pyrola minor*, 7742, 1883, J Hardy, Orange Lane, Bankhead wood, *Senecio erucifolius*, 7742, 1831, Dr R D Thomson, Orange Lane, roadside south of, 7842, 1845, Dr R D Thomson, Grizelrig, *Sherardia arvensis*, 7948, 1939, WFS Berwickshire County Botanical Record, Ryslaw, *Torilis nodosa*, 7949, 1882, Dr C Stuart, Bogend, on a bridge, *Trollius europaeus*, 7442, 1834, Dr R D Thomson, Hardacres, bog south of

NT75 Duns (resurveyed 2008)

Hectad Description

Overview

All of the hectad NT75 is in Berwickshire. It lies between 75m on the Whiteadder Water below Cumledge and 360m at Hardens Hill.

This is a geologically diverse hectad. While the Upper Old Red Sandstone underlies the larger part of the hectad, there are acid Silurian rocks to the northwest towards Ellemford Bridge and Carboniferous sandstones to the east below Preston on the Whiteadder Water and between Gavinton and Nisbet Hill to the southeast. Intrusive rocks form prominent features at Harelaw Craigs, with its recently-closed road-stone quarry, at Cockburn Law continuing across the Whiteadder to Stoneshiel Hill, at Kyles Hill by Greenlaw Moor and most notably at Dirrington Great Law.

The botanical interest reflects this geological diversity and the species list is the richest for any Berwickshire hectad away from the coast. Nevertheless the habitats are mainly fragmented or, in the case of moorland, much degraded. The moorland, generally species-poor, contains pockets with unexpectedly rich communities. Of considerable local interest are the modest woodland remnants, along the Langton Burn, a few of the other burns and the Whiteadder. Further botanical interest in found in the policies of Duns Castle, most of which are generously made open to the public.

Although Duns is the county town of Berwickshire there is little industrial activity and the ruderal habitats around the town are limited, while the spoil heaps at Harelaw Craigs quarry have modest interest only. Given the variety of soils, the scarcer arable weeds are surprisingly weakly represented.

Habitats

Moorland habitats include part of Greenlaw Moor. The moor itself is burnt with obsessive rigour and has lost almost all its diversity. The only redeeming feature is Polwarth Moss which has what is probably the largest colony of *Salix repens* in Berwickshire. However the area to the west of the Greenlaw Kaims at Cleckinshaw is a network of burns and flushes at the site of a former glacial lake with *Blysmus compressus* by the Fangrist Burn (an outlier of the main colonies downstream) and *Carex dioica*, *Dactylorhiza incarnata*, *Eleocharis quinqueflora*, *Euphrasia scottica*, *Sagina nodosa*, and *Selaginella selaginoides* in the flushes where *Parnassia palustris* is rather fine. The burns have *Berula erecta*, *Ranunculus trichophyllus* and *Veronica x lackschewitzii*. To the north of Bedshiel there is a colony of *Cirsium heterophyllum* by the Kettleshiel Burn.

At the foot of Dirrington Great Law there are springs beside the burn at Dronshiel. Here *Apium inundatum* still prospers at the spring-head with the charophyte *Chara globularis/virgata agg.* but other species, including *Sedum villosum*, have been lost to drainage. The hill itself, of which only part is in the hectad, has an extensive colony of *Vaccinium vitis-idaea*. Hardens Hill and Langton Edge have lost their moorland to forestry but *Lycopodium clavatum* occurs by the tracks. Just to the north an area of good moorland does survive. This is grazed by sheep and cattle and had a much more diverse flora than Greenlaw Moor but suffered an unfortunate fire in 2007. *Empetrum nigrum* was particularly plentiful. Below the moor there are a series of deep cleughs through the Old Red Sandstone conglomerate. Here at Hells Cleugh, Cat Cleugh, Rams Cleugh and by the White Burn are a very fine series of flushes with abundant *Pinguicula vulgaris* and frequent *Parnassia palustris*. *Carex dioica* and *Selaginella selaginoides* are quite well represented with *Euphrasia scottica* and a

very little *Eriophorum latifolium* and *Narthecium ossifragum*. Similar habitat occurs by the Back Burn above The Hardens, but its extent and diversity are much more modest.

Hen Toe Bog is drained and planted with conifers but *Lycopodium clavatum* and a single plant of *Diphasiastrum alpinum* have colonised the tracksides. Cockburn Law has but limited heather and no species of individual interest are known there. The former moorland east from Stoneshiel Hill along Bunkle Edge is all ploughed or planted.

Wetland habitats other than the moorland flushes and the riversides are few. Part of the *Trollius europaeus* site at Crook Burn, Dyeshaugh, falls in the hectad and there is modest interest by the Howe Burn with *Berula erecta* and *Solanum dulcamara*. The Hen Poo at Duns Castle is an artificial lake on a former wetland site where the main species of interest may all be introductions. These include *Acorus calamus, Nuphar lutea, Ranunculus lingua, Schoenoplectus lacustris, Typha angustifolia* and *T. latifolia*. The pondweeds are inadequately surveyed, as the water's edge is treacherous with a floating mat of vegetation where *Menyanthes trifoliata* and *Potentilla palustris* flourish.

First and foremost among the **woodland** and riverside sites are Langtonlees Cleugh and the woodlands down the Langton Burn to Gavinton. At Langtonlees there has been much habitat loss over the years and the moorland, grassland and extensive flush system are all but destroyed with *Carex pallescens* up the Wellcleugh Burn almost the only locally scarce species that may survive, though it could not be refound in 2008. The cleugh itself is still delightful but is just a narrow strip in a deep gorge. The birch, oak, ash and elm are accompanied by *Populus tremula* and *Prunus padus* and a wide range of herbaceous plants including *Cirsium heterophyllum, Gymnocarpion dryopteris, Melica uniflora* and *Rubus saxatilis*. However it is the commoner species like *Allium ursinum, Anemone nemorosa, Geranium sylvaticum, Mercurialis perennis* and *Primula vulgaris* present in a varied succession of micro-habitats that gives the cleugh its character. The woodlands lower down the burn are considerably modified but retain areas with a good ground flora. *Carex remota* is occasional while *Campanula latifolia, Chrysosplenium alternifolium, Equisetum sylvaticum* and *Polystichum aculeatum* are more frequent. *Doronicum pardalianches* is invasive downstream of the ruins of Langton House. The same type of woodland, though more modified, occurs below Gavinton.

Duns Castle has extensive woodland that has been managed in small blocks for many years and is much more varied than most plantations. The Oxendean Burn has carpets of *Allium ursinum* though the *Ulmus glabra* once associated with it is much reduced. Elsewhere in the woods several colonies of *Pyrola minor* are found. It occurs most typically under beech, but one colony is just under a bench seat by a woodland walk and another on a series of steps along the walkway. *Geranium sylvaticum* is widespread but *Equisetum sylvaticum* is scarce while *Milium effusum* and *Poa chaixii* are naturalised introductions. The *Carex sylvatica* found with these two grasses and elsewhere could be native or introduced or both.

There are a series of woodland fragments by the Whiteadder Water. At Hoardweel there is extensive juniper scrub but the former moorland-edge setting has been lost so, although the bushes themselves are impressive, the habitat as a whole is not. Good woodland occurs near the river between Cockburn and Cockburn Mill Ford. A small dean at Cockburn has abundant *Hyacinthoides non-scriptus* while the riverside has *Campanula latifolia*, *Chrysosplenium alternifolium*, *Geranium sylvaticum*, *Prunus padus*, *Saxifraga granulata*, *Solidago virgaurea* and *Stellaria nemorum*. Similar fragments are found at Almaheart and near Preston Bridge. At Cumledge the soils change to the Carboniferous and *Elymus caninus* is remarkably plentiful but otherwise the flora is similar. The *Malva moschata* on the river gravels at Cumledge is probably an introduction. *Doronicum pardalianches* is invasive along all the banks of the Whiteadder that fall

in the hectad often with *Claytonia sibirica* and *Symphytum tuberosum*. *Myrrhis odorata* is quite frequent in woodland and riverside habitats.

Only a short stretch of the Blackadder at Nisbet Hill falls in the hectad. Here the **aquatic** hybrid *Ranunculus circinatus x fluitans* occurs with *Berula erecta* and the naturalised *Butomus umbellatus*.

Grassland habitats away from the moorland edges are just fragments by the riverside and road verges. *Helianthemum nummularium* is occasional on knowes by the Whiteadder while *Knautia arvensis* is known only on a road verge near Peelrig. There is a colony of *Viola lutea* at the hill fort at Raecleugh Hill Head, all with the yellow flowers usual in Berwickshire.

Given the variety of soils, **arable weeds** are weakly represented. *Galeopsis speciosa* and *Lamium amplexicaule* are scarce while *Lamium confertum* is more widespread.

Ruderal habitats around the town of Duns support *Aethusa cynapium* and *Fumaria officinalis subsp. wirtgenii*. Gavinton boasts *Montia fontana subsp. chondrosperma* on the path to the church and *Veronica agrestis* and *V. polita* in gardens. Of the neophytes *Allium paradoxum* is now widespread around Duns and by the Whiteadder below Preston, *Pseudofumaria lutea* is long-established on walls at Duns and has recently been joined there by *Buddleja davidii*. *Reseda luteola* is plentiful in Harelaw Craigs quarry.

Recent game crops have included Melilotus alba and M. officinalis near Grueldykes.

The **roadsides** have the usual halophytes, *Atriplex prostrata, Puccinellia distans* and *Spergularia marina*, and also *Juncus ambiguus* with *Sagina maritima* along the B6456 near Bedshiel.

GR - NT Ref Site **Habitats** 7050, 7051 Glacial kaims, burns and **1** Greenlaw Kaims and Burns, east wetland (former glacial lakes) section (Cleckinshaw) 7051, 7052 Flushed burnsides 2 Kettleshiel Burn 7055, 7056 3 Dronshiel, east section Springs and burnsides 4 Crook Burn, Dyeshaugh, east Burnsides with strong spring line 7058 section 7151 5 Foul Burn Bridge Flushes, much drained 7050, 7051, 7150, Greenlaw Moor and Kyles Hill, Moorland, much degraded, with 6 a small intact peat bog at 7151, 7250, 7250, north section Polwarth Moss 7350 7054, 7055 7 **Dirrington Great Law, east section** Heather moor on volcanic outcrop, intensively managed by muirburn 7352, 7353, 7452, Langtonlees Flushed grassland and heath, 8 7552, 7553 cleugh woodland, modified dean woodland 7354, 7454 9 Hardens Hill Moorland edge, part forested, and burnside Series of base-rich flushes in 7354, 7355, 7454, 10 Hells Cleugh 7455 cleughs 7454, 7555 11 Langton Edge Forestry on former moorland 7459, 7460, 7560 Hen Toe Bog (part NT76) Forestry on former moorland 12 Gavinton Burnside woodland and ruderal 13 7652 7653, 7654, 7753, Harelaw Craigs 14 Grassland and rocky knowes, now quarried and part forested 7754 7659 15 Cockburn Law Moorland, moorland edge, rocky knowes, now much modified 7750 16 Howe Burn, lower section Burnsides and wetland Policies including artificial loch, 7754, 7755, 7854, **Duns Castle** 17 dean woodland and forestry 7855 7658, 7757, 7758, 18 **Cockburn Mill** Rocky riverside with woodland, wetland and grassy knowes 7759 7853, 7854, 7953 19 Roadside verges, ruderal Duns Riverside and woodland 7856 20 **Preston Bridge** Almaheart, Primrose Hill Riverside (formerly also 7857 21 grassland and wetland) 7859, 7959 22 Hoardweel Juniper scrub on burnside banks 7950, 7951 Riverside 23 Nisbet Hill Riverside woodland 7956 24 Cumledge 7957, 7958, 7959 25 Preston Former grassland, moorland Arable habitats 75 26 Sundry 75 27 Sundry Sundry habitats

Index of Sites NT75 Duns

Site Register NT75 Duns

1. Greenlaw Kaims and Burns, east section (Cleckinshaw), 7050, 7051, Habitat good in part ♥♥

Glacial kaims, burns and wetland (former glacial lakes), drained in part to leave flushed grassland

S	Rare or scarce species	Popul ⁿ	GR-NT	10m	Date	Rec ^{der}	Comment
*	Blysmus compressus	7x1m	700500	17	2008		Ledge by Fangrist Burn
*	Carex dioica	Few	700502	57	2008	MEB	Flush
*	Dactylorhiza incarnata subsp. incarnata	Three	700502	56, 68	2008	MEB	Flush
*	Dactylorhiza incarnata subsp. pulchella	One	700502	56	2008	MEB	Flush
*	Eleocharis quinqueflora		701503		1990	MEB	
*	Euphrasia scottica	Few	700502	57	2008	MEB	
	-	Few	703507	81	2008	MEB	Spring
	Potamogeton pusillus		707513		2002	MEB	Polwarth Moss Burn Pond
*	Sagina nodosa	Few	703507	81	2008	MEB	One flower seen
*			704506		1990	MEB	
*	Selaginella selaginoides	Few	700502	56	2008	MEB	Flush
	Veronica catenata		700502		1990	MEB	May be hybrid
			700515		1989	MEB	May be hybrid, Kettleshiel Burn
			701512		1989	MEB	May be hybrid, Kettleshiel Burn
*			703507		1990	MEB	May be hybrid
*			704507		1987	MEB	May be hybrid, spring and ditch
*			704508		1987	DW	Walton, may be hybrid
*	Veronica x lackschewitzii		703507	91	2002	MEB	
*			703511	15	2002	MEB	Polwarth Moss Burn

Selected axiophytes: *Berula erecta*, 7050, *Helianthemum nummularium*, 701501, 703501, *Menyanthes trifoliata*, 705507, *Parnassia palustris*, 700502, 700503, 701503, 702503, *Pedicularis palustris*, 700505, 702506, 702507, 703507, 705508, *Pinguicula vulgaris*, 700502, *Ranunculus trichophyllus*, 700500, 701502, *Salix repens*, 7050

Other axiophytes: Achillea ptarmica, Briza media, Callitriche hamulata, Carex acutiformis, Carex disticha, Carex flacca, Carex hostiana, Carex pulicaris, Carex viridula subsp. brachyrrhyncha, Conopodium majus, Dryopteris carthusiana, Erica tetralix, Festuca pratensis, Galium uliginosum, Geum rivale, Helictotrichon pubescens, Iris pseudacorus, Leontodon hispidus, Luzula pilosa, Potentilla palustris, Ranunculus aquatilis, Thymus polytrichus, Triglochin palustre, Valeriana dioica, Veronica scutellata

2. Kettleshiel Burn, 7051, 7052, Habitat fragmentary

Flushed burnsides

S	Rare or scarce species	Popul ⁿ	GR-NT	10m	Date	Rec ^{der}	Comment
	Cirsium heterophyllum	5x2m	700519	17	2008	MEB	West side of burn

Selected axiophytes: Callitriche hermaphroditica, 700518, 706522, Ranunculus trichophyllus, 700518, Salix repens, 7052

Other axiophytes: Briza media, Carex disticha, Galium uliginosum, Geum rivale, Helictotrichon pubescens, Linum catharticum, Rhinanthus minor, Triglochin palustre, Valeriana dioica

Former rare or scarce species: Sparganium emersum, 700518, 1989, MEB

3. Dronshiel, east section, 7055, 7056, Habitat fragmentary

Springs and burnsides, part drained

S	Rare or scarce species	Popul ⁿ	GR-NT	10m	Date	Rec ^{der}	Comment
	Apium inundatum	Good	703560	94	2004	MEB	Ditches in spring head
		Good	704560	03, 05	2004	MEB	Ditches in spring head

Charophytes: *Chara globularis/virgata agg.*, 704560, 10m cell 03, 2004, MEB, recorded as *C. globularis*, pools in spring head, fertile, modest colony

Other axiophytes: Achillea ptarmica, Alchemilla filicaulis subsp. vestita, Carex caryophyllea, Carex disticha, Conopodium majus, Festuca pratensis, Galium uliginosum, Leontodon hispidus, Lychnis floscuculi, Potentilla palustris

Former rare or scarce species: *Drosera rotundifolia*, 7055, 1956, H M Brown, [*Filago vulgaris*], 7055, 1950, F Brady, habitat unknown, *Gymnadenia conopsea*, 7055, 1956, H M Brown, [*Linnaea borealis*], 7056, 1891, H H Craw, pine plantation, [*Pyrola minor*], 7056, 1884, J Hardy, pine plantation, *Sagina nodosa*, 7055, 1960, F H Perring and BSBI party, *Sedum villosum*, 7055, 1950, F Brady, 7056, 1966, E O Pate

4. Crook Burn, Dyeshaugh, east section, 7058, Habitat good in part ♥♥

Burnsides with strong spring line

S	Rare or scarce species	Popul ⁿ	GR-NT	10m	Date	Rec ^{der}	Comment
*	Trollius europaeus	8 cells	701588		2008	MEB	Very wet bank

Other axiophytes: Ajuga reptans, Briza media, Carex disticha, Crepis paludosa, Festuca pratensis, Galium uliginosum, Helictotrichon pubescens, Iris pseudacorus, Leontodon hispidus, Linum catharticum, Trifolium medium

5. Foul Burn Bridge, 7151, Habitat lost

Flushes, much damaged by drainage

Other axiophytes: Alchemilla filicaulis subsp. vestita, Callitriche hamulata, Dryopteris carthusiana, Linum catharticum, Lychnis flos-cuculi, Potentilla palustris, Ranunculus aquatilis, Valeriana dioica, Veronica scutellata

Former rare or scarce species: Apium inundatum, 7151, 1960, AGL, Selaginella selaginoides, 7151, 1960, AGL

6. Greenlaw Moor and Kyles Hill, north section, 7050, 7051, 7150, 7151, 7250, 7250, 7350, Habitat moderately good in part ♥

Moorland much degraded by excessive muirburn, drainage and forestry, with a small intact peat bog at Polwarth Moss

S	Rare or scarce species	Popul ⁿ	GR-NT	10m	Date	Rec ^{der}	Comment
	Listera ovata		732506		1990	MEB	
*	Veronica catenata		720517		1990	MEB	Could be hybrid, occasional

Selected axiophytes: *Berula erecta*, 7051, *Equisetum sylvaticum*, 732504, *Gymnocarpium dryopteris*, 732503, *Pedicularis palustris*, 729503, *Ranunculus trichophyllus*, 702511, *Salix repens*, 704511, Greenlaw Kaims, 707510, 708510, 708511, 708512, 709510, 709511, 709512, 710511, Polwarth Moss, best colony in Berwickshire

Other axiophytes: Ajuga reptans, Callitriche hamulata, Carex flacca, Carex pulicaris, Dactylorhiza fuchsii, Erica tetralix, Galium uliginosum, Geum rivale, Iris pseudacorus, Isolepis setacea, Luzula pilosa, Lychnis flos-cuculi, Oreopteris limbosperma, Potentilla palustris, Trifolium medium

Intrusive neophytes: Fallopia japonica, quarry

Former rare or scarce species: Arctostaphylos uva-ursi, 7250, 1858, W Darnell, Diphasiastrum alpinum, 7250, 1885, J Hardy, Filago vulgaris, 7151, 1956, AGL, habitat unknown, Genista anglica, 7250, 1885, J Hardy, Gnaphalium sylvaticum, 7250, 1959, I McWhan, Listera cordata, 7250, 1968, E O Pate, Lycopodium clavatum, 7250, 1962, DGL, [Mycelis muralis], 7250, 1962, DGL, casual in quarry

7. Dirrington Great Law, east section, 7054, 7055, Habitat moderately good ♥

Heather moor on volcanic outcrop, intensively managed by muirburn

Selected axiophytes: Vaccinium vitis-idaea, 700548, 700549, 700550, plentiful

8. Langtonlees, 7352, 7353, 7452, 7552, 7553, Habitat excellent in part ********

Flushed grassland and heath at Wellcleugh Burn, degraded by drainage and tree planting, fine cleugh woodland at Langtonlees Cleugh, upper section, modified dean woodland at Langtonlees Cleugh, lower section, modified dean woodland at Langton Wood

S	Rare or scarce species	Popul ⁿ	GR-NT	10m	Date	Rec ^{der}	Comment
	Carex pallescens		738523		1990	MEB	Wellcleugh Burn
			744524		1990	MEB	Wellcleugh Burn
*	Carex remota	One	740522	47	2008	MEB	
*		Colony	745522	16	2008	MEB	Foot of rivulet
*	Cirsium heterophyllum	2x2m	741527	25	2008	MEB	Under Corylus
*	Melica uniflora	Large	739523	25, 36	2008	MEB	
*		Large	740522	17	2008	MEB	Steep bank
*	Ranunculus auricomus		738528		1992	DGL	Blackrig Burn
*			740523		1995	DGL	
*	Rubus saxatilis	Two	740522	37	2000	MEB	On ledges of wet cliff
*	Viburnum opulus		741523		1995	DGL	

Selected axiophytes: *Campanula latifolia*, 739524, 739525, 7452, 757529, *Carex paniculata*, 744524, *Chrysosplenium alternifolium*, 739524, 741525, 750526, 751530, *Equisetum sylvaticum*, 738529, 740528, 745522, *Geranium sylvaticum*, 7352, 7452, 751528, *Gymnocarpium dryopteris*, 739523, 739524, 740525, *Helianthemum nummularium*, 737529, 738528, *Orchis mascula*, 738528,

Populus tremula, 739523, *Prunus padus*, 739523, 740525, 755530, *Salix pentandra*, 741527, *Salix repens*, 738521, *Vicia sylvatica*, 7452

Other axiophytes: Achillea ptarmica, Adoxa moschatellina, Ajuga reptans, Alchemilla filicaulis subsp. vestita, Allium ursinum, Anemone nemorosa, Brachypodium sylvaticum, Briza media, Bromopsis ramosa, Carex acutiformis, Carex caryophyllea, Carex disticha, Carex flacca, Conopodium majus, Crepis paludosa, Dactylorhiza fuchsii, Dactylorhiza maculata, Erica tetralix, Festuca gigantea, Galium odoratum, Galium uliginosum, Geum rivale, Hyacinthoides non-scripta, Hypericum hirsutum, Iris pseudacorus, Leontodon hispidus, Linum catharticum, Luzula pilosa, Lychnis flos-cuculi, Lysimachia nemorum, Mercurialis perennis, Oreopteris limbosperma, Phyllitis scolopendrium, Polystichum aculeatum, Quercus petraea, Rhinanthus minor, Sanicula europaea, Stellaria holostea, Thymus polytrichus, Trifolium medium, Valeriana dioica, Valeriana officinalis, Veronica montana

Intrusive neophytes: Rhododendron ponticum, lower sections

Former rare or scarce species: *Botrychium lunaria*, 7352, 1931, A A Falconer, *Crepis mollis*, 7452, 1832, T Brown, *Euphrasia micrantha*, 7352, 1910, G C Druce, *Gymnadenia conopsea*, 7352, 1873, C Stuart, *Hypericum humifusum*, 7452, 1956, H M Brown, *Listera cordata*, 7353, 1916, G C Druce, *[Malva*

moschata], 7552, 1831, T Brown, introduction, Melica nutans, 7352, 1931, A A Falconer, Neottia nidusavis, 7452, 1953, AGL, Ophioglossum vulgatum, 7452, 1872, C Stuart, Phegopteris connectilis, 7452, 1958, DGL, Platanthera chlorantha, 7352, 1867, F Douglas, Pseudorchis albida, 7352, 1867, F Douglas, Pyrola minor, 7452, 1963, DGL, Sagina nodosa, 7352, 1886, C Stuart, Saxifraga hirculus, 7352, 1900, F R Tennant, Sedum villosum, 7352, 1872, C Stuart, [Sherardia arvensis], 7452, 1952, AGL, possibly arable adjacent

9. Hardens Hill, 7354, 7454, Habitat fragmentary

Moorland edge, part forested, and burnside

Selected axiophytes: *Ceratocapnos claviculata*, 741543, forestry ride, *Pinguicula vulgaris*, 747546, 748547, Back Burn

Other axiophytes: Ajuga reptans, Briza media, Carex disticha, Carex flacca, Crepis paludosa, Iris pseudacorus, Leontodon hispidus, Luzula pilosa, Mercurialis perennis, Oreopteris limbosperma, Sanicula europaea, Thymus polytrichus, Valeriana officinalis

Intrusive neophytes: Crocosmia x crocosmiiflora, near car park

Former rare or scarce species: *Botrychium lunaria*, 7354, 1956, H M Brown, *Lycopodium clavatum*, 7354, 1963, DGL, *Ulex gallii*, 7354, 1967, E O Pate

10. Hells Cleugh, 7354, 7355, 7454, 7455, Habitat fine *******

Series of base-rich flushes in cleughs cut into Old Red Sandstone conglomerate

S	Rare or scarce species	Popul ⁿ	GR-NT	10m	Date	Rec ^{der}	Comment
	Carex dioica		740548	95	2006	MEB	Hells Cleugh
			740550	81	2005	MEB	Hells Cleugh
			741548	06	2005	MEB	Hells Cleugh
			742554	91	2005	MEB	Cat Cleugh
			743553	67	2005	MEB	Cat Cleugh
			743554	21	2005	MEB	Cat Cleugh
	Carex laevigata	Colony	734555	05	2006	MEB	White Burn
	Eriophorum latifolium	Four	741549	20	2005	MEB	Hells Cleugh, in flush
		One	744559	22	2006	MEB	Rams Cleugh
	Euphrasia scottica		739550	73	2005	MEB	Hells Cleugh
		Good	740550	78	2005	MEB	Hells Cleugh
	Selaginella selaginoides		740550	57, 65	2005	MEB	Hells Cleugh
		3 cells	742554		2005	MEB	Cat Cleugh

Selected axiophytes: *Equisetum sylvaticum*, 743553, *Geranium sylvaticum*, 748547, *Narthecium ossifragum*, 741549, *Parnassia palustris*, 734556, 735556, 739549, 740548, 740549, 740550, 741549, 741559, 742554, 743554, 747546, *Pinguicula vulgaris*, 733554, 733555, 734556, 738550, 738558, 740550, 741548, 741549, 741554, 742554, 742554, 743553

Other axiophytes: Achillea ptarmica, Ajuga reptans, Alchemilla filicaulis subsp. vestita, Anemone nemorosa, Briza media, Carex caryophyllea, Carex disticha, Carex flacca, Carex hostiana, Carex pulicaris, Carex viridula subsp. brachyrrhyncha, Conopodium majus, Crepis paludosa, Dactylorhiza fuchsii, Dactylorhiza purpurella, Galium uliginosum, Geum rivale, Isolepis setacea, Leontodon hispidus, Linum catharticum, Luzula pilosa, Lychnis flos-cuculi, Lysimachia nemorum, Oreopteris limbosperma, Potentilla palustris, Thymus polytrichus, Triglochin palustre, Valeriana dioica

11. Langton Edge, 7454, 7555, Habitat fragmentary

Forestry on former moorland

S	Rare or scarce species	Popul ⁿ	GR-NT	10m	Date	Rec ^{der}	Comment
	Lycopodium clavatum		745548	86, 87	2008	MEB	Forestry trackside and ditch banks
			746548	07, 59	2008	MEB	Forestry trackside and ditch banks
			747549	83	2008	MEB	Forestry trackside and ditch banks
			748549	15	2008	MEB	Forestry trackside and ditch banks
		One	750552	13	2009	MEB	Forestry trackside and ditch banks

Former rare or scarce species: Pyrola minor, 7555, 1931, A A Falconer

12. Hen Toe Bog (part NT76), 7459, 7460, 7560, Habitat fragmentary

Forestry on former moorland

S	Rare or scarce species	Popul ⁿ	GR-NT	10m	Date	Rec ^{der}	Comment
	Diphasiastrum alpinum	One	751601	16	2008	MEB	Open stony bank with Calluna
	Euphrasia micrantha	Large	753603	67	2010	MEB	Forestry trackside and ditch banks
	Lycopodium clavatum		746598	59	2008	MEB	Forestry trackside and ditch banks
			746599	90	2008	MEB	Forestry trackside and ditch banks
		5 cells	747599		2008	MEB	Forestry trackside and ditch banks
			748599	47, 89	2008	MEB	Forestry trackside and ditch banks
			749600	96	2008	MEB	Forestry trackside and ditch banks
		One	750601	51	2008	MEB	Forestry trackside and ditch banks
		Modest	751602	71, 86	2008	MEB	Forestry trackside and ditch banks

13. Gavinton, 7652, Habitat fragmentary

Burnside woodland and ruderal

S	Rare or scarce species	Popul ⁿ	GR-NT	10m	Date	Rec ^{der}	Comment
	[Montia fontana subsp.	Large	7652	07	2008	MEB	Weed on gravel path in churchyard
	chondrosperma]						
	[Veronica polita]		765522		1990	MEB	Old bridge, gone 2008 but probably
							elsewhere in village as weed

Selected axiophytes: Campanula latifolia, 765523, Chrysosplenium alternifolium, 7652, Prunus padus, 760525

Other axiophytes: Adoxa moschatellina, Ajuga reptans, Allium ursinum, Anemone nemorosa, Festuca gigantea, Geum rivale, Hyacinthoides non-scripta, Hypericum hirsutum, Lysimachia nemorum, Mercurialis perennis, Phyllitis scolopendrium, Polystichum aculeatum, Veronica montana

Intrusive neophytes: Allium paradoxum, Buddleja davidii, Crassula helmsii, weed in garden pond, Doronicum pardalianches, Fallopia japonica, Hyacinthoides x massartiana, Rhododendron ponticum, Sedum album, Symphoricarpos albus,

Former rare or scarce species: *Carex remota*, 7652, 1961, DGL, *Galium mollugo*, 7652, 1961, AGL, *[Malva moschata]*, 7652, 1952, AGL, introduction, *Neottia nidus-avis*, 7652, 1961, DGL, 765521, 1942, G Grahame, *[Sambucus ebulus]*, 7652, 1953, AGL, introduction

14. Harelaw Craigs, 7653, 7654, 7753, 7754, Habitat fragmentary

Grassland and rocky knowes, now much quarried and part forested

Former rare or scarce species: [Anagallis arvensis subsp. foemina], 7753, 1872, C Stuart, casual, Botrychium lunaria, 7653, 1931, A A Falconer, Gnaphalium sylvaticum, 7655, 1960, AGL, Hypericum humifusum,

768553, 1954, G Grahame, Lythrum portula, 7655, 1955, G Grahame, Ophioglossum vulgatum, 7653, 1931, A A Falconer, Sherardia arvensis, 7654, 1964, DGL, Trifolium arvense, 7753, 1960, AGL, Trifolium scabrum, 7753, 1960, AGL, Trifolium striatum, 7753, 1960, AGL, Vicia lathyroides, 7753, 1960, AGL

15. Cockburn Law, 7659, Habitat fragmentary

Moorland, moorland edge, rocky knowes, now much modified

Former rare or scarce species: *Genista anglica*, 7659, 1956, AGL, *Gentianella campestris*, 7659, 1893, A Anderson, [*Geranium lucidum*], 7659, 1893, A Anderson, introduction, [*Lepidium campestre*], 7659, 1902, A Anderson, possible introduction, *Listera cordata*, 7659, 1853, G R Tate, *Lycopodium clavatum*, 7659, 1853, G R Tate

16. Howe Burn, lower section, 7750, Habitat fragmentary

Burnsides and wetland, part drained

S	Rare or scarce species	Popul ⁿ	GR-NT	10m	Date	Rec ^{der}	Comment
	Veronica catenata		775506		1990	MEB	Could be hybrid

Selected axiophytes: Berula erecta, 773504, Saxifraga granulata, 776507, Solanum dulcamara, 775506

Other axiophytes: Cardamine amara, Carex acutiformis, Conopodium majus, Festuca gigantea, Geum rivale, Hyacinthoides non-scripta, Hypericum hirsutum, Iris pseudacorus, Mercurialis perennis, Stellaria holostea, Trifolium medium, Valeriana officinalis

Former rare or scarce species: *Bidens cernua*, 7750, 1831, T Brown, *Sparganium emersum*, 7750, 1853, G Henderson, *Utricularia vulgaris sens. lat.*, 7750, 1831, T Brown

17. Duns Castle, 7754, 7755, 7854, 7855, Habitat good in part ♥♥

Policies including artificial loch, dean woodland and forestry in small blocks with high tree species diversity,

S	Rare or scarce species	Popul ⁿ	GR-NT	10m	Date	Rec ^{der}	Comment
†	Galium palustre subsp.	_	779547	67	2008	MEB	Hen Poo
	elongatum						
†	Lemna trisulca		778546		1997	MEB	Hen Poo
†	Milium effusum		783542	14	2008	MEB	Probable introduction
	[Montia fontana subsp.		777544	38	2004	MEB	Weed in Castle yard
	chondrosperma]						
†	Nuphar lutea		778546		1997	MEB	Hen Poo, presumed introduction
Ť			780550		2008	MEB	Hen Poo, presumed introduction
†			780552		2008	MEB	Hen Poo, presumed introduction
†	Potamogeton		778546		1997	JJD	Day, Hen Poo
	obtusifolius						
Ť	Pyrola minor	2 patches	778556		2009	MEB	Colonel's Walk
Ť		3x3m	779551	67	2008	MEB	Near Hen Poo
†		2 patches	779557	59, 66	2008	MEB	Colonel's Walk
†	Ranunculus lingua	Large	779546		2008	MEB	In floating mat of vegetation, Hen
							Poo, presumed introduction
†		Large	779547		2008	MEB	In floating mat of vegetation
†		Large	780548		2008	MEB	In floating mat of vegetation
†		Large	780549		2008	MEB	In floating mat of vegetation
Ť		Few	780550		2008	MEB	In floating mat of vegetation
†	Schoenoplectus		779546		2008	MEB	In floating mat of vegetation
	lacustris						
†			779547		2008	MEB	In floating mat of vegetation
†			780549		2008	MEB	In floating mat of vegetation
†			780550		2008	MEB	In floating mat of vegetation

Selected axiophytes: *Carex curta*, 778546, *Chrysosplenium alternifolium*, 780558, *Equisetum sylvaticum*, 777555, *Geranium sylvaticum*, 7754, 7755, 7855, *Menyanthes trifoliata*, 778546, 780549, 780552, *Potamogeton pectinatus*, 779546, *Primula veris*, 779545, *Prunus padus*, 7754, *Salix pentandra*, 778546, *Saxifraga granulata*, 783553, *Zannichellia palustris*, 778546

Other axiophytes: Adoxa moschatellina, Ajuga reptans, Alchemilla filicaulis subsp. vestita, Alisma plantagoaquatica, Alisma plantago-aquatica, Allium ursinum, Anemone nemorosa, Cardamine amara, Carex caryophyllea, Carex disticha, Carex flacca, Conopodium majus, Crepis paludosa, Dactylorhiza fuchsii, Dactylorhiza purpurella, Galium uliginosum, Geum rivale, Helictotrichon pubescens, Hyacinthoides nonscripta, Iris pseudacorus, Lychnis flos-cuculi, Lysimachia nemorum, Mercurialis perennis, Oreopteris limbosperma, Phyllitis scolopendrium, Polystichum aculeatum, Potentilla palustris, Sanicula europaea, Stellaria holostea, Thymus polytrichus, Triglochin palustre, Valeriana officinalis, Veronica montana, Veronica scutellata

Intrusive neophytes: Allium paradoxum, Doronicum pardalianches, Fallopia japonica, Rhododendron ponticum, Symphoricarpos albus

Former rare or scarce species: [*Clinopodium acinos*], 7755, 1874, J Hardy, former status unknown, *Gnaphalium sylvaticum*, 7755, 1956, AGL, 73545, 1953, G Grahame, *Listera ovata*, 7755, 1952, AGL, *Lycopodium clavatum*, 779553, 779558, 1979, A Willmot, *Lythrum portula*, 7754, 1958, E K Swinton, [*Malva moschata*], 7755, 1956, AGL, introduction, *Mentha arvensis*, 7854, 1966, E O Pate, [*Nymphoides peltata*], 7754, 1881, J Ferguson, presumed introduction, *Phegopteris connectilis*, 7756, 1939, E K Swinton, *Plantago media*, 778543, 1986, MEB, 781543, 1956, G Grahame, *Pyrola minor*, 781551, 1949, G Grahame, *Rumex conglomeratus*, 7754, 1979, MEB, [*Scleranthus annuus*], 7754, 1960, DGL, habitat unknown, [*Sherardia arvensis*], 7854, 1946, AGL, habitat unknown

18. Cockburn Mill, 7658, 7757, 7758, 7759, Habitat good in part ♥♥

Rocky riverside with woodland, wetland and grassy knowes

S	Rare or scarce species	Popul ⁿ	GR-NT	10m	Date	Rec ^{der}	Comment
	Carex remota		776581		1990	MEB,	
						PFB	
	Clinopodium vulgare		7758		1973	DGL	Bank opposite, no recent survey
	[Veronica polita]		775578		1990	MEB	Weed at roadside

Selected axiophytes: *Campanula latifolia*, 7757, 774582, *Chrysosplenium alternifolium*, 760581, 770586, 771587, 774572, 775570, *Geranium sylvaticum*, 7757, 7758, *Helianthemum nummularium*, 7757, 771590, *Prunus padus*, 7758, *Saxifraga granulata*, 7758, *Solidago virgaurea*, 7758, *Stellaria nemorum*, 7757, 7758

Other axiophytes: Achillea ptarmica, Adoxa moschatellina, Ajuga reptans, Allium ursinum, Anemone nemorosa, Brachypodium sylvaticum, Bromopsis ramosa, Cardamine amara, Carex flacca, Conopodium majus, Crepis paludosa, Galium odoratum, Geum rivale, Hyacinthoides non-scripta, Hypericum hirsutum, Leontodon hispidus, Lychnis flos-cuculi, Lysimachia nemorum, Mercurialis perennis, Polystichum aculeatum, Quercus petraea, Ranunculus bulbosus, Rhinanthus minor, Sanicula europaea, Stellaria holostea, Thymus polytrichus, Trifolium medium, Valeriana officinalis, Veronica montana

Intrusive neophytes: Doronicum pardalianches, Fallopia japonica, Heracleum mantegazzianum, Rosa rugosa

Former rare or scarce species: *Dactylorhiza incarnata*, 776581, 1990, MEB, PFB, [*Galeopsis angustifolia*], 7758, 1866, J Anderson, probable introduction, [*Geranium lucidum*], 7758, 1931, A A Falconer, introduction, [*Malva moschata*], 7757, 1961, AGL, introduction, *Stachys arvensis*, 7758, 1893, J Hardy, *Trifolium arvense*, 7757, 1965, J Blance, *Trifolium striatum*, 7757, 1967, E O Pate

19. Duns NT7853, 7854, 7953, Habitat fragmentary

Roadside verges and ruderal habitats

S	Rare or scarce species	Popul ⁿ	GR-NT	10m	Date	Rec ^{der}	Comment
	[Aethusa cynapium]	One	7953		1990	MEB	Weed in industrial estate
		Several	785536		1990	MEB	Weed in Duns Park
		Two	787538	36	2008	MEB	Garden weed
	[Convolvulus arvensis]		7953		1990	MEB	Weed in industrial estate
	Fumaria officinalis subsp. wirtgenii		791537		2004	MEB	Building site
	Hypericum x desetangsii		793532		2004	MEB	Backcross with H. perforatum

Selected axiophytes: Lamium amplexicaule, 7953, 785536, Lamium confertum, 792537

Other axiophytes: Allium ursinum, Hyacinthoides non-scripta, Hypericum hirsutum, Sanicula europaea

Intrusive neophytes: Allium paradoxum, Buddleja davidii, Centranthus ruber, town walls

Former rare or scarce species: [*Arenaria serpyllifolia subsp. leptoclados*], 7853, 1910, G C Druce, probable casual, [*Chelidonium majus*], 7853, 1931, A A Falconer, garden weed, probably formerly cultivated, *Daucus carota subsp. carota*, 7853, 1931, A A Falconer, [*Erodium cicutarium*], 792532, 1999, MEB, casual, [*Euonymus europaeus*], 7953, 1968, E O Pate, probably planted *Malva neglecta*, 789547, 1952, G Grahame, [*Sison amomum*], 7853, 1931, A A Falconer, cultivated

20. Preston Bridge, 7856, Habitat moderately good in part ♥

Riverside and woodland

S	Rare or scarce species	Popul ⁿ	GR-NT	10m	Date	Rec ^{der}	Comment
	Polystichum setiferum	One	784566	33	2008	MEB	Baramill Wood

Selected axiophytes: *Campanula latifolia*, 7856, *Chenopodium bonus-henricus*, 786567, naturalised archaeophyte, *Chrysosplenium alternifolium*, 782567, 785567, 786567, 787567, *Geranium sylvaticum*, 7856, *Ranunculus fluitans*, or hybrid, 7856, 1973, *Saxifraga granulata*, 787567, *Solidago virgaurea*, 786567, *Stellaria nemorum*, 7856

Other axiophytes: Adoxa moschatellina, Aira caryophyllea, Allium ursinum, Anemone nemorosa, Brachypodium sylvaticum, Bromopsis ramosa, Cardamine amara, Crepis paludosa, Galium odoratum, Geum rivale, Helictotrichon pratense, Hypericum hirsutum, Iris pseudacorus, Mercurialis perennis, Ononis repens, Phyllitis scolopendrium, Polystichum aculeatum, Rhinanthus minor, Sanicula europaea, Stellaria holostea, Veronica montana

Intrusive neophytes: Allium paradoxum, Doronicum pardalianches, Heracleum mantegazzianum, Hyacinthoides x massartiana, Impatiens glandulifera, Sedum album

Former rare or scarce species: *Carex remota*, 782567, 1956, G Grahame, Preston Haugh, lower, *Clinopodium vulgare*, 783568, 1950, G Grahame, Almaheart, *Pyrola minor*, 789561, 1960, F H Perring, Cumledge, near, *Ranunculus auricomus*, 7856, 1931, A A Falconer, [*Trifolium arvense*], 7856, 1893, A Anderson, possibly casual

21. Almaheart, Primrose Hill, 7857, Habitat fragmentary

Riverside (formerly also grassland and wetland)

Selected axiophytes: Ranunculus fluitans, or hybrid, 7857, 1973, Solidago virgaurea, 783570

Other axiophytes: Dactylorhiza fuchsii, Rhinanthus minor

Intrusive neophytes: Fallopia japonica, Heracleum mantegazzianum

Former rare or scarce species: *Erodium cicutarium*, 7857, 1878, J Anderson, *Littorella uniflora*, 7857, 1837, J Baird, [*Malva moschata*], 7857, 1949, G Grahame, introduction, *Sherardia arvensis*, 7857, 1967, E O Pate, *Ulex gallii*, 7857, 1968, M McC Webster, *Viola hirta*, 7857, 1872, J A Johnson

22. Hoardweel, 7859, 7959, Habitat good in part ♥♥

Juniper scrub on burnside banks at former moorland edge

Selected axiophytes: Juniperus communis subsp. communis, 785596, 786596, 787596, 787597, 788596, 788597, 789596, 108 bushes, Populus tremula, 7859, Solidago virgaurea, 786599

Other axiophytes: Carex disticha, Geum rivale, Helictotrichon pratense, Rhinanthus minor

Former rare or scarce species: *Botrychium lunaria*, 7959, 1906, J J M L Aiken, *Cerastium arvense*, 7859, 1931, A A Falconer, *Genista anglica*, 7859, 1893, A Anderson, *Valerianella locusta*, 7959, 1853, G Johnston

23. Nisbet Hill, 7950, 7951, Habitat fragmentary

Riverside

S	Rare or scarce species	Popul ⁿ	GR-NT	10m	Date	Rec ^{der}	Comment
*	Ranunculus circinatus x		798501	84	2005	MEB	
	fluitans						
*			799503		2005	MEB	

Selected axiophytes: Berula erecta, 799503, 799504, 799505, Ranunculus fluitans, or hybrid, 7950, 1973

Other axiophytes: Carex acutiformis, Iris pseudacorus

Former rare or scarce species: *Hippuris vulgaris*, 7951, 1965, J Blance, *Plantago media*, 7950, 1931, A A Falconer, *Potamogeton pusillus*, 7950, 1973, N T H Holmes, *Ranunculus circinatus*, 7950, 1973, N T H Holmes

24. Cumledge, 7956, Habitat fragmentary

Riverside woodland

S	Rare or scarce species	Popul ⁿ	GR-NT	10m	Date	Rec ^{der}	Comment
	[Malva moschata]	Two	792565		2008	MEB	Probable introduction nearby

Selected axiophytes: *Campanula latifolia*, 792563, *Elymus caninus*, 7956, *Ranunculus fluitans*, or hybrid, 7956, 1973, *Saxifraga granulata*, 795564, *Stellaria nemorum*, 7956

Other axiophytes: Festuca gigantea

Intrusive neophytes: Doronicum pardalianches, Heracleum mantegazzianum, Rhododendron ponticum

Former rare or scarce species: *Clinopodium vulgare*, 7956, 1893, A Anderson, *Daucus carota subsp. carota*, 7956, 1961, AGL, [*Dianthus deltoides*], 7956, 1947, AGL, presumed garden escape, [*Medicago minima*], 7956, 1868, J Hardy, presumed casual at mill

25. Preston, 7957, 7958, 7959, Habitat lost

Former grassland and moorland edge

Intrusive neophytes: Allium paradoxum

Former rare or scarce species: *Botrychium lunaria*, 7958, 1931, A A Falconer, *Cerastium arvense*, 7958, 1931, A A Falconer, *Clinopodium vulgare*, 7957, 1893, A Anderson, [*Euonymus europaeus*], 796573, 1955, G Grahame, possibly planted, *Galium mollugo*, 7957, 1955, AGL, *Galium mollugo*, 7959, 1891, J Anderson, *Hypericum humifusum*, 7959, 1893, A Anderson, *Listera cordata*, 7958, 1916, A A Falconer, *Lycopodium clavatum*, 796585, 1953, G Grahame, [*Sambucus ebulus*], 7957, 1872, J Anderson, introduction

26. Sundry arable habitats NT75, Habitat fragmentary

Selected axiophytes: *Galeopsis speciosa*, 726594, Rigfoot, *Lamium amplexicaule*, 7757, Cockburn Mill Ford, near, 779518, Middlefield, *Lamium confertum*, 7758, Cockburn, 7850, Crunklaw, near, 736527, Leescleugh, near, 753522, Swain Loan, 778580, Cockburn Mill Ford, near, 780514, Middlefield, 783573, Primrosehill, 785569, Preston Bridge, near, 795590, Preston, near

Former rare or scarce species: *Centaurea cyanus*, 7652, 1963, DGL, Gavinton, *Centaurea cyanus*, 7653, 1962, DGL, Harelaw Craigs, *Centaurea cyanus*, 7757, 1931, A A Falconer, Cockburn Mill, *Chrysanthemum segetum*, 7853, 1931, A A Falconer, Duns, *Mentha arvensis*, 7652, 1960, AGL, Gavinton, *Ranunculus arvensis*, 7259, 1966, G Cowe, Whitchester House, near, *Silene noctiflora*, 7852, 1958, I McWhan, Cheeklaw, near, *Viola tricolor subsp. tricolor*, 7652, 1952, AGL, Gavinton

27. Sundry NT75, Habitat fragmentary

S	Rare or scarce species	Popul ⁿ	GR-NT	10m	Date	Rec ^{der}	Comment
	Drosera rotundifolia	Small	726532	35	2005	MEB	Henlaw Bogs, shallow peat
	[Juncus ambiguus]	Few	713518	23	2008	MEB	Kettleshiel, B6456 near, much less
							than in 2002, roadside halophyte
		Few	714518	43	2008	MEB	Kettleshiel, B6456 near, much less
							than in 2002
	Trichophorum	Small	726532	35	2005	MEB	Henlaw Bogs, shallow peat
	cespitosum nothosubsp.						
	foersteri						

Charophytes: Nitella flexilis, 706577, 1979, Anon, Longformacus, Dye Water below, det. J A Moore, herb BM

Former rare or scarce species: *Apium inundatum*, 7350, 1931, A A Falconer, Polwarth, nr, *Carduus nutans*, 7350, 1956, E K Swinton, Polwarth Moor, *Cirsium heterophyllum*, 707575, 1967, G Grahame, Blacksmill Burn, *Coeloglossum viride*, 7451, 1872, C Stuart, Choicelee, *Echium vulgare*, 755582, 1953, G Grahame, Burnhouses, *Galium mollugo*, 7554, 1931, A A Falconer, Hardens Reservoir, *Galium mollugo*, 789526, 1947, G Grahame, Cheeklaw Brae, *Listera ovata*, 7158, 1968, E O Pate, Whitchester, *Listera ovata*, 7851, 1931, A A Falconer, Middlefield, near, *Listera ovata*, 795529, 1946, G Grahame, Peelrig Strip, *Potamogeton obtusifolius*, 758548, 1954, G Grahame, Hardens Dam, *Pyrola minor*, 7955, 1931, A A Falconer, Kaysmuir, *Sedum villosum*, 7157, 1831, T Brown, Whitchester, near, *Sedum villosum*, 7254, 1831, T Brown, Duns and Longformacus, hill between, *Sparganium emersum*, 7451, 1952, AGL, Choicelee, *Valerianella locusta*, 7852, 1961, AGL, Cheeklaw, [*Viburnum opulus*], 799529, 1946, G Grahame, Peelrig Strip, probably planted

NT76 Abbey St Bathans (resurveyed 2005, 2009, 2010)

Hectad Description

Overview

79% of the hectad NT76 is in Berwickshire. It lies between 45m at the burn below Pease Bridge and 365m on the slopes of Heart Law.

Most of the hectad lies above 150m on acid Silurian rocks but these meet deposits of the Upper Old Red Sandstone at the Heriot Water and Tower Dean in the north and marginally near Ellemford Bridge. There is a small area of sand from post-glacial deposits between Stockbridge and Cockburnspath.

This is not a species-rich hectad and the botanical interest has been depleted by the loss of almost all the moorland to improved grassland and conifer forestry, some of it but recently. However enough remains of the oakwoods around Abbey St Bathans to leave an attractive entity that offers excellent displays of woodland flowers in the spring. Even better oakwoods were formerly present at Penmanshiel, but most of this wood is now planted with conifers. However the lower part is dean woodland of quite high botanical interest.

The small settlement at Abbey St Bathans boasts a church. There is very little arable ground.

Habitats

The **woodlands** are the main botanical feature. Following the Whiteadder down from Ellemford Bridge there is only fragmentary interest in Roughside Wood, Greenhope Wood and Scrogie Wood but the Frampath Burn is an attractive cleugh, albeit no longer set in moorland, with *Gymnocarpion dryopteris*. The screes at Mountjoy Wood have, rather surprisingly, lost *Cryptogamma crispa* but there is much *Ceratocapnos clavicaulata* which is something of a feature of the area.

Just above Abbey St Bathans the Monynut Water joins the Whiteadder Water. While the source of the Monynut Water is in East Lothian, it flows into the vice-county of Berwickshire at Nether Monynut below which there are a series of good oakwoods on the east bank. The oaks themselves have not been exhaustively studied but it appears that not all the native oaks are *Quercus petraea* as there are signs of introgression with *Quercus robur*. The latter is also present, but probably mainly as plantings. Crooked Bank and Laughing Law are largely scrub and grassland with some good colonies of *Helianthemum nummularium*. Brush Wood is somewhere between an oakwood and wood pasture and here the primroses and anemones are particularly impressive with *Geranium sylvaticum* and *Prunus padus* by the burn. The woodland cover is more complete at Godscroft Wood and Bankend Wood where *Solidago virgaurea* becomes a feature on rocks near the burn. *Prunus padus* remains prominent along the waterside for some kilometres by the Monynut and Whiteadder Waters.

Below the junction of the two waters, Shannabank Wood has good habitat, especially along the White Burn as the section opposite Abbey St Bathans House is compromised by amenity plantings though *Adoxa moschatellina* and *Chrysosplenium alternifolium* are evidence of less acid conditions. *Meconopsis cambrica* and *Sambucus racemosa* have naturalised quite widely. Butterwell Wood has the only colony of *Lathraea squamaria* ever recorded anywhere on the Whiteadder, which is strange, as apparently suitable habitat is widespread. *Ranunculus auricomus* is also present, but in small quantity. This species is surprisingly scarce in Berwickshire as a whole. Below Retreat

House there is a bend in the river with fine habitat on both banks and on islets in the river. Retreat Wood still has a fair colony of *Melampyrum pratense* which has quite recently disappeared from all the other woods in the series, apparently as a result of eutrophication, with grasses becoming more dominant. The islets support the only colony of *Salix myrsinifolia* in Berwickshire (one bush may survive near Grantshouse). Populus tremula grows nearby. Across the river, Wild Wood is much wetter and quite a wide riverside strip is dominated by alder. Here Cardamine amara, Carex laevigata and C. remota are found with Phegopteris connectilis and Viburnum opulus on the bank above. *Hyacinthoides non-scripta* is locally dominant but the *Symphytum tuberosum* at the waterside is considered to be a naturalised introduction along with *Claytonia sibirica* and some more intrusive neophytes. Below this, an attractive stretch of rocky riverside leads to Elba, where Strait Leap is the name given to a gorge at the bend in the river. Populus tremula grows on the rocks with a good colony of *Ranunculus auricomus* above in which the flowers are mostly perfect, rather than with the reduced number of petals so often seen. There are a few native junipers in the oaks above and more have recently been planted. At some distance from the Whiteadder lies Aikyside Wood, a uniformly acid oakwood. There is flushed grassland alongside with a large colony of *Carex laevigata* and traces of the moorland now lost from the slopes adjacent. However a colony of over three hundred large junipers survives. A photograph taken in 1960 shows these to have been truly magnificent, but they are now ageing and the habitat has deteriorated sadly with the spread of bracken and brambles.

There was formerly good woodland habitat in the upper part of the Pease Burn watershed at Blackburnrig, Edmond's and Bowshiel Deans. Very little undisturbed habitat remains there. Gymnocarpion dryopteris just survives in Blackburnrig Dean and in one of the side cleughs at Bowshiel Dean where it grows with Melica uniflora. Although Bowshiel Dean does have some small stands of old oaks and a few heathery banks, the wet burnsides are arguably as interesting with Callitriche hamulata, Senecio aquaticus and Veronica scutellata. The charophyte Nitella flexilis/opaca agg. is found in a pond. Penmanshiel Wood was one of the Berwickshire sites most visited by nineteenth century botanists but much the greater part of the oakwood and all the adjacent moorland have been lost. The side cleughs have a little remant oakwood and here Milium effusum was recorded in 1989. Chrysosplenium alternifolium is frequent near the burn with Ceratocapnos *clavicaulata* above. The banks of the railway cutting have a large colony of *Ulex gallii* but this is associated with Cytisus multiflorus, so the Ulex may also be an introduction especially as it was not found by the nineteenth century botanists, despite it being known to them elsewhere. Only the upper part of Pease Dean is in the hectad. It is contiguous with Penmanshiel Wood but is marked by the point where the burn drops abruptly into a gorge. The gorge is mixed woodland of oak, ash and elm and is notable for a large colony of Polystichum setiferum which is thought to have extended recently away from the most sheltered recesses. Similarly, only the upper part of Tower Dean is in the hectad. This is much the most natural part with good oakwood and is again notable for Polystichum setiferum. P. aculeatum is surprisingly scarce. The upper part of the Tower Burn is known as the Heriot Water. Its banks have a good deal of alder and occasional flushes with remnants of a moorland flora including such species as *Carex pulicaris* and *C. viridula subsp.* brachvrrhyncha. Hoprigshiels Wood is a more notable stand of alder with a characteristic ground flora including Ajuga reptans, Cardamine amara, Iris pseudacorus and Lysimachia nemorum.

The conifer plantations at Catch Hill, Dunter Law and Dunglass Common occupy **former moorland** and are now most notable for the clubmosses *Diphasiastrum alpinum* and *Lycopodium clavatum* together with *Euphrasia micrantha*, all three being found on stony tracksides. Small moorland fragments survive nearby. An unexpected survival is *Genista anglica* at Ecclaw Hill in a small area of heather with acidic flush communities. At Blackford Rig there are **base-rich flushes** with *Eleocharis quinqueflora, Euphrasia scottica, Pedicularis palustris* and *Pinguicula vulgaris* in a partly drained field and another flushed burnside above the Dye Water below Little Dod has similar species over a wider area joined by *Dactylorhiza incarnata subsp. incarnata, Selaginella* *selaginoides* and *Narthecium ossifragum*. A comparable small area of wetland survives by Hen Toe Bridge with *Parnassia palustris* and *Pedicularis palustris*, though the *Parnassia* was not refound in 2010.

Apart from these flushes there is little **wetland**. Bits and pieces of wetland near the Eye Water at Quixwood Moor still yield *Menyanthes trifoliata* with *Oreopteris limbosperma* on the banks nearby.

There is next to no natural **grassland** away from the burnsides with any degree of species-richness. At Edin's Hall above the Wild Wood *Carex caryophyllea* and *Stellaria pallida* are present in grassland near the remains of the broch. At Glen Fin there are sandy knowes with tiny populations of *Erodium cicutarium* and *Spergularia rubra*.

There are a few **arable** fields on sandy ground between Tower Bridge and Stockbridge. Here *Anagallis arvensis, Lamium amplexicaule, L. confertum and L. hybridum* occur with *Amsinckia micrantha* as a recent arrival.

A wildflower mix has been sown recently where the Cockburnspath bypass on the A1 passes through a rock cutting. Only part of the cutting is in the hectad. Here *Galium mollugo* and *Stachys officinalis* have naturalised well. The usual roadside halophytes occur on the A1 and *Atriplex littoralis* has colonised the A6112 near Drakemire.

Index of Sites NT76 Abbey St Bathans

GR - NT	Ref	Site	Habitats
7063, 7163	1	Blackford Rig, Philip Burn	Burnside flushes
7161, 7261	2	Catch Hill	Conifer plantation
7162, 7262	3	Dunter Law	Conifer plantation
7266, 7267, 7366	4	Dunglass Common	Conifer plantation
7366	5	Little Dod, Eye Water below	Burnside flushes
7468	6	Hoprigshiels Wood	Alder Wood
7360, 7460, 7461	7	Roughside Wood	Conifer plantation, riverside
7361	8	Greenhope Wood	Scrub, plantation, riverside
7461	9	Scrogie Wood	Scrub, plantation, riverside
7460, 7560	10	Hen Toe Bog (see NT75)	Conifer plantation
7460, 7561	11	Abbey Hill	Former moorland
7461	12	Frampath Burn	Cleugh woodland
7461, 7561	13	Mountjoy Wood	Conifer plantation, screes, riverside
7560	14	Hen Toe Bridge	Burnside flushes
7660, 7661	15	Ellerburn Wood	Conifer plantation, dean woodland
7264, 7363, 7364	16	Crooked Bank, Laughing Law	Scrub, acid grassland
7363, 7463	17	Brush Wood, Godscroft Wood	Oak and mixed woodland, riverside
7462, 7562	18	Bankend Wood	Oak and mixed woodland, riverside
7562, 7661, 7662	19	Shannabank Wood	Oak and mixed woodland, riverside
7563, 7662	20	Edgar's Cleugh	Scrub, burnsides
7661, 7761	21	Butterwell Wood	Oak and mixed woodland, riverside
7760	22	Retreat Wood	Oak and mixed woodland, riverside
7760	23	Wild Wood	Wet woodland, riverside
7860	24	Elba Wood	Oak and mixed woodland, riverside
7860	25	Avenue Wood, White Gate Wood	Plantation, riverside
7860, 7960, 7961	26	Aikyside Wood	Oak woodland, juniper scrub
7567	27	Ecclaw Hill	Moorland bank, burnside flushes
7667, 7767, 7768,	28	Edmond's Dean, Bowshiel Dean	Cleughs, scrub, conifer plantation,
7866, 7867, 7967			burnsides, pond
7764, 7864	29	Quixwood Moor, Landsend Wood,	Burnside flushes, former
		Eye Water	moorland, conifer plantation
7769	30	Heriot Water	Scrub, conifer plantation, burnsides
7764, 7765, 7865,	31	Butterdean Wood, Blackburnrig Dean	Conifer plantation, dean
7965, 7966			woodland, former grassland
7868, 7969		Glen Fin	Acid grassland on sandy knowes
7966, 7967, 7968,	33	Pease Dean, upper section,	Conifer plantation, dean
7969		Penmanshiel Wood	woodland, cleughs
7769, 7869	34	Tower Dean, upper section	Dean woodland
76	35	Sundry	Arable habitats
76	36	Sundry	Sundry habitats

Site Register NT76 Abbey St Bathans

1. Blackford Rig, Philip Burn, 7063, 7163, Habitat moderately good in part ♥ Burnside flushes

S	Rare or scarce species	Popul ⁿ	GR-NT	10m	Date	Rec ^{der}	Comment
	Eleocharis	Small	703635	73	2010	MEB	Cattle-plodged flush
	quinqueflora						
	Euphrasia scottica	Small	703635	73	2010	MEB	Cattle-plodged flush

Selected axiophytes: *Pedicularis palustris*, 703635, 704635, Blackford Rig, 709634, 710634, 710635, 711635, Philip Burn, *Pinguicula vulgaris*, 703635, Blackford Rig

Other axiophytes: Achillea ptarmica, Briza media, Carex disticha, Carex viridula subsp. brachyrrhyncha, Crepis paludosa, Erica tetralix, Galium uliginosum, Luzula pilosa, Lychnis flos-cuculi, Oreopteris limbosperma, Triglochin palustre, Veronica scutellata

2. Catch Hill, 7161, 7261, Habitat fragmentary

Conifer plantation

S	Rare or scarce species	Popul ⁿ	GR-NT	10m	Date	Rec ^{der}	Comment
	Lycopodium clavatum		716616	85	2008	MEB	Stony banks by forestry track
			717616	79	2008	MEB	Stony banks by forestry track
		9 cells	718616		2008	MEB	Stony banks by forestry track
		3 cells	719616		2008	MEB	Stony banks by forestry track
		5 cells	720616		2008	MEB	Stony banks by forestry track
		7 cells	721616		2008	MEB	Stony banks by forestry track
			722616	07, 28	2008	MEB	Stony banks by forestry track

3. Dunter Law, 7162, 7262, Habitat fragmentary

Conifer plantation

S	Rare or scarce species	Popul ⁿ	GR-NT	10m	Date	Rec ^{der}	Comment
	Diphasiastrum alpinum	One	714628	86	2010	MEB	Stony banks by forestry track
	Euphrasia micrantha	Modest	712629	80	2010	MEB	By forestry track
			713626	70	2010	MEB	By forestry track
	Lycopodium clavatum		711623	87,98	2008	MEB	By forestry track
			711625	65	2010	MEB	By forestry track
			712624	10, 99	2010	MEB	By forestry track
			712625	90	2010	MEB	By forestry track
		3 cells	712628		2008	MEB	Stony banks by forestry track
		3 cells	712629		2008	MEB	Stony banks by forestry track
			713625	57	2008	MEB	Stony banks by forestry track
		13 cells	713629		2008	MEB	Stony banks by forestry track
			714629	22	2008	MEB	Stony banks by forestry track
		5 cells	715627		2010	MEB	Stony banks by forestry track
			715628	28	2008	MEB	Stony banks by forestry track
			716627	06, 26	2008	MEB	Stony banks by forestry track
		3 cells	717627		2008	MEB	Stony banks by forestry track
		3 cells	718627		2008	MEB	Stony banks by forestry track
		7 cells	719626		2008	MEB	Stony banks by forestry track
			720625	89, 99	2008	MEB	Stony banks by forestry track
		9 cells	720626		2008	MEB	Stony banks by forestry track
		11 cells	721625		2008	MEB	Stony banks by forestry track

Lycopodium clavatum	3 cells	722624		2008	MEB	Stony banks by forestry track
		722625	01, 10	2008	MEB	Stony banks by forestry track
	4 cells	723624		2008	MEB	Stony banks by forestry track

Other axiophytes: Achillea ptarmica, Carex viridula subsp. brachyrrhyncha, Erica tetralix, Luzula pilosa, Oreopteris limbosperma, Veronica scutellata

4. Dunglass Common, 7266, 7267, 7366, Habitat fragmentary

Conifer plantation

S	Rare or scarce species	Popul ⁿ	GR-NT	10m	Date	Rec ^{der}	Comment
	Diphasiastrum alpinum	Two	724671	98, 99	2010	MEB	By forestry track
		One	727668	32	2010	MEB	By forestry track
	Lycopodium clavatum		724671	98	2010	MEB	By forestry track
			724672	71, 91	2008	MEB	Stony banks by forestry track
		4 cells	725670		2008	MEB	Stony banks by forestry track
		5 cells	725671		2008	MEB	Stony banks by forestry track
			726668	25, 94	2008	MEB	Stony banks by forestry track
		3 cells	730666		2008	MEB	Stony banks by forestry track
			730667	00	2008	MEB	Stony banks by forestry track
		3 cells	731666		2008	MEB	Stony banks by forestry track
		5 cells	738665		2010	MEB	Stony banks by forestry track

Selected axiophytes: *Equisetum sylvaticum*, 737663, Dunglass Common, near, *Narthecium ossifragum*, 729660, Corse Law

Other axiophytes: Achillea ptarmica, Cardamine amara, Carex flacca, Dactylorhiza maculata, Dryopteris carthusiana, Erica tetralix, Galium uliginosum, Luzula pilosa, Oreopteris limbosperma

5. Little Dod, Eye Water below, 7366, Habitat good ♥♥

Burnside flushes

S	Rare or scarce species	Popul ⁿ	GR-NT	10m	Date	Rec ^{der}	Comment
	Carex dioica	Small	735668	16	2010	MEB	Flush
	Dactylorhiza incarnata subsp. incarnata	Modest	735668	46, 56	2010	MEB	Flush
	Eleocharis quinqueflora	Small	735668	16	2010	MEB	Flush
	Euphrasia scottica	Modest	734668	95, 96	2010	MEB	Flush
		Modest	735668	05, 56	2010	MEB	Flush
	Selaginella selaginoides	Small	735668	06	2010	MEB	Flush

Selected axiophytes: Narthecium ossifragum, 734668, Pinguicula vulgaris, 734668, 735668

Other axiophytes: Achillea ptarmica, Ajuga reptans, Briza media, Carex hostiana, Carex pulicaris, Carex viridula subsp. brachyrrhyncha, Dactylorhiza fuchsii, Galium uliginosum, Linum catharticum, Lychnis floscuculi, Lysimachia nemorum, Thymus polytrichus, Triglochin palustre, Valeriana dioica

6. Hoprigshiels Wood, 7468, Habitat moderately good ♥

Alder Wood

Other axiophytes: Ajuga reptans, Cardamine amara, Iris pseudacorus, Lysimachia nemorum

Former rare or scarce species: Carex laevigata, 7468, 1853, J Hardy, Carex pallescens, 7468, 1853, J Hardy

7. Roughside Wood, 7360, 7460, 7461, Habitat fragmentary Conifer plantation, riverside

Former rare or scarce species: Lycopodium clavatum, 7360, 1991, G McDougall

8. Greenhope Wood, 7361, Habitat fragmentary

Scrub, plantation, riverside

Selected axiophytes: Ceratocapnos claviculata, 735615

Other axiophytes: Geum rivale, Mercurialis perennis

9. Scrogie Wood, 7461, Habitat fragmentary

Scrub, plantation, riverside

Selected axiophytes: Ceratocapnos claviculata, 744615

Other axiophytes: Ajuga reptans, Quercus petraea, Stellaria holostea

Intrusive neophytes: Doronicum pardalianches

10. Hen Toe Bog (see NT75), 7460, 7560, Habitat fragmentary Conifer plantation

11. Abbey Hill, 7460, 7561, Habitat fragmentary

Former moorland

Former rare or scarce species: Genista anglica, 7460, 1945, AGL

12. Frampath Burn, 7461, Habitat moderately good ♥

Cleugh woodland

Selected axiophytes: Gymnocarpium dryopteris, 746611, 746612

Other axiophytes: Ajuga reptans, Anemone nemorosa, Crepis paludosa, Luzula pilosa, Stellaria holostea, Valeriana dioica, Valeriana officinalis,

13. Mountjoy Wood, 7461, 7561, Habitat fragmentary

Conifer plantation, screes, riverside

Selected axiophytes: *Ceratocapnos claviculata*, 749615, 750615, 751615, 751616, *Gymnocarpium dryopteris*, 751615

Other axiophytes: Achillea ptarmica, Callitriche hamulata, Cardamine amara, Carex caryophyllea, Crepis paludosa, Isolepis setacea, Senecio aquaticus

Former rare or scarce species: *Cryptogramma crispa*, 7461, 1831, Rev T Brown, *Phegopteris connectilis*, 7561, 1902, A Kelly, W Shaw

14. Hen Toe Bridge, 7560, Habitat fragmentary

Burnside flushes

Selected axiophytes: Parnassia palustris, 754600, Pedicularis palustris, 750605

Other axiophytes: Achillea ptarmica, Ajuga reptans, Briza media, Carex disticha, Carex flacca, Carex pulicaris, Crepis paludosa, Dactylorhiza fuchsii, Dactylorhiza maculata, Erica tetralix, Galium uliginosum, Lychnis flos-cuculi, Thymus polytrichus, Trifolium medium, Triglochin palustre

15. Ellerburn Wood, 7660, 7661, Habitat moderately good in part ♥

Conifer plantation, dean woodland

S	Rare or scarce species	Popul ⁿ	GR-NT	10m	Date	Rec ^{der}	Comment
	Phegopteris connectilis	Large	762607	20	2000	MEB	Steep, wet, north-facing slopes
		Large	763607	63	2000	MEB	Steep, wet, north-facing slopes

Selected axiophytes: Gymnocarpium dryopteris, 762607, 768612

Other axiophytes: Carex acutiformis

Former rare or scarce species: *Cerastium arvense*, 7661, 1937, Miss H M Brown, *Mycelis muralis*, 7661, 1954, AGL, wall top by road, approaching the TOOT sign, *Rosa pimpinellifolia*, 763607, 1951, G Grahame

16. Crooked Bank, Laughing Law, 7264, 7363, 7364, Habitat moderately good ♥ Scrub, acid grassland

Selected axiophytes: *Festuca filiformis*, 7364, *Geranium sylvaticum*, 7363, *Helianthemum nummularium*, 730639, 730640, 732639, *Polygala vulgaris*, 7364

Other axiophytes: Ajuga reptans, Anemone nemorosa, Carex caryophyllea, Carex disticha, Conopodium majus, Geum rivale, Luzula pilosa, Quercus petraea, Ranunculus bulbosus, Stellaria holostea, Thymus polytrichus, Valeriana dioica, Valeriana officinalis

Former rare or scarce species: Cerastium arvense, 7364, 1982, Miss E H Jackson

17. Brush Wood, Godscroft Wood, 7363, 7463, Habitat fine ♥♥♥

Oak and mixed woodland, wood-pasture, riverside

Selected axiophytes: Agrimonia eupatoria, 7363, Geranium sylvaticum, 7363, Helianthemum nummularium, 7363, Prunus padus, 7363, 745630, Solidago virgaurea, 7363

Other axiophytes: Ajuga reptans, Anemone nemorosa, Carex caryophyllea, Carex disticha, Conopodium majus, Geum rivale, Luzula pilosa, Quercus petraea, Ranunculus bulbosus, Stellaria holostea, Thymus polytrichus, Valeriana dioica, Valeriana officinalis

Former rare or scarce species: *Gentianella campestris*, 7463, 1953, Miss E Davidson, *Melampyrum pratense*, 7363, 1842, G Darling, *Ranunculus auricomus*, 7463, 1967, Mrs E O Pate

18. Bankend Wood, 7462, 7562, Habitat fine ♥♥♥

Oak and mixed woodland, riverside

S	Rare or scarce species	Popul ⁿ	GR-NT	10m	Date	Rec ^{der}	Comment
*	Hypericum humifusum	Small	752626	70	2005	MEB	Top of scree by domestic TV mast

Selected axiophytes: Ceratocapnos claviculata, 752625, Geranium sylvaticum, 744628, Helianthemum nummularium, 752626, Prunus padus, 750626, 754623, 756623, Solidago virgaurea, 749627, 753625

Former rare or scarce species: *Pyrola media*, 7562, 1831, Dr G Johnston, abundant, wooded and heathy bank above the school house

19. Shannabank Wood, 7562, 7661, 7662, Habitat fine ♥♥♥

Oak and mixed woodland, riverside

Selected axiophytes: Anthyllis vulneraria, 755623, Chrysosplenium alternifolium, 760622, Geranium sylvaticum, 7662, Prunus padus, 757624, 762620, Solidago virgaurea, 7662, 763619

Other axiophytes: Adoxa moschatellina, Ajuga reptans, Anemone nemorosa, Crepis paludosa, Geum rivale, Luzula pilosa, Lysimachia nemorum, Mercurialis perennis, Quercus petraea, Rhinanthus minor, Stellaria holostea, Trifolium medium

Intrusive neophytes: *Hyacinthoides x massartiana, Rhododendron ponticum, Symphoricarpos albus*

Former rare or scarce species: *Melampyrum pratense*, 7662, 1970, COB, *Pyrola media*, 7662, 1913, W B Boyd, *Ranunculus auricomus*, 7662, 1970, COB

20. Edgar's Cleugh, 7563, 7662, Habitat fragmentary

Scrub, burnsides

Selected axiophytes: Geranium sylvaticum, 768626

Other axiophytes: Ajuga reptans, Conopodium majus, Geum rivale

21. Butterwell Wood, 7661, 7761, Habitat good in part ♥♥

Oak and mixed woodland, riverside

S	Rare or scarce species	Popul ⁿ	GR-NT	10m	Date	Rec ^{der}	Comment
*	Lathraea squamaria	3 clumps	769614	03	2005	MEB	On Ulmus
*	Ranunculus auricomus	Small	769613		2005	MEB	

Selected axiophytes: Chrysosplenium alternifolium, 769613, Geranium sylvaticum, 769611, 769613, Prunus padus, 769611, 769613

Other axiophytes: Adoxa moschatellina, Ajuga reptans, Anemone nemorosa, Galium odoratum, Geum rivale, Hyacinthoides non-scripta, Iris pseudacorus, Luzula pilosa, Lychnis flos-cuculi, Lysimachia nemorum, Mercurialis perennis, Polystichum aculeatum, Quercus petraea, Stellaria holostea, Valeriana officinalis, Veronica montana

Intrusive neophytes: Doronicum pardalianches, Rhododendron ponticum

Former rare or scarce species: *Melampyrum pratense*, 7661, 1970, COB, *Mycelis muralis*, 769615, 1950, G Grahame

22. Retreat Wood, 7760, Habitat fine in part ♥♥♥

Oak and mixed woodland, riverside

S	Rare or scarce species	Popul ⁿ	GR-NT	10m	Date	Rec ^{der}	Comment
*	Carex remota		7760		1998	MEB,	
						PFB	
*	Melampyrum pratense	Modest	772604	58	2006	MEB	In Luzula sylvatica by bottom path
*		5x5m	772605	76, 79	2005	MEB	Under Quercus below track
*		10x10m	772606	32	2005	MEB	In Vaccinium myrtillus below track
*		10x10m	773606	02, 48	2005	MEB	In Vaccinium myrtillus above track
*		5x5m	773607	70	2005	MEB	Under bracken
*	Salix myrsinifolia		771605	96, 99	2006	MEB	Rocky islets in river
*			772606	41	2006	MEB	Rocky islets in river

Selected axiophytes: *Campanula latifolia*, 771605, *Equisetum sylvaticum*, 770608, *Geranium sylvaticum*, 772605, 773605, *Populus tremula*, 772605, *Prunus padus*, 7760, *Saxifraga granulata*, 772606, *Silene vulgaris*, 7760, *Solidago virgaurea*, 7760

Other axiophytes: Adoxa moschatellina, Ajuga reptans, Alchemilla filicaulis subsp. vestita, Anemone nemorosa, Cardamine amara, Conopodium majus, Crepis paludosa, Geum rivale, Luzula pilosa, Lysimachia nemorum, Mercurialis perennis, Quercus petraea, Ranunculus bulbosus, Rhinanthus minor, Stellaria holostea, Valeriana officinalis, Veronica montana

Intrusive neophytes: Doronicum pardalianches, Fallopia japonica, Heracleum mantegazzianum

Former rare or scarce species: *Blysmus compressus*, 7760, 1854, J Hardy, *Pyrola minor*, 7760, 1970, COB, *Ranunculus auricomus*, 7760, 1970, COB

23. Wild Wood, 7760, Habitat excellent in part VVV

Wet woodland, riverside

S	Rare or scarce species	Popul ⁿ	GR-NT	10m	Date	Rec ^{der}	Comment
*	Carex laevigata	6x5m	770606	80	2006	MEB	
*			771604	59	2006	MEB	At rivulet on bend in river
*	Carex remota		771604	59	2006	MEB	At rivulet on bend in river
*		Large	775604		1998	MEB	
*	Phegopteris connectilis		772604		1998	MEB,	Waddell
						JW	
*	Salix myrsinifolia		772604	29	2006	MEB	Rocky islets in river
*			772605	30	2006	MEB	Rocky islets in river
*			773605	00	2006	MEB	Rocky islets in river
*	Viburnum opulus		771604		1995	RMcB	McBeath, apparently native
*		Five	775604		1995	PSL	Lusby

Selected axiophytes: Chrysosplenium alternifolium, 7760, Gymnocarpium dryopteris, 772604, Prunus padus, 771604, Stellaria nemorum, 772604

Other axiophytes: Adoxa moschatellina, Ajuga reptans, Anemone nemorosa, Cardamine amara, Carex acutiformis, Conopodium majus, Crepis paludosa, Galium odoratum, Geum rivale, Hyacinthoides nonscripta, Iris pseudacorus, Leontodon hispidus, Luzula pilosa, Lysimachia nemorum, Mercurialis perennis, Oreopteris limbosperma, Polystichum aculeatum, Quercus petraea, Stellaria holostea, Thymus polytrichus, Valeriana officinalis

Intrusive neophytes: Doronicum pardalianches, Heracleum mantegazzianum, Symphoricarpos albus, Fallopia japonica

Former rare or scarce species: *Cirsium heterophyllum*, 7760, 1921, J H Craw, *Melampyrum pratense*, 7760, 1970, COB

24. Elba Wood, 7860, Habitat fine ♥♥♥

Oak and mixed woodland, riverside

S	Rare or scarce species	Popul ⁿ	GR-NT	10m	Date	Rec ^{der}	Comment
*	Ranunculus auricomus	25x2m	786603	89	2005	MEB	Flowers mostly perfect
*	Spergularia rubra		785604		1998	MEB	

Selected axiophytes: *Elymus caninus*, 7860, *Equisetum sylvaticum*, 788607, *Juniperus communis*, 788606, seven native bushes (with recent plantings), *Populus tremula*, 787603, *Solidago virgaurea*, 785604

Other axiophytes: Aira caryophyllea, Ajuga reptans, Anemone nemorosa, Conopodium majus, Helictotrichon pratense, Leontodon hispidus, Luzula pilosa, Ononis repens, Quercus petraea, Rhinanthus minor, Stellaria holostea, Valeriana officinalis

Intrusive neophytes: Fallopia japonica

Former rare or scarce species: Melampyrum pratense, 7860, 1970, COB

25. Avenue Wood, White Gate Wood, 7860, Habitat fragmentary Plantation, riverside

Selected axiophytes: Saxifraga granulata, 785605

Other axiophytes: Adoxa moschatellina, Ajuga reptans, Cardamine amara, Conopodium majus, Geum rivale, Luzula pilosa, Mercurialis perennis, Quercus petraea, Stellaria holostea

Intrusive neophytes: Doronicum pardalianches, Heracleum mantegazzianum

26. Aikyside Wood, 7860, 7960, 7961, Habitat fine in part ♥♥♥

Oak woodland, juniper scrub

S	Rare or scarce species	Popul ⁿ	GR-NT	10m	Date	Rec ^{der}	Comment
*	Carex laevigata		791609	78	2005	MEB	
*		8 cells	792609		2005	MEB	
*		Modest	793608	39,	2005	MEB	
				59, 97			
*		Small	793609	10	2005	MEB	
*	Hypericum humifusum	Small	792609	55	2005	MEB	

Selected axiophytes: *Gymnocarpium dryopteris*, 795609, *Helianthemum nummularium*, 791609, 791610, 792609, *Juniperus communis*, 789606, 790606, 790607, 790608, 791608, 791609, 792608, 792609, 793608, 793609, 794608, 312 native bushes (with recent plantings), *Narthecium ossifragum*, 792609

Other axiophytes: Carex acutiformis, Crepis paludosa, Dactylorhiza maculata, Galium uliginosum, Isolepis setacea, Valeriana officinalis

Former rare or scarce species: *Melampyrum pratense*, 7960, 1893, A Anderson, *Pyrola media*, 7960, 1883, A Anderson

27. Ecclaw Hill, 7567, Habitat moderately good in part ♥

Moorland bank, burnside flushes

S	Rare or scarce species	Popul ⁿ	GR-NT	10m	Date	Rec ^{der}	Comment
	Genista anglica	12x3m	752672	13, 23	2010	MEB	

Other axiophytes: Achillea ptarmica, Anemone nemorosa, Dactylorhiza fuchsii, Dactylorhiza maculata, Erica tetralix, Galium uliginosum, Luzula pilosa, Lychnis flos-cuculi, Veronica scutellata,

Former rare or scarce species: Sedum villosum, 7567, 1834, Rev A Baird

28. Edmond's Dean, Bowshiel Dean, 7667, 7767, 7768, 7866, 7867, 7967, Habitat moderately good in part ♥

Cleughs, scrub, conifer plantation, burnsides, pond

S	Rare or scarce species	Popul ⁿ	GR-NT	10m	Date	Rec ^{der}	Comment
	Melica uniflora	Small	789669	25	2010	MEB	Reedy Burn, rocks below waterfall

Charophytes: Nitella flexilis/opaca agg., 782673, 1998, MEB, pond in dean

Selected axiophytes: *Campanula latifolia*, 7867, Bowshiel, *Ceratocapnos claviculata*, 7867, Bowshiel, 769678, 771680, Edmond's Dean, 777676, 778675, 778676, Blawearie Dean, near, *Geranium sylvaticum*, 7667, Edmond's Dean, *Gymnocarpium dryopteris*, 789669, Reedy Burn, near foot, *Solidago virgaurea*, 769677, 770676, Nuts Cleugh

Other axiophytes: Achillea ptarmica, Adoxa moschatellina, Anemone nemorosa, Callitriche hamulata, Cardamine amara, Conopodium majus, Galium odoratum, Luzula pilosa, Lysimachia nemorum, Mercurialis perennis, Quercus petraea, Ranunculus aquatilis, Senecio aquaticus, Stellaria holostea, Thymus polytrichus, Triglochin palustre, Veronica scutellata

Former rare or scarce species: *Apium inundatum*, 7867, 1839, J Hardy, *Littorella uniflora*, 784673, 1960, G Grahame, *Potamogeton obtusifolius*, 782672, 1960, Dr F H Perring, *Ranunculus peltatus*, 784678, 1997, J J Day et al, *Rubus saxatilis*, 7867, 1839, J Hardy

29. Quixwood Moor, Landsend Wood, Eye Water, 7764, 7864, Habitat fragmentary

Burnside flushes, former moorland, conifer plantation

Selected axiophytes: Geranium sylvaticum, 776645, 781640, Menyanthes trifoliata, 782640

Other axiophytes: Achillea ptarmica, Ajuga reptans, Anemone nemorosa, Carex flacca, Dactylorhiza purpurella, Galium uliginosum, Luzula pilosa, Oreopteris limbosperma, Potentilla palustris, Rhinanthus minor, Stellaria holostea, Trifolium medium

Former rare or scarce species: *Lythrum portula*, 7764, 1853, J Hardy, *Platanthera bifolia*, 7764, 1883, A Anderson

Former charophytes: *Nitella flexilis/opaca agg.*, 7764, 1853, G Johnston, Eye Water about a mile below Blackburn

30. Heriot Water, **7769**, Habitat fragmentary

Scrub, conifer plantation, burnside

Selected axiophytes: Carduus tenuiflorus, 775694

Other axiophytes: Achillea ptarmica, Carex flacca, Carex pulicaris, Carex viridula subsp. brachyrrhyncha, Crepis paludosa, Dactylorhiza fuchsii, Galium uliginosum, Lychnis flos-cuculi, Lysimachia nemorum

Intrusive neophytes: Impatiens glandulifera

31. Butterdean Wood, Blackburnrig Dean, 7764, 7765, 7865, 7965, 7966, Habitat fragmentary

Conifer plantation, dean woodland, former grassland

S	Rare or scarce species	Popul ⁿ	GR-NT	10m	Date	Rec ^{der}	Comment
	Carex laevigata		791658		1999	MEB	Blackburnrig Wood
	Carex remota		7966		1999	MEB	Blackburnrig Wood
	Trientalis europaea	20 shoots	778649	59	2010	MEB	Butterdean Wood
		One	778650	64	2010	MEB	Butterdean Wood
		shoot					

Selected axiophytes: Chrysosplenium alternifolium, 7966, Equisetum sylvaticum, 786657, Geranium sylvaticum, 7865, Gymnocarpium dryopteris, 794659

Other axiophytes: Adoxa moschatellina, Ajuga reptans, Anemone nemorosa, Bromopsis ramosa, Cardamine amara, Carex disticha, Crepis paludosa, Galium odoratum, Geum rivale, Hyacinthoides non-scripta, Luzula pilosa, Lysimachia nemorum, Mercurialis perennis, Phyllitis scolopendrium, Quercus petraea, Stellaria holostea, Valeriana officinalis, Veronica montana

Former rare or scarce species: *Botrychium lunaria*, 7963, 1853, J Hardy, Butterdean Mill, old pastures above, *Carex pallescens*, 7865, 1853, J Hardy, *Carduus nutans*, 7965, 1839, J Hardy, Blackburnrig Dean, field near, possibly casual, *Carex spicata*, 7965, 1916, A H Evans, *Coeloglossum viride*, 7865, 1853, J Hardy, pastures to the north of, tolerably abundant but scattered, on the south one specimen only, *Crepis mollis*, 7965, 1839, J Hardy, Blackburn Mill, old pastures above, *Listera cordata*, 7965, 1851, Dr G Johnston, *Listera ovata*, 7965, 1853, J Hardy, Blackburn Mill, old pastures above, *Listera cordata*, 7965, 1851, Dr G Johnston, *Listera ovata*, 7965, 1853, J Hardy, *Melica nutans*, 7965, 1886, Dr C Stuart, *Melica uniflora*, 7965, 1960, AGL, *Phegopteris connectilis*, 7965, 1886, Dr C Stuart, *Pyrola minor*, 7965, 1839, J Hardy, *Rubus saxatilis*, 7965, 1839, J Hardy, *Trollius europaeus*, 7965, 1839, J Hardy, *Viburnum opulus*, 7965, 1839, J Hardy, Vicia orobus, 7765, 1853, J Hardy, lost to cultivation by 1856

32. Glen Fin, 7868, 7969, Habitat fragmentary

Acid grassland on sandy knowes

S	Rare or scarce species	Popul ⁿ	GR-NT	10m	Date	Rec ^{der}	Comment
	Carex remota	12	790687	87, 88	2010	MEB	Under Alnus
		clumps					
	Erodium cicutarium	One	790690	11	2010	MEB	
	Spergularia rubra		790689		1993	MEB	

Other axiophytes: Allium ursinum, Anemone nemorosa, Conopodium majus, Quercus petraea, Stellaria holostea, Veronica montana

33. Pease Dean, upper section, Penmanshiel Wood, 7966, 7967, 7968, 7969, Habitat excellent in part ♥♥♥♥

Conifer plantation, dean woodland, cleughs

S	Rare or scarce species	Popul ⁿ	GR-NT	10m	Date	Rec ^{der}	Comment
*	Carex remota	Two	790697	32	2010	MEB	High on steep wet bank
	Milium effusum		797683		1989	MEB	North Cleugh
*	Polystichum setiferum	Large	789696	93	2010	MEB	Side burn
*		Large	790695	37, 39	2010	MEB	
*		4 cells	790696		2010	MEB	West bank
*		4 cells	790697		2010	MEB	West bank
*		Large	791697	06,	2010	MEB	West bank, mainly
				09, 28			
	Ulex gallii	5 cells	795670		2002	MEB	With U. europaeus, Cytisus scoparius, C. multiflorus, Calluna vulgaris, Teucrium scorodonia, possible introduction
			795671	93	2002	MEB	
		5 cells	796671		2002	MEB	
			796672	30	2002	MEB	

Selected axiophytes: *Campanula latifolia*, 791698, 797678, *Ceratocapnos claviculata*, 795684, 796676, 796681, 796683, 797665, 797674, 797679, *Chrysosplenium alternifolium*, 790696, 793686, 794684, 794685, 795683, 799672, Sisterpath Cleugh, *Elymus caninus*, 790697, *Equisetum telmateia*, 791691, *Geranium sylvaticum*, 797679, *Orchis mascula*, 791698, *Solidago virgaurea*, 797675, 797675

Other axiophytes: Adoxa moschatellina, Ajuga reptans, Allium ursinum, Anemone nemorosa, Brachypodium sylvaticum, Bromopsis ramosa, Cardamine amara, Galium odoratum, Isolepis setacea, Mercurialis perennis, Phyllitis scolopendrium, Polystichum aculeatum, Quercus petraea, Stellaria holostea, Valeriana officinalis, Veronica montana

Intrusive neophytes: Allium paradoxum

Former rare or scarce species: *Carex laevigata*, 7967, 1853, J Hardy, 7968, 1853, J Hardy, *Carex remota*, 7968, 1853, J Hardy, *Crepis mollis*, 7968, 1855, J Hardy, eastern part, *Euonymus europaeus*, 7969, 1930, WFS Berwickshire County Botanical Record, *Gnaphalium sylvaticum*, 796682, 1989, MEB, forestry ride, three heads possibly from one plant, *Listera ovata*, 7968, 1856, J Hardy, *Melampyrum pratense*, 7967, 1853, Dr G Johnston, *Melica uniflora*, 7967, 1891, J Hardy, 7969, 1891, J Hardy, *Polypodium interjectum*, 7969, 1968, Miss E P Beattie, *Pyrola media*, 7968, 1886, Dr C Stuart, *Rosa pimpinellifolia*, 7968, 1881, J Hardy, *Scutellaria galericulata*, 7967, 1839, J Hardy, haugh at foot of, lost to railway 1854, 7968, 1956, Miss H M Brown, *Viburnum opulus*, 7967, 1839, J Hardy, 7969, 1944, WFS Berwickshire County Botanical Record, *Vicia orobus*, 7966, 1920, Rev J J M L Aiken

S	Rare or scarce species	Popul ⁿ	GR-NT	10m	Date	Rec ^{der}	Comment
†	Melica uniflora		784699		1989	MEB,	
						PFB	
†			785699		2000	MEB	
	Polystichum setiferum	6 cells	781695		2010	MEB	Foot of bank
		7 cells	782696		2010	MEB	Foot of bank
†		4 cells	784697		2009	MEB	
†		Large	784698	43,	2009	MEB	
				81, 88			
†		Small	784699	82	2009	MEB	
†		Small	785699	37, 63	2009	MEB	
†	[Viburnum opulus]	One	785699	44	2009	MEB	Planted

34. Tower Dean, upper section, 7769, 7869, Habitat fine in part ♥♥♥ Dean woodland

Selected axiophytes: *Campanula latifolia*, 782697, *Ceratocapnos claviculata*, 781695, *Equisetum telmateia*, 784698, *Rosa rubiginosa*, 7769, *Silene vulgaris*, 7769

Other axiophytes: Ajuga reptans, Allium ursinum, Brachypodium sylvaticum, Bromopsis ramosa, Carex flacca, Crepis paludosa, Dactylorhiza fuchsii, Galium uliginosum, Isolepis setacea, Lychnis flos-cuculi, Lysimachia nemorum, Mercurialis perennis, Phyllitis scolopendrium, Polystichum aculeatum, Quercus petraea, Stellaria holostea, Trifolium medium, Veronica montana

Intrusive neophytes: Allium paradoxum

35. Sundry arable habitats NT76, Habitat fragmentary

S	Rare or scarce species	Popul ⁿ	GR-NT	10m	Date	Rec ^{der}	Comment
	Sherardia arvensis		777622		1991	JW	Winham, Abbey St Bathans, set-
							aside
		Large	784613		1991	JW	Winham, Blackerstone, set-aside

Selected axiophytes: *Anagallis arvensis*, 770695, Stockbridge, near, *Lamium amplexicaule*, 7661, Abbey St. Bathans, 770695, Stockbridge, near, 799698, Penmanshiel Wood, above, *Lamium confertum*, 7661, Abbey St. Bathans, 765653, Blackburn Mill, 789697, Pease Dean, near, 799698, Penmanshiel Wood, above, *Lamium hybridum*, 799698, Penmanshiel Wood, above

Former rare or scarce species: *Persicaria lapathifolia*, 7869, 1839, J Hardy, Cockburnspath Tower, near, *Stachys arvensis*, 7562, 1856, J Hardy, Monynut Water, near, 7968, 1893, J Hardy, Penmanshiel

36. Sundry NT76, Habitat fragmentary

S	Rare or scarce species	Popul ⁿ	GR-NT	10m	Date	Rec ^{der}	Comment
	[Atriplex littoralis]	Large	790614	75	2001	MEB	Drakemire, A6112 near
	[Galium mollugo]	Large	782699		2009	MEB	Cockburnspath bypass, A1, sown
	Hypericum maculatum subsp. obtusiusculum	5 clumps	797664	48	2010	MEB	Penmanshiel, turning to, A1
	Lycopodium clavatum	One	751638	59	2010	MEB	Luckie Shiel, road to
	[Rosa pimpinellifolia]		762619		2010	MEB	Abbey St Bathans, planted by footbridge
	Scleranthus annuus		770694		1998	MEB	Stockbridge, nr
	Spergularia rubra	Small	785639		2010	MEB	Landsend Wood, forestry track
	[Stachys officinalis]	Small	782699	56	2009	MEB, PFB	Cockburnspath bypass, A1, sown

[Viburnum opulus]	788637	76	2010	MEB	Landsend Wood, planted
Vicia sativa subsp.	7867		1998	MEB	Bowshiel
segetalis					
	7869		1998	MEB	Tower Bridge, old A1

Charophytes: Nitella flexilis/opaca agg., 784678, 1997, J J Day, Bowshiel, pond at farm

Selected axiophytes: *Chenopodium bonus-henricus*, 762619, Abbey St Bathans, *Chrysosplenium alternifolium*, 751698, Berwick Burn, *Cystopteris fragilis*, 7661, Abbey St. Bathans, *Geranium sylvaticum*, 728600, Ellemford Bridge, *Hydrocotyle vulgaris*, 762680, Ecclaw, near, *Juniperus communis*, 765648, Quixwood, roadside near, one bush, *Menyanthes trifoliata*, 7465, Luckie Shiel, north of, [*Populus tremula*], 752639, Luckie Shiel, road to, planted, *Rosa rubiginosa*, 779699, Chesterfield Road, *Stellaria pallida*, 770695, Stockbridge, near, 772603, Edin's Hall

Former rare or scarce species: *Antennaria dioica*, 799626, 1951, G Grahame, Quixwood Moor, *Apium inundatum*, 7665, 1839, J Hardy, Blackburn Mill, *Botrychium lunaria*, 7763, 1853, J Hardy, St David's Cairn, *Carex remota*, 7469, 1853, J Hardy, Berwick Burn, [*Clinopodium acinos*], 7668, 1853, J Hardy, Ecclaw, abundantly in a grass field between here and Edmonston, casual, *Eleocharis quinqueflora*, 7668, 1839, J Hardy, Ewieside, [*Galium mollugo*], one, 787656, 1982, MEB, Blackburnrig Dean, near, reseeded field, casual, *Genista anglica*, 7961, 1949, G Grahame, Drakemire, *Lythrum portula*, 7869, 1833, Rev A Baird, Tower Farm, Cockburnspath, *Scutellaria galericulata*, 795632, 1951, G Grahame, Drakemire and Quixwood, between, *Spergularia rubra*, 7966, 1853, Dr G Johnston, Grantshouse, near, *Vicia orobus*, 7260, 1894, A H Evans, Ellemford, Whiteadder at

NT77 Cockburnspath

(resurveyed 2009)

Hectad Description

Overview

Only 8% of the coastal hectad NT77 is land that falls in Berwickshire. It lies between sea level and 140m near Hoprig. This is an interesting area with a distinct geology. It lies on the Upper Old Red Sandstone and Carboniferous Sandstones, partly overlaid by fluvio-glacial sand and gravel. The farmland is cut by dramatic deans and the coast is varied with sandy bays, shingle, cliffs and sea braes. Pease Bay has a caravan development and Cove a small picturesque harbour. Cockburnspath itself is a village of character close to the A1 trunk road and the mainline railway. Sand and gravel are extracted nearby.

Habitats

At Dunglass Dean, of which only the south side is in Berwickshire, the hill burn drops into a modest dean that deepens swiftly to a dramatic sandstone gorge. The **dean woodland** is much modified by plantings except in the gorge which is remarkable for a profusion of ferns. However there is little species diversity: while there is abundant *Phyllitis scolopendrium*, *Polystichum aculeatum* and *P. setiferum* are notably rare. This has historically been one of just two significant stations for *Carex pendula*, though this species is now establishing in a few other places from introductions. Well-naturalised *Fuchsia magellanica* is an unexpected feature of the dean. Pease and Tower Deans are two further dean woodlands that join near their foot. Only part of the deans falls in the hectad. Despite the intrusion of a road crossing, Pease Dean has the more natural woodland of oak, ash and elm. Tower Dean has suffered partial conversion to conifers but is now being restored by the Scottish Wildlife Trust and here *Polystichum setiferum* now has much its best station in Berwickshire, as what was always a good colony has spread dramatically out of the confines of the gorge onto the wooded banks, possibly assisted by climate change. *P. aculeatum* is

also well-represented and the hybrid occurs. The woodland ground flora is quite varied in both deans. *Adoxa moschatellina, Cardamine amara, Chrysosplenium alternifolium* and *Veronica montana* are well represented. *Campanula latifolia* and *Equisetum telmateia* are present. *Allium paradoxum* in Pease Dean and *Impatiens glandulifera* in Tower Dean are recent incomers.

The **sea braes** are now all un-grazed and there is much rank grassland. The modest areas of shorter turf are associated with cliff-edges and their area seems to have been reduced by eutrophication from the fields above. They remain attractive with *Armeria maritima, Leontodon hispidus, Ononis repens* and *Plantago maritima*. *Astragalus danicus* was not refound in 2009, but there is a little *Centaurium erythraea* near Cove. Coastal heath is represented only by patches of *Calluna* at Hawk's Heugh. There are some flushes with *Dactylorhiza purpurella, Carex flacca* and *Succisa pratensis* with a very little *Carex pulicaris*, others are carpeted by tall herbs with large patches of *Eupatorium cannabinum*. *Populus tremula* occurs on cliffs by Cove Harbour and *Asplenium marinum* a little to the south. The braes continue inland at the foot of Tower Dean and here, beyond the caravans, the sandy grassland was grazed until relatively recently and supported modest populations of *Erodium cicutarium, Filago minima, F. vulgaris, Myosotis ramosissima* and *Sherardia arvensis*. These populations have now been lost to coarse grasses and whins except at the very edge of the escarpment.

The **seashore** is interesting with a diversity of communities, albeit often in small quantity. The sand at Pease Bay has recently been re-colonised by *Cakile maritima* in some quantity and there are modest dunes with *Ammophila arenaria, Leymus arenarius* and *Elytrigia juncea*. One plant of *Beta maritima ssp. maritima* was seen in shingle at the back of the north part of the bay in 2009 and *Salsola kali* has occurred as a casual in the past. The two bays at Ramsheugh have more shingle than sand and there are fragments of saltmarsh among the rocks. *Glaucium flavum* is plentiful on the shingle, except where *Centranthus ruber* has colonised, and the saltmarsh has *Blysmus rufus, Carex extensa* and *Spergularia media*. One plant of *Aster tripolium* has recently established and *Suaeda maritima* and *Parapholis strigosa* have both occurred transitorily in the past. *Seriphidium maritimum* likewise appears to be somewhat transitory, being currently known only at a headland south of Cove Harbour. *Vicia lathyroides* is not prospering with only single plants being recently seen or suspected in sand at Ramsheugh and Cove Harbour. *Valerianella locusta* fares little better in the same habitat.

The fields are sandy enough to support a diverse **arable weed** flora, but there is little suitable cropping and the scarcer species are mostly encountered around Cockburnspath itself or on the sand and gravel workings. Species present include *Chrysanthemum segetum*, *Fumaria capreolata*, *F. densiflora* and *F. purpurea*. Sandy banks at Cockburnspath also support a **neutral grassland** flora with *Chenopodium bonus-henricus*, *Geranium pusillum*, *Malva neglecta* and *Silene vulgaris*. *Agrimonia eupatoria* occurs in just a few places at field boundaries while *Vicia sativa subsp. segetalis* is more widespread and perhaps an introduction.

The A1 trunk road now bypasses Cockburnspath through a rock cutting. Here the **roadside** banks have been sown with a wildflower mix and species established include *Campanula trachelium*, *Cytisus striatus*, *Galium mollugo* and *Stachys officinalis*.

GR - NT	Ref	Site	Habitats
7570, 7571, 7671,	1	Dunglass Dean (VC 81 part, also	Dean woodland including a deep
7772		VC 82)	sandstone gorge
7670, 7771	2	Cockburnspath	Ruderal habitats
7772	3	Dunglass Dean, near foot	Former coastal grassland
7772	4	Ramsheugh Bay, Reed Point	Sand, shingle and a very small saltmarsh
7871	5	Cove, Cove Harbour	Coastal grassland on braes, cliffs, sandy beach, hamlet and harbour
7870, 7970	6	Pease Dean, lower section, Tower Dean, lower section	Dean woodland
7870, 7970	7	Pease Dean, escarpment and burn foot grassland	Sandy grassland
7871, 7970	8	Pease Bay, Ewelairs	Sandy beach and coastal grassland on braes
77	9	Sundry	Arable habitats
77	10	Sundry	Sundry habitats

Index of Sites NT77 Cockburnspath

Site Register NT77 Cockburnspath

1. Dunglass Dean (VC 81 part, also VC 82), 7570, 7571, 7671, 7772, Habitat good in part ♥♥

Dean woodland including a deep sandstone gorge. The woodland above the gorge is much modified by plantings.

S	Rare or scarce species	Popul ⁿ	GR-NT	10m	Date	Rec ^{der}	Comment
	Carex pendula	Modest	7571		1983	MEB	
		Modest	763713		2009	MEB	
		Modest	763715		2009	MEB	Just above waterfall
		Modest	767717	66	2009	MEB	
		Small	769719	22	2009	MEB	By path along top of dean
		Modest	770720	29	2009	MEB	
		Modest	770721	48	2009	MEB	
		Six	771725	85, 90	2009	MEB	Near mouth of burn
	Carex remota	One	752700	19	2009	MEB	Berwick Burn
		Modest	758711	99	2009	MEB	Dean Mill Bog
	Epilobium roseum	Small	771721		1998	MEB,	
						LWG	
	Geranium pusillum	One	765714	25	2009	MEB	At foot of seat by path
	Polypodium interjectum		767717		1998	MEB	On fallen tree [likely plants on tree
							high over burn, 2009]
	Polystichum setiferum		7671		1834	AB	Baird [One in VC 82 by Berwick
							Burn, 752703, 10m cell 98, 2009]

Selected axiophytes: *Chrysosplenium alternifolium*, 752700, 752703, Berwick Burn, 755708, 756711, 757711, 761712, 768717, Dunglass Burn, *Equisetum telmateia*, 756711, *Saxifraga granulata*, 755710, 757711, Dunglass Burn

Other axiophytes: Adoxa moschatellina, Ajuga reptans, Allium ursinum, Anemone nemorosa, Brachypodium sylvaticum, Bromopsis ramosa, Cardamine amara, Crepis paludosa, Eupatorium cannabinum, Galium

odoratum, Hyacinthoides non-scripta, Lysimachia nemorum, Mercurialis perennis, Phyllitis scolopendrium, Polystichum aculeatum, Quercus petraea, Sanicula europaea, Stellaria holostea, Valeriana officinalis, Veronica montana

Intrusive neophytes: Allium paradoxum, Buddleja davidii, Rhododendron ponticum

Former rare or scarce species: [*Hypericum humifusum*], 7671, 1878, J Hardy, habitat unknown, *Melica nutans*, 7671, 1916, A H Evans, *Melica uniflora*, 7671, 1886, Dr C Stuart, *Neottia nidus-avis*, 7671, 1937, Miss M I Hope, *Pyrola media*, 7671, 1886, Dr C Stuart

2. Cockburnspath, 7670, 7771, Habitat fragmentary

Ruderal habitats around village, some on sandy soils

;	Rare or scarce species	Popul ⁿ	GR-NT	10m	Date	Rec ^{der}	Comment
	[Chelidonium majus]		768707	33	2009	MEB, PFB	Double flowers, introduction
	[Convolvulus arvensis]		770707	38	2009	MEB, PFB	Weed, introduction
			774709	27	2009	MEB, PFB	Weed, introduction
	Fumaria capreolata	Small	774710	50	2009	MEB, PFB	Det. Dr H McHaffie
	Fumaria densiflora		775711	17	2000	MEB	
	Fumaria purpurea	Large	774711	50	2000	MEB	
	[Geranium lucidum]		774711	51	2009	MEB, PFB	Foot of wall, introduction
	Geranium pusillum		776716	71	2009	MEB, PFB	Under seat by road
	Hordeum murinum		769707		1998	MEB	
	[Malva moschata]		7771		2009	MEB, PFB	Introduction
	Malva neglecta		768707	54	2009	MEB, PFB	Bank, status uncertain
			770708	91	2009	MEB, PFB	Bank, status uncertain
			772709	66	2009	MEB, PFB	Bank, status uncertain
	[Mycelis muralis]		774711	51	2009	MEB, PFB	Foot of wall, introduction
	Vicia sativa subsp. segetalis		775711	17	2000	MEB	

Selected axiophytes: *Carduus tenuiflorus*, 769707, *Chenopodium bonus-henricus*, 768707, 769707, 770708, naturalised introduction, [*Rosa rubiginosa*], 769707, hybrids, status uncertain, *Silene vulgaris*, 769707, 774710, 776716

Intrusive neophytes: Buddleja davidii, Centranthus ruber, Sedum album, Symphoricarpos albus

Former rare or scarce species: *Filago vulgaris*, 776716, 1998, MEB, railway yard, [*Hyoscyamus niger*], 7771, 1956, Miss H M Brown, introduction, *Stachys arvensis*, 7771, 1853, J Hardy, gardens

3. Dunglass Dean, near foot, 7772, Habitat lost

Apparently not the sea braes at Ramsheugh Bay, though this is uncertain. Some coastal grassland has been lost. Some records relate to ruderal habitats round buildings and some may relate to VC 82

Former rare or scarce species: [*Artemisia absinthium*], 7772, 1956, AGL, introduction, *Carex muricata subsp. lamprocarpa*, 7671, 1916, Rev J J M L Aiken, *Dianthus deltoides*, 7772, 1839, J Hardy, *Erodium cicutarium*, 7772, 1956, AGL, *Malva neglecta*, 7772, 1956, AGL, *Trifolium scabrum*, 7771, 1916, Rev J J M L Aiken, [*Valerianella dentata*], 7771, 1916, J Hardy

4. Ramsheugh Bay, Reed Point, 7772, Habitat fine ♥♥♥

Two bays with sand, shingle and a very small saltmarsh, notable for Glaucium flavum on the shingle

S	Rare or scarce species	Popul ⁿ	GR-NT	10m	Date	Rec ^{der}	Comment
*	Aster tripolium	One	777722	53	2009		Probable recent colonist
*	Blysmus rufus	2.0x0.5m	778722	21	2009		
*	Carex distans		777722	53, 72		MEB	Back of beach
*		6 cells	778722		2009		Back of beach
*	Carex extensa	4 cells	777722		2009		
*		3 cells	778721		2009		
*		4 cells	778722		2009	MEB	
*	Carex pendula	3 cells,	773722		2009	MEB	
	-	15					
*		One	777721	76	2009	MEB	Flush
*	Erophila majuscula		774722		1998	MEB	
*	Glaucium flavum	5 cells,	773723		2009	MEB	Many immature rosettes
		400					
*		8 cells,	773723		2009	MEB	Many immature rosettes
		300					
*		10	774722	39		MEB	Many immature rosettes
*		50	774722	29		MEB	Many immature rosettes
*		5 cells, 300	774723		2009	MEB	Many immature rosettes
*		3 cells, 150	774723		2009	MEB	Many immature rosettes
*		one	777722	91	2009	MEB	
*		30	778721	29	2009	MEB	Many immature rosettes
*		4 cells, 50	778721		2009	MEB	Many immature rosettes
*		3 cells, 170	778722		2009	MEB	Many immature rosettes
*		100	778722	10, 11	2009	MEB	Many immature rosettes
*	Glaux maritima		775723	,	1995		Dixon
*		3 cells	777722		2009	MEB	
*			778721	77	2009	MEB	
*			778722	21	2009	MEB	And nearby
*	Honckenya peploides	3 cells	771725		2009	MEB	Sand bar at mouth of Dunglass Burn
*			775723		1995	CD	Dixon
*		30x20m	778721		2009	MEB	
*	Juncus gerardii	Large	775723		1995	CD	Dixon
*		Large	778722		1998	MEB	
*	Myosotis ramosissima		774722		1998	MEB	
*			775723		1995		Dixon
*	Puccinellia maritima		777722	72	2009	MEB	
*			778721	77		MEB	
*			778722	40	2009	MEB	

*	Spergularia media	3 cells, 12	778721		2009	MEB	
*			778722	52	2009	MEB	
*	Triglochin maritimum		778721	59, 69	2009	MEB	
*		3 cells	778722		2009	MEB	
*	Valerianella locusta	3 cells, 5	773723		2009	MEB	
*			774722		1998	MEB	
*			775723		1995	CD	Dixon
*	Vicia lathyroides		7772		1916	JJMLA	Aiken [one probable plant 774723,
							10m cell 10, not in flower, 2009]

Selected axiophytes: Anthyllis vulneraria, 7772, Asplenium marinum, 780720, 1981, Carduus tenuiflorus, 7772, Carex otrubae, 773723, 777721, 778721, 780722, Equisetum telmateia, 780722, Ligusticum scoticum, 779722, 1984, Orchis mascula, 780722, Pinguicula vulgaris, 774722, Saxifraga granulata, 775723, 780722, Stellaria pallida, 774722, 776722

Other axiophytes: Aira caryophyllea, Allium ursinum, Armeria maritima, Brachypodium sylvaticum, Carex flacca, Cochlearia officinalis, Dactylorhiza purpurella, Eupatorium cannabinum, Helictotrichon pratense, Koeleria macrantha, Koeleria macrantha, Mercurialis perennis, Ononis repens, Phyllitis scolopendrium, Polystichum aculeatum, Silene uniflora, Thymus polytrichus

Intrusive neophytes: Centranthus ruber, Impatiens glandulifera

Former rare or scarce species: *Echium vulgare*, 7772, 1907, Rev J J M L Aiken, *Elytrigia juncea*, 7772, 1839, J Hardy, *Parapholis strigosa*, 778721, 1984, Miss H Stace, *Seriphidium maritimum*, 7772, 1893, A Anderson, [*Smyrnium olusatrum*], 7772, 1917, Sir George Taylor, probably casual, *Suaeda maritima*, 7772, 1940, WFS, *Trifolium fragiferum*, 7772, 1853, Dr G R Tate

5. Cove, Cove Harbour, 7871, Habitat good in part ♥♥

Coastal grassland on braes, cliffs, sandy beach, hamlet and harbour

S	Rare or scarce species	Popul ⁿ	GR-NT	10m	Date	Rec ^{der}	Comment
*	Atriplex laciniata		784716		2008	, ·	Crowther
						ENHS	
*	Centaurium erythraea		781717		1998	MEB	
*		Two	783716	76	2008	MEB	Heathery Heugh, crumbling bank
*		Two	784717	16, 77	2007	MEB,	
						BNC	
*	Honckenya peploides	4x1m	784716	55	2009	MEB	
*	Hordeum murinum	Small	784717	77	2009	MEB	By buildings
*	Leymus arenarius	100x5m	784716		2009	MEB	
*	Puccinellia maritima		781717		1998	MEB	
*			784717		1998	MEB,	
						PFB	
*	Rorippa nasturtium-		785716	11	2009	MEB	
	aquaticum						
*	Seriphidium maritimum		781718		1997	AG, RS	Gray, Spalding
*		10x5m	789716	41	2009	MEB	Back of shingle beach
*	Vicia lathyroides	One	784716		2008	JM,	Muscott. Dunes above beach
						ENHS	

Selected axiophytes: Anthyllis vulneraria, 783716, 789716, Asplenium marinum, 789716, Helianthemum nummularium, 783716, 785715, Orchis mascula, 785715, Populus tremula, 785716

Other axiophytes: Armeria maritima, Brachypodium sylvaticum, Briza media, Carex disticha, Carex flacca, Carex pulicaris, Cochlearia officinalis, Dactylorhiza fuchsii, Dactylorhiza purpurella, Eupatorium cannabinum, Helictotrichon pratense, Iris pseudacorus, Koeleria macrantha, Leontodon hispidus, Linum catharticum, Ononis repens, Silene uniflora, Thymus polytrichus, Trifolium medium, Triglochin palustre

Centranthus ruber, Crocosmia x crocosmiiflora, Impatiens glandulifera, Sedum album

Former rare or scarce species: *Astragalus danicus*, 783716, 1998, MEB, PFB, *Astragalus glycyphyllos*, 7871, 1936, J Brown, Sea braes near Ewelairs, *Glaux maritima*, 7871, 1970, AGL, *Trifolium arvense*, 7871, 1839, J Hardy

6. Pease Dean, lower section, Tower Dean, lower section, 7870, 7970, Habitat fine in part ♥♥♥

Dean woodland

S	Rare or scarce species	Popul ⁿ	GR-NT	10m	Date	Rec ^{der}	Comment
*	Melica uniflora		791701		1989	MEB,	Pease Dean, lower
						PFB	
*	Polypodium interjectum		7970		1979	AW	Willmot, Pease Dean
†	Polystichum setiferum		784700	89	2009	MEB	Tower Dean
†		3 cells	784701		2009	MEB	Tower Dean, upper
†			784702	73	2009	MEB	Tower Dean
†			785700	10, 20	2009	MEB	Tower Dean
†			785703	50	2009	MEB	Tower Dean
†		Large	787704	91, 92	2009	MEB	Tower Dean, lower
†			788704	02	2009	MEB	Tower Dean, lower
†			789704	63	2009	MEB	Tower Dean, lower
†			790704	13	2009	MEB	Tower Dean, lower
*		Large	792700	79	2009	MEB	Pease Dean, edge of wood and below
*			792701	32	2004	BA	Averis, Pease Dean, lower banks
†		Modest	793703	17	2009	MEB	Pease Dean, low bank
†	Viburnum opulus		7970		2009	JM,	Muscott, planted
						ENHS	_

Selected axiophytes: *Campanula latifolia*, 791701, 792701, Pease Dean, 792704, Tower Dean, *Chrysosplenium alternifolium*, 784701, 784702, Tower Dean, 791701, 792701, Pease Dean, *Elymus caninus*, 792704, Tower Dean, *Equisetum telmateia*, 791701, 791703, *Orchis mascula*, 784701, 792701, 790704

Other axiophytes: Adoxa moschatellina, Ajuga reptans, Allium ursinum, Anemone nemorosa, Brachypodium sylvaticum, Bromopsis ramosa, Cardamine amara, Conopodium majus, Eupatorium cannabinum, Festuca gigantea, Galium odoratum, Hyacinthoides non-scripta, Iris pseudacorus, Mercurialis perennis, Phyllitis scolopendrium, Polystichum aculeatum, Quercus petraea, Sanicula europaea, Stellaria holostea, Valeriana officinalis, Veronica montana

Intrusive neophytes: Allium paradoxum, Buddleja davidii, Hyacinthoides x massartiana, Impatiens glandulifera

Former rare or scarce species: *Carex remota*, 792701, 1980, COB, Pease Dean, *Clinopodium vulgare*, 785703, 1988, MEB, Tower Dean, *Euonymus europaeus*, 7870, 1930, WFS, Tower Dean, *Hordelymus europaeus*, 7970, 1885, A H Evans, Pease Dean, *Ranunculus auricomus*, 7970, 1853, Dr G Johnston, Pease Dean

7. Pease Dean, escarpment and burn foot grassland, 7870, 7970, Habitat fragmentary

Sandy grassland. Some lost to caravan park but large recent losses due to lack of grazing

S	Rare or scarce species	Popul ⁿ	GR-NT	10m	Date	Rec ^{der}	Comment
†	Erodium cicutarium	Modest	790705		1988	MEB	Escarpment
†		Small	791705	86	2009	MEB	Escarpment
†			792705		1989	MEB	Escarpment
†	Filago vulgaris	25	790705	74	2009	MEB	Escarpment
†		4 cells,	791705		2009	MEB	Escarpment
		19					
	Myosotis ramosissima	Small	786703		1989	MEB	Railway
			797707		1995	RS,	Singleton, Panter, roadside
						AJP	
†	Sherardia arvensis	Small	790705		1988	MEB	Escarpment
†	Spergularia rubra	Small	788705	55	2009	MEB	Escarpment

Selected axiophytes: Agrimonia eupatoria, 786703, Tower Dean, railway by, Carduus tenuiflorus, 7970, Tower Dean

Former rare or scarce species: *Carex muricata subsp. lamprocarpa*, 7970, 1956, Miss H M Brown, *Centaurium erythraea*, 7970, 1922, Rev J J M L Aiken, *Filago minima*, 793704, 1988, MEB, burn foot, *Filago vulgaris*, 793704, 794706, 1989, MEB, burn foot, *Trifolium arvense*, 7970, 1839, J Hardy

8. Pease Bay, Ewelairs, 7871, 7970, 7971, Habitat good in part ♥♥

Sandy beach and coastal grassland on braes, modified by recreational use and caravan park

S	Rare or scarce species	Popul ⁿ	GR-NT	10m	Date	Rec ^{der}	Comment
*	Ammophila arenaria	Large	789712		2009	MEB	
		Large	793708		2009	MEB	
	Astragalus danicus		797707		1995	RS,	Singleton, Panter, roadside east of
						AJP	Pease Bay
	Atriplex laciniata		792709	62	2009	MEB	
		Modest	793709	00	2009	MEB	
*			790711	07	2009	MEB	
*			791710	41	2009	MEB	
	Beta vulgaris subsp.	One	789713	82	2009	MEB	Presumed recent colonist
	maritima						
	Cakile maritima	6 cells,	792709		2009	MEB	
		75					
		5 cells	793708		2009	MEB	
		One	794708	45	2009	MEB	
*		One	791710	23	2009	MEB	
*		Large	792710		2009	PFB	
	Carex arenaria		791709	86	2009	MEB	
		5 cells	792709		2009	MEB	
		Large	793708		2000	MEB	
	Coronopus squamatus	One	792708		2009	PFB	Caravan park, by tarmac
*	Elytrigia juncea		789711	98	2009	MEB	
		Small	792708		1986	MEB	
			793708		2000	MEB	
*			790711	07	2009	MEB	And nearby
	Elytrigia x laxa		793708		2000	MEB	Det. Dr T A Cope
			794708	16	2009	MEB	· · · · · · · · · · · · · · · · · · ·
	Erodium cicutarium		792708		1998	MEB	

.14			501510	20	2000) (ED	
*			791710	30	2009	MEB	
	Fumaria officinalis		792708	36	2009	MEB	Casual by burn
	subsp. wirtgenii						
	Fumaria purpurea		792708	36	2009	MEB	Casual by burn
	1 1			50			
	Glaux maritima		7970		1989	JM,	Muscott
						ENHS	
	Honckenya peploides		798708	81	2002	MEB	
*			790711	07	2009	MEB	And nearby
*	Leymus arenarius		789711	98	2009	MEB	
			792709		2009	MEB	
		Large	793708		2009	MEB	
*			790711	07	2009	MEB	And nearby
	Sherardia arvensis		797707		1995	RS,	Singleton, Panter, roadside
						AJP	
*	Vicia sativa subsp. segetalis	Small	789713	77	2009	MEB	Cliff top path

Selected axiophytes: Agrimonia eupatoria, 7971, Elytrigia x laxa, 794708, Equisetum telmateia, 793706, Helianthemum nummularium, 797708, Orchis mascula, 798709, Polygala vulgaris, 7970, 1979, [Rosa rubiginosa], 7970, status uncertain, Saxifraga granulata, 7970, Stellaria pallida, 792707, 793708, 795708

Other axiophytes: Aira caryophyllea, Armeria maritima, Brachypodium sylvaticum, Briza media, Carex flacca, Cochlearia officinalis, Conopodium majus, Dactylorhiza fuchsii, Dactylorhiza purpurella, Eupatorium cannabinum, Helictotrichon pratense, Koeleria macrantha, Leontodon hispidus, Linum catharticum, Ononis repens, Ranunculus bulbosus, Stellaria holostea, Thymus polytrichus, Trifolium medium

Intrusive neophytes: Crocosmia x crocosmiiflora, Impatiens glandulifera, Rosa rugosa

Former rare or scarce species: *Anthriscus caucalis*, 793707, 1992, MEB, PFB, *Glaucium flavum*, 7970, 1886, Dr C Stuart, *Malva neglecta*, 7970, 1955, AGL, status uncertain, *Mertensia maritima*, 7970, 1913, W B Boyd, *Ophioglossum vulgatum*, 7970, 1882, J Hardy, *Salsola kali subsp. kali*, 7970, 1960, Dr F H Perring & BSBI party, *Thalictrum minus*, 7970, 1886, Dr C Stuart, *Vicia lathyroides*, 7871, 1957, AGL

9. Sundry arable habitats NT77, Habitat fragmentary

S	Rare or scarce species	Popul ⁿ	GR-NT	10m	Date	Rec ^{der}	Comment
	Chrysanthemum	Small	782712	22	2001	MEB	Cove farm, arable edge
	segetum						

Selected axiophytes: *Lamium amplexicaule*, 7772, Dunglass Bridge, roadsides near, *Lamium confertum*, 7870, Tower Dean, near, 7871, Cove Farm, 772717, Cockburnspath, 782711, Cove Farm, near, 782712, Cove Farm, 794706, Pease Bay Coast

Former rare or scarce species: *Centaurea cyanus*, 7771, 1938, WFS, Cockburnspath, near, *Papaver argemone*, 7671, 1894, J Hardy, Dunglass Dean, near, *Sherardia arvensis*, 7771, 1952, Mrs E K Swinton, Dunglass Dean, near, *Silene noctiflora*, 7771, 1951, Mrs E K Swinton, Cockburnspath, cornfield near

S	Rare or scarce species	Popul ⁿ	GR-NT	10m	Date	Rec ^{der}	Comment
	[Atriplex littoralis]		776717	48	2001	MEB	AI, Cockburnspath roundabout,
							roadside halophyte
			771722	70	2009	MEB	A1, roadside halophyte
	[Galium mollugo]	Large	780703		2009	MEB	A1, road cutting, sown
		Large	782701		2007	MEB	A1, road cutting, sown
	[Rosa pimpinellifolia]	Several	771721	57	2009	MEB	Dunglass Dean, hedge near, planted
	Rubus caesius	Large	789707	77	2009	MEB,	Pease Bay, roadside above
						PFB	
	[Stachys officinalis]	Large,	782700		2009	MEB	A1, road cutting, sown
		300m					
	Vicia sativa subsp.	One	756706	68	2009	MEB	Dunglass Burn, above
	segetalis						
			775720		1998	MEB	A1, near Dunglass Dean
			783717		1998	MEB,	Cove, near
						PFB	

10. Sundry NT77, Habitat fragmentary

Selected axiophytes: *Agrimonia eupatoria*, 786713, Cove Farm, near, *Carduus tenuiflorus*, 772704, Cockburnspath Sand Quarry, *Knautia arvensis*, 7871, Cove Farm, [*Rosa rubiginosa*], 772701, Neuk Farm, stats uncertain, *Silene vulgaris*, 772701, Neuk Farm, *Stellaria pallida*, 774720, Dunglass Dean, A1 near

Former rare or scarce species: [*Bromus hordeaceus subsp. thominei*], 7771, 1960, Dr F H Perring & BSBI party, Cockburnspath, near, status unknown, *Catapodium rigidum*, 7871, 1856, J Hardy, Linhead, braes below railway, [*Lepidium campestre*], 7671, 1834, Rev A Baird, Dunglass Dean, banks by, status unknown

NT83 Coldstream (resurveyed 2010)

Hectad Description

Overview

Only 5% of the hectad NT83 is in Berwickshire. It lies between 8m on the Tweed at Coldstream and 52m at Homebank. The geology is calciferous sandstones of the Carboniferous overlain with glacial drift. This is good agricultural land, indeed Lees Haugh is the best in the county.

The river Tweed is the dominant feature and there are some fragments of natural grassland by the riverside. The aquatic flora of the river has survived to a remarkable extent. The Leet Water is also a feature.

The Hirsel Estate has woodlands that do relate back to earlier more natural habitat as well as grassland and wetland. Coldstream Golf Course lies on this estate by the Leet Water.

The town of Coldstream is prominent.

Habitats

The **Leet Water** is a **wildlife corridor** across the heart of the agricultural land of the Merse with grassland, wetland and fragmentary woodland. This corridor continues through to its junction with the Tweed. Below The Hirsel *Rumex conglomeratus* occurs at the river margin near *Schoenoplectus lacustris*, while a haugh area supports *Festuca pratensis* and *X Festulolium*

loliaceum with a little *Agrimonia eupatoria*. The woodland has *Brachypodium sylvaticum* and *Hypericum hirsutum* and a little *Mycelis muralis*. While this is a natural habitat for the *Mycelis*, the plants are probably just outliers of the large populations on walls in Coldstream and at The Hirsel and it is perhaps best considered as an introduction, as elsewhere in Berwickshire.

Away from the Leet Water **species-rich grassland** is almost confined to the banks of the Tweed. Opposite Carham there is an exposure of limestone with an interesting assemblage of plants including *Cerastium arvense, Echium vulgare* and *Galium boreale*. *Allium carinatum* has recently colonised on riverside rocks nearby. *Rosa rubiginosa* occurs here, at a species-rich road verge by the A697 at Fireburnmill and by the Leet Water. It may well be native. Below Fireburnmill there is a river wall built of limestone which had *Galium boreale* in 1997. The top of the wall has since been colonised by dense scrub so waders will be needed to revisit it. The riverside here boasts *Ononis repens* and *Origanum vulgare* but *Plantago media* was last recorded in 1960, though there is an intriguing record of this species from 1987 at the southwest corner of Dundock Wood. *Knautia arvensis* is occasional on the riverside retaining wall. Here it is not so much the wall itself but a steep bank immediately above it that is species-rich. The *Cerastium arvense, Myosotis ramosissima, Trifolium striatum* and *Valerianella locusta* that occur here are probably relicts of former sandy grassland. *Galium mollugo* is still found by the drive to The Hirsel, but recent grassland management has severely reduced it.

Amongst the introductions at the **riverside** *Allium vineale* is increasing modestly while *Heracleum mantegazzianum* has been extensively controlled but is far from eradicated. The colourful *Impatiens glandulifera* is popular with the fishing community, which is a mercy as it appears uncontrollable, while *Scrophularia umbrosa* is long-naturalised. *Crambe hispanica* escaped in quantity when a crop at Lees Haugh flooded in 2005 and flowered plentifully where silt was deposited but has barely persisted whereas *Poa palustris* appears to have persisted unnoticed there for a century or more at muddy river margins, but in very small quantity. *Myosoton aquaticum* and *Rorippa x anceps* appear to be recent arrivals at Lees Haugh.

The River Tweed **aquatic species** are well represented in the hectad: *Potamogeton lucens*, *P. x* salicifolius, *P. pectinatus* and *P. perfoliatus* form the core of the pondweed community that is well developed where the river runs over rock shelves by Fireburnmill but less so in the more sluggish section at Lees Haugh. *Potamogeton pusillus* was recorded in several monads in 1971 but has not been seen in the hectad since then. With *Ranunculus pencillatus* the taxon traditionally recognised as *Ranunculus fluitans* is occasional, but it is probably a hybrid clone rather than the species in view of its low fertility. *Ranunculus x kelchoensis* has recently been found at Fireburnmill.

The **arable fields** are too well farmed to have much of a weed flora. *Fumaria densiflora* was noted near the Lithtillum Burn in 1979 but not since. However *Polygonum rurivagum* appeared near Fireburnmill in 1992 and has persisted. *Borago officinalis* was grown as a crop at Lees Haugh and has it has persisted there as a weed.

The **ruderal habitats** at Coldstream are interesting mainly because of the extensive network of tall stone walls and the curious walkway above the Tweed where there is a retaining wall topped by somewhat unstable sun-baked sandy banks. *Mycelis muralis* is plentiful on walls while *Lactuca virosa* is a long-established feature of the banks with *Calendula officinalis* a more recent arrival that is now fairly well naturalised. At the foot of the walls nearest the river *Malva neglecta* is found with *Valerianella locusta* and *Veronica polita*. The latter is also occasional in paved areas about the town. *Centranthus ruber* is plentiful while *Buddleja davidii* and several *Cotoneaster* species are more recent arrivals.

GR - NT	Ref	Site	Habitats
8038, 8039	1	Carham, Tweed opposite	Riverside limestone rocks, aquatic
8139, 8238, 8239, 8338, 8339	2	Fireburnmill, Tweed near	Riverside, aquatic
8139, 8239	3	Dundock Wood	Policy woodland
8339	4	Coldstream, Leet Water at	Riverside
8339, 8439	5	The Lees	Policies, riverside
8438, 8439, 8538, 8539	6	Lees Haugh	Riverside, aquatic
8439	7	Coldstream, west section	Ruderal, riverside, aquatic
83	8	Sundry	Arable habitats
83	9	Sundry	Sundry habitats

Index of Sites NT83 Coldstream

Site Register NT83 Coldstream

1. Carham, Tweed opposite, 8038, 8039, Habitat moderately good in part ♥ Riverside limestone rocks, aquatic

S	Rare or scarce species	Popul ⁿ	GR-NT	10m	Date	Rec ^{der}	Comment
*	Cerastium arvense	Modest	800389	12, 21	2010	MEB,	Limestone crag
						MF	
*	Echium vulgare	Small	800389	02,	2010	MEB,	Limestone crag
				12, 21		MF	
*	Galium boreale	Small	800388	79	2006	MEB	Limestone crag, low by river
*		Small	800389	12, 21	2006	MEB	Limestone crag
*	Hypericum x		800389	02	2010	MEB,	Above limestone crag
	desetangsii					MF	
*	Potamogeton x	Large	801389	13	2006	MEB	
	salicifolius						
*			806394		1997	MEB	
*		Large	807393	03	2010	MEB,	
						MF	
*	Stellaria neglecta	Small	805392		1997	MEB	Scrawling patch

Selected axiophytes: *Campanula latifolia*, 800389, *Carex acuta*, 800389, *Knautia arvensis*, 801389, *Lamium amplexicaule*, 8039, *Potamogeton perfoliatus*, 806394, *Ranunculus fluitans*, 806394, *Rosa rubiginosa*, 800389, *Stellaria nemorum*, 800389, 803390

Other axiophytes: Allium ursinum, Brachypodium sylvaticum, Cardamine amara, Eupatorium cannabinum, Festuca gigantea, Iris pseudacorus, Mercurialis perennis, Origanum vulgare, Scirpus sylvaticus, Stellaria holostea, Valeriana officinalis, Veronica montana, Vulpia bromoides

Former rare or scarce species: Potamogeton pusillus, 8039, 1971, NTHH

2. Fireburnmill, Tweed near, 8139, 8238, 8239, 8338, 8339, Habitat good in part ♥♥

Riverside, aquatic

S	Rare or scarce species	Popul ⁿ	GR-NT	10m	Date	Rec ^{der}	Comment
*	Cerastium arvense		822390		1997	MEB	
*	Galium boreale		822390		1997	MEB	
	Geranium pusillum	Large	820392	80	2010	MEB, MF	Lane verge
*	Hypericum x desetangsii		811394	60	2006	MEB	
*			821390	91	2010	MEB, MF	
*	[Malva moschata]		816392	02	2006	MEB	Presumed introduction
*			821393		1997	MEB	
*	Potamogeton x salicifolius		811393	69	2006	MEB	
*		Large	812393	38	2006	MEB	
*			813393	75	2006	MEB	
*		Large	813394		1997	MEB	Near mouth of burn
*			823389	12, 31	2006	MEB	
*	Ranunculus x kelchoensis	One	819390	37	2006	MEB	

Selected axiophytes: *Knautia arvensis*, 812394, 821390, 822393, *Potamogeton pectinatus*, 810394, 811393, 814393, 817391, 8239, *Potamogeton perfoliatus*, 810394, 817391, *Ranunculus fluitans*, 813393, 819390, 820390, *Stellaria nemorum*, 8239

Other axiophytes: Brachypodium sylvaticum, Festuca gigantea, Ononis repens, Origanum vulgare, Ranunculus aquatilis, Ranunculus bulbosus, Scirpus sylvaticus, Stellaria holostea

Former rare or scarce species: *Apium inundatum*, 8239, 1960, DGL, *Hippuris vulgaris*, 8239, 1953, Mrs E K Swinton, *Plantago media*, 8239, 1960, AGL, *Potamogeton pusillus*, 8139, 8238, 8239, 1971, NTHH, [*Rosa pimpinellifolia*], 8239, 1983, MEB, not native, *Schoenoplectus lacustris*, 8239, 1965, Prof G A Swan

3. Dundock Wood, 8139, 8239, Habitat fragmentary

Policy woodland

S	Rare or scarce species	Popul ⁿ	GR-NT	10m	Date	Rec ^{der}	Comment
*	Plantago media		8239		1987	DW	Mrs D Walton, southwest corner of
							wood

Selected axiophytes: [Populus tremula], 820395, planted

Other axiophytes: Ajuga reptans, Veronica montana

Intrusive neophytes: Rhododendron ponticum

4. Coldstream, Leet Water at, 8339, Habitat fragmentary Riverside

S	Rare or scarce species	Popul ⁿ	GR-NT	10m	Date	Rec ^{der}	Comment
	[Convolvulus arvensis]		8339		1997	MEB	Coldstream, Leet side
	Hypericum x desetangsii	Large	835398	77	2010	MEB, MF	
	[Mycelis muralis]		830399	56	2009	MEB	Woodland, presumed introduction, naturalised in native-type habitat
		One	839397	34	2010	MEB, MF	Woodland bank, presumed introduction, naturalised in native- type habitat
	Rumex conglomeratus	One	837397	86	2010	MEB, MF	Fen by Leet
	Schoenoplectus lacustris	Large	835398	54	2010	MEB, MF	West side of Leet

Selected axiophytes: Agrimonia eupatoria, 835398, Carex riparia, 8339, Lamium amplexicaule, 8339, Rosa rubiginosa, 8339, Saxifraga granulata, 8339, Silene vulgaris, 844388

Other axiophytes: Bromopsis ramosa, Carex acutiformis, Festuca pratensis, Geum rivale, Iris pseudacorus,

Intrusive neophytes: Heracleum mantegazzianum, Hyacinthoides x massartiana

5. The Lees, 8339, 8439, Habitat fragmentary

Policies, riverside

S	Rare or scarce species	Popul ⁿ	GR-NT	10m	Date	Rec ^{der}	Comment
*	[Allium vineale]		840390		1997	MEB, PFB	Presumed introduction
	[Carex divulsa subsp. leersii]		840390		1997	MEB, PFB	Presumed introduction as woodland ground flora
*	Cerastium arvense		840390	54	2010	MEB, MF	
*			841390	13	2010	MEB, MF	
	Lathraea squamaria	Large	842390	32	2010	MEB, MF	On <i>Taxus</i> , or <i>Populus alba</i> under <i>Taxus</i> , colony on bank between mill lade and pond
*	[Malva moschata]		840390	35	2010	MEB, MF	Presumed introduction
*	Myosotis ramosissima		840390		1997	MEB, PFB	
*	Trifolium striatum		840390		1997	MEB, PFB	
*	Valerianella locusta		840390		1997	MEB, PFB	

Selected axiophytes: Lamium amplexicaule, 840390, Potamogeton perfoliatus, 8439, Primula veris, 840390

Other axiophytes: Adoxa moschatellina, Alisma plantago-aquatica, Allium ursinum, Brachypodium sylvaticum, Conopodium majus, Iris pseudacorus, Mercurialis perennis, Ononis repens, Origanum vulgare, Ranunculus bulbosus, Scirpus sylvaticus, Stellaria holostea, Valeriana officinalis, Veronica montana

Intrusive neophytes: Allium paradoxum, Doronicum pardalianches, Heracleum mantegazzianum, Hyacinthoides x massartiana, Impatiens glandulifera, Rhododendron ponticum, Sedum album, Symphoricarpos albus

Former rare or scarce species: *Epipactis helleborine*, 8439, 1949, Mrs E K Swinton, Coldstream, near, could relate to anywhere on Hirsel estate, [*Filipendula vulgaris*], 8439, 1832, Dr R C Embleton, could be introduction, *Potamogeton pusillus*, 8338, 1971, NTHH, *Potamogeton x salicifolius*, 8338, 8339, 1971, NTHH, *Pulicaria dysenterica*, 8339, 1831, Dr R C Embleton

6. Lees Haugh, 8438, 8439, 8538, 8539, Habitat fragmentary

Riverside, aquatic

S	Rare or scarce species	Popul ⁿ	GR-NT	10m	Date	Rec ^{der}	Comment
	[Chelidonium majus]	Modest	841394	33, 55	2007	MEB	Double-flowered introduction
	[Malva moschata]		846394	86	2007	MEB	White-flowered introduction
			853386	17	2006	MEB	Presumed introduction
*	Persicaria lapathifolia	Small	854390	95	2006	MEB	Several on shingle
*	Potamogeton x		8539		2004	RVL,	
	salicifolius					TJP	
*			848393	81	2006	MEB	
*	[Sparganium emersum]		8539		2004	RVL,	Very unexpected and possibly casual
						TJP	or indeed an error [MEB]

Selected axiophytes: *Knautia arvensis*, 853391, *Potamogeton pectinatus*, 8539, *Potamogeton perfoliatus*, 8539, *Ranunculus fluitans*, 8539, *Solanum dulcamara*, 849392, *Zannichellia palustris*, 8539

Other axiophytes: Ononis repens, Origanum vulgare

Former rare or scarce species: *Potamogeton pusillus*, 8438, 8538, 8539, 1971, NTHH, *Potamogeton x salicifolius*, 8438, 8538, 1971, NTHH, *Veronica catenata*, 8439, 1831, Prof J H Balfour

7. Coldstream, west section, 8439, Habitat fragmentary

Ruderal, riverside, aquatic

S Rare or scarce species	Popul ⁿ	GR-NT	10m	Date	Rec ^{der}	Comment
Aethusa cynapium	Two	840395		2010	MEB	By small bridge
[Chelidonium majus]	One	844398	38	2009	MEB	On bank, introduction
Echium vulgare	One	844398	36	2010	MEB	Crumbling bank above river
Lactuca virosa	Modest	844398	38	2006	MEB, PFB	
	Modest	844399	51	2009	MEB	
	Large	845399	27, 59	2010	MEB	
[Malva moschata]		845399	38, 59	2010	MEB	Presumed introduction
[Malva neglecta]		841395	74	2010	MEB	Presumed introduction, well naturalised
		842395	36, 87	2010	MEB	Near wall by Tweed, presumed introduction, well naturalised
[Mycelis muralis]		840399	87	2010	MEB	Presumed introduction
		842395	29	2010	MEB	Presumed introduction
	Large	843397	Ten	2010	MEB	On wall, presumed introduction
		844399	73	2006	MEB, PFB	Presumed introduction
Valerianella locusta		842395	15, 67	2006	MEB, PFB	On wall and at foot
Veronica polita		839395	45	2010	MEB,	Pavement crack

				MF	
Veronica polita	842396	34	2006	MEB,	Paved area
				PFB	
	843396	81	2006	MEB,	
				PFB	
	844397	09	2010	MEB	Near wall by Tweed
	844398	12	2010	MEB	Near wall by Tweed
	844399	73	2006	MEB,	
				PFB	

Selected axiophytes: Chenopodium bonus-henricus, 8439, Lamium amplexicaule, 844398, Solanum dulcamara, 8439

Other axiophytes: Phyllitis scolopendrium

Intrusive neophytes: Buddleja davidii, Centranthus ruber, Fallopia japonica, Heracleum mantegazzianum

Former rare or scarce species: *Potamogeton x salicifolius*, 8439, 1971, NTHH, *Potentilla argentea*, 8439, 1959, Prof G A Swan, Leet Water, *Sambucus ebulus*, 8439, 1834, Miss E Bell, *Senecio erucifolius*, 8439, 1845, Rev T S Goldie, Tweedside

8. Sundry arable habitats NT83, Habitat fragmentary

Former rare or scarce species: *Chrysanthemum segetum*, 8239, 1831, Dr R C Embleton, Fireburnmill, near, *Fumaria densiflora*, 813397, 1979, N F Stewart, Lithtillum Burn, *Silene noctiflora*, 8239, 1960, AGL, Fireburnmill, near, *Viola tricolor subsp. tricolor*, 8339, 1962, Mrs E K Swinton, Coldstream, near

9. Sundry NT83, Habitat fragmentary

S	Rare or scarce species	Popul ⁿ	GR-NT	10m	Date	Rec ^{der}	Comment
	[Atriplex littoralis]	One	820394	46	2010	MEB,	Dundock Wood, A697 near, roadside
						MF	halophyte
			820396		1999	MEB	Dundock Wood, A697 near, roadside
							halophyte
			821393		1999	MEB	Fireburnmill, near, roadside
							halophyte
	[Carex pendula]	One	837395		1993	MJ	Jordan, The Hirsel, near gate,
							probably an escape
	[Convolvulus arvensis]	Large	820393	65	2006	MEB	Fireburnmill, colony at top of track
							by main road
	Galium mollugo	Small	832397	90	2010	MEB	The Hirsel, colony on bank in gap in
							hedge
	[Rosa pimpinellifolia]		834396	04	2010	MEB	The Hirsel, hedge by drive, large
							form, planted
	[Viburnum opulus]		832397	90	2010	MEB	The Hirsel, planted

Selected axiophytes: *Rosa rubiginosa*, 821393, 822393, A697 Fireburnmill, road verge, *Silene vulgaris*, 821393, 822393, A697 Fireburnmill, road verge, *Stellaria nemorum*, 845386, Scottish field opposite Lees Haugh, south of Tweed

NT84 Swinton (resurveyed 2009)

Hectad Description

Overview

81% of the hectad NT84 is in Berwickshire. It lies between 3m on the Tweed at Blount Bank and 95m at Hirsel Law. The geology is calciferous sandstones of the Carboniferous overlain with glacial drift. This is the heart of The Merse with much good agricultural land. It was not always so. When the botanists came to record the flora in the 1830's it was but a generation since drainage had destroyed much of the remaining wetland that lay in hollows between 'rigs' of drier ground in a corrugated landscape shaped by the ice sheets of the last ice age. Almost the full range of plant species formerly present was still there to be found in the 1830's, albeit often in fragmented habitats, but many species have gradually succumbed to further drainage and eutrophication so that it is now difficult to visualise the former habitats on the ground.

Part of The Merse is drained by the Leet Water, which cuts across the general lie of the land and meanders for several kilometres across haughs between grassy banks. There its flora has fared better, though the aquatic flora has largely been lost to eutrophication. On a larger scale the river Tweed also cuts across the lie of the land and there is some natural grassland both by the riverside itself and where there are steep banks. These banks were once wooded, and some are again today, but almost all natural woodland in the area was lost in centuries of Border conflict. However the aquatic flora of the Tweed has survived to a remarkable extent.

Nevertheless there are some great landed estates where a range of habitats survive. The Hirsel Estate, to which public access is provided on a particularly generous scale, has extensive woodlands that do relate back to earlier more natural habitat as well as grassland and wetland. Further habitat of interest occurs on the Ladykirk and Milne Graden estates, some of it accessible from the riverside walks.

Swinton is the principal village, while a small part of Coldstream extends into the hectad. Lennel and Ladykirk are smaller settlements.

Habitats

Formerly there were modest areas of **lowland heath** at Birgham Muir and Skaithmuir along a ridge of sandy ground. The heath was sandy and supported southern species not known elsewhere in Berwickshire such as *Genista tinctoria*. Some of this heath is now woodland and heathland species survive in small quantity on the rides: *Centaurium erythraea* in Lithtillum Wood and *Potentilla x mixta* there and in Dunglass Wood, though *Calluna* appears to have died out in the last 50 years.

The more extensive **woodlands** lie on the Hirsel estate and some are associated with **wetland habitats**. Lithtillum Loch is drained but there is a pond in the marsh that remains and here *Rumex maritimus* survives precariously on the muddy margins. The marsh is dominated by *Carex riparia* and willows while *Mentha arvensis* occurs on the woodland rides adjacent. Birgham Wood is described under hectad NT73 but there is a good colony of *Cirsium heterophyllum* in a wet glade within willow carr, near the new pond that has unfortunately destroyed a second colony. The wooded policies at The Hirsel contain many old trees, in some places with a shrubby understory and open glades. These have allowed *Primula veris* to prosper with a double-flowered variety of *Saxifraga granulata*, doubtless naturalised from an introduction. *Mycelis muralis* is widespread and may be an accidental introduction that has spread. The woods at a distance from the house are

managed in a way that preserves some more natural features. Notable relict species are *Pyrola minor* and *Gymnocarpion dryopteris*, but *Listera ovata* has not been seen since 1985. Both *Betula pendula* and *B. pubescens* are frequent and this is perhaps the one area in Berwickshire where *B. pendula* might have a true native population. Elsewhere it is naturalised from plantings and now much planted, almost to the exclusion of *B. pubescens*. There is short elm dean by the Graden Burn in the private policies of Milne Graden with abundant *Allium ursinum*. Here *Campanula latifolia* is presumably native but *Mycelis muralis* and *Milium effusum* are probably introductions.

The **Leet Water** is notable as a **wildlife corridor** across the heart of the agricultural land of The Merse with grassland, wetland and fragmentary woodlands. At The Hirsel *Senecio aquaticus*, with the hybrid *S. x ostenfeldii*, and *Rumex conglomeratus* occur in the cattle-plodged river margins while the haugh fields support *Festuca pratensis* and *X Festulolium loliaceum* with *Alchemilla* species. Throughout the corridor the banksides have much *Brachypodium sylvaticum* with frequent *Hypericum hirsutum* and a little *Agrimonia eupatoria*. In Rough Haugh and Wylie Cleugh there are very extensive stands of *Carex riparia* with a little *C. acuta* and *C. otrubae*. There are a few modest colonies of *Schoenoplectus lacustris* in the Leet itself or at its banks.

Elsewhere in the hectad **species-rich grassland** is almost confined to the banks of the Tweed. However at Ladykirk there is a steep grass field, sadly now under-grazed, with *Centaurium erythraea* and *Myosotis ramosissima*. The roadside verges are sometimes quite broad and some grassland species are preserved in them: *Agrimonia eupatoria* in several places, *Knautia arvensis* more rarely, *Silaum silaus* only at Butterlaw and *Galium boreale* remarkably near Hirsel Law crossroads. *Sedum telephium* also occurs near Hirsel Law but is probably naturalised from dumped material. *Galium mollugo* has several colonies at The Hirsel and again south of Swintonmill. *Cicerbita macrophylla* is now quite frequent by roadsides as is *Hyacinthoides x massartiana*. *Calystegia sepium* is so plentiful on hedges that it is now difficult to appreciate that this was a novelty when first recorded in Berwickshire at Ladykirk in 1829, seemingly introduced with hedging plants. The parkland at Ladykirk House has old ridge and furrow visible and there *Ranunculus bulbosus* is plentiful on the ridges.

There are few **ponds**. Much the largest is Hirsel Lake. This has a modest aquatic flora where *Ceratophyllum demersum* and *Potamogeton pusillus* have now been joined by *Lemna minuta*. At the margin there is much *Solanum dulcamara* and a little *Carex vesicaria*, while *Scutellaria galericulata* was recorded in 1997 in a reed bed, now the only colony known in Berwickshire if indeed it is still present. A pond at Morningbank which seems to be a remnant of a former oxbow of the Leet Water has a strong colony of *Schoenoplectus tabernaemontani*, the only Berwickshire station, while a pond at Little Swinton has a colony of *Veronica catenata* and also the hybrid *V. x lackschewitzii*. A pit in Newton Quarry may still have the charophytes *Chara globularis/virgata agg.* and *C. vulgaris*. Here the scrub adjacent has a colony of *Vicia tetrasperma* as a presumed introduction.

The **River Tweed** aquatic species are well represented in the hectad: *Potamogeton lucens*, *P. x* salicifolius, *P. pectinatus* and *P. perfoliatus* form the core of the pondweed community and are frequent while the status of *P. pusillus* and *P. x olivaceus* is uncertain. *P. x bottnicus* is currently known only at the foot of the pool below Blount Bank. With *Ranunculus pencillatus* a taxon traditionally recognised as *Ranunculus fluitans* is occasional, but it is probably a hybrid clone rather than the species in view of its low fertility. *Elodea nuttallii* is a recent arrival. The banksides are varied with some sandstone rock exposures, dry grassland and woodland fragments. *Lactuca virosa* is well represented at Coldstream and occurs again below Lennel, above Milne Graden and at Blount Bank. *Campanula latifolia* is occasional in woodland, as are *Carduus tenuifolius*, *Knautia arvensis* and *Origanum vulgare* on dry banks and *Carex acuta* is frequent at the river's edge. Near Ladykirk House the sandstone rock sharbour an amazing colony of *Asplenium marinum* at a

considerable distance from the sea, though ivy has been encroaching and has had to be cut back. Here too is *Ballota nigra*. *Galium boreale* survives on rocks by the river at Blount Bank with *Rubus caesius* nearby. Amongst the introductions *Acorus calamus*, *Allium vineale*, *Butomus umbellatus* and *Silybum marianum* are increasing modestly, *Lysimachia vulgaris* and *Scrophularia umbrosa* are long-naturalised while *Glyceria maxima* is increasing extravagantly. *Heracleum mantegazzianum* has been extensively controlled but is far from eradicated. *Crambe hispanica* escaped in quantity when a crop flooded in 2005 at Lees Haugh and flowered plentifully where silt was deposited but has barely persisted while *Poa palustris* appears to have persisted unnoticed for a century or more at muddy river margins, but in very small quantity. It is not known how long *Myosoton aquaticum* has been present at Milne Graden. A recent colonist above Tweedmill is *Cochlearia megalosperma* which has naturalised in quantity on a dripping rock face.

The **arable fields** have but a poor weed flora. *Aethusa cynapium* was noted near Butterlaw while *Anagallis arvensis, Lamium amplexicaule, L. confertum, L. hybridum* and *Persicaria lapathifolium* are infrequent. *Mentha arvensis* is not recorded as an arable weed, being known solely on woodland rides. *Matricaria recutita* is increasing while *Aleopecurus myosuroides* is an unwelcome recent arrival. Game crops have brought some unexpected species, such as *Chenopodium quinoa* and *Persicaria pensylvanica* which are deliberately grown for their abundant seeds.

The **ruderal habitats** at Swinton and Coldstream have modest interest. *Veronica polita* is occasional while *Buddleja davidii* and *Conyza canadensis* are but recent arrivals.

GR - NT	Ref	Site	Habitats
8040, 8041	1	Lithtillum Loch	Marsh with pond
8040	2	Lithtillum Wood	Mixed woodland on former sandy moorland
8040	3	Birgham Wood (see NT73)	Mixed woodland on former sandy moorland with fen area and pond
8042, 8043, 8142	4	Rough Haugh, Wylie Cleugh	Haughs with <i>Carex riparia</i> swamp
8147, 8246	5	Swinton House	Policies and field near
8240, 8340	6	The Hirsel	Policies with woodland and Leet Water
8240	7	Hirsel Lake	Artificial lake and woodland
8141, 8241, 8242	8	Hirsel Woods	Mixed woodland, banks of Leet Water
8242, 8342	9	Hirsel Law, crossroads near	Roadside verge and ditch, pine plantation
8245	10	Little Swinton	Pond
8347	11	Swinton	Village, ruderal habitats and fields near
8347	12	Morningbank	Pond in former oxbow of Leet Water
8440	13	Coldstream, east section	Ruderal, bank with sandstone/limestone outcrops and riverside
8540, 8541	14	Lennel and Charley's Brae	Ruderal, wooded bank and riverside
8548	15	Newton Quarry	Sandstone quarry with pool in pits (formerly disused, now reopened)
8641, 8642, 8643	16	Tweedmill	Riverside
8644, 8743, 8744	17	Milne Graden	Policies including dean by Graden Burn and riverside
8844, 8845	18	Ladykirk House, near	Riverside and sandstone cliffs, Bannock Burn, roadside
8847, 8945, 8946, 8947	19	Ladykirk, Blount Bank	Ruderal, riverside, grassy bank and wooded bank
84	20	Sundry	Arable habitats
84	21	Sundry	Sundry habitats

Index of Sites NT84 Swinton

Site Register NT84 Swinton

1. Lithtillum Loch, 8040, 8041, Habitat moderately good ♥

Marsh with pond

S	Rare or scarce species	Popul ⁿ	GR-NT	10m	Date	Rec ^{der}	Comment
	Carex vesicaria		8040		1993	MEB	
	Persicaria lapathifolia		803409		1993	MEB	
	Rumex conglomeratus		803410	42	2009	MEB	
	Rumex maritimus	Two	803409	45	2004	MEB	Not refound 2009

Selected axiophytes: *Callitriche hermaphroditica*, 802408, *Carex otrubae*, 8040, *Carex riparia*, 802409, 803409, 803410, 806410, *Salix pentandra*, 8040, 1979, *Solanum dulcamara*, 802409, 803409, *Zannichellia palustris*, 8040

Other axiophytes: Alchemilla filicaulis subsp. vestita, Alisma plantago-aquatica, Brachypodium sylvaticum, Carex disticha, Iris pseudacorus, Lychnis flos-cuculi, Veronica scutellata

Former rare or scarce species: *Baldellia ranunculoides*, 8040, 1834, R D Thomson, *Carex vesicaria*, 8040, 1897, A Anderson, *Cladium mariscus*, 8040, 1853, C Douglas, *Hippuris vulgaris*, 8040, 1831, Dr R D Thomson, *Oenanthe aquatica*, 8040, 1834, Miss E Bell, Miss A, Hunter, *Pyrola minor*, 8041, 1831, Dr R D Thomson. Lithtillum Loch, north of, *Ranunculus lingua*, 8040, 1834, Dr R D Thomson, *Rumex conglomeratus*, 8040, 1951, Mrs E K Swinton, *Stellaria palustris*, 8040, 1952, Mrs E K Swinton

2. Lithtillum Wood, 8040, Habitat fragmentary

Mixed woodland on former sandy moorland

S	Rare or scarce species	Popul ⁿ	GR-NT	10m	Date	Rec ^{der}	Comment
	Centaurium erythraea		804406		1993	MEB	
	Mentha arvensis		802407	15, 99	2009	MEB	Ride
		3 cells	803408		2009	MEB	Ride
	Potentilla x mixta	Small	804409	71	2009	MEB	Woodland ride

3. Birgham Wood (see NT73), 8040, Habitat good in part ♥♥

Mixed woodland on former sandy moorland with fen area and pond

4. Rough Haugh, Wylie Cleugh, 8042, 8043, 8142, Habitat good in part ♥♥

Haughs with Carex riparia swamp

S	Rare or scarce species	Popul ⁿ	GR-NT	10m	Date	Rec ^{der}	Comment
	Rumex conglomeratus		806441	58	2009	MEB	Side burn
	Schoenoplectus	Small	801431	12	2009	MEB	
	lacustris						
		Small	801432	74	2009	MEB	
			803423	56, 65	2009	MEB	
		3 cells	803434		2009	MEB	

Selected axiophytes: *Agrimonia eupatoria*, 803424, 805427, 805445, *Carex acuta*, 800429, *Carex otrubae*, 806422, *Carex riparia*, 8042, 8043, 806443, 811422, *Salix pentandra*, 805444, *Solanum dulcamara*, 800423, 807421

Other axiophytes: Achillea ptarmica, Alchemilla filicaulis subsp. vestita, Brachypodium sylvaticum, Briza media, Carex acutiformis, Carex disticha, Carex flacca, Dactylorhiza purpurella, Festuca pratensis, Geum rivale, Iris pseudacorus, Leontodon hispidus, Linum catharticum, Lychnis flos-cuculi, Scirpus sylvaticus

Intrusive neophytes: Allium paradoxum

Former rare or scarce species: *Hippuris vulgaris*, 8043, 1831, Rev A Baird, *Schoenoplectus lacustris*, 805435, 1985, MEB, PFB

5. Swinton House, 8147, 8246, Habitat fragmentary

Policies

S	Rare or scarce species	Popul ⁿ	GR-NT	10m	Date	Rec ^{der}	Comment
	Milium effusum	20x10m	811474	38	2009	MEB	With true woodland flora
		Large	813473		1993	MEB	

Selected axiophytes: Campanula latifolia, 820468, [Populus tremula], 811474, planted

Other axiophytes: Alchemilla filicaulis subsp. vestita, Conopodium majus, Geum rivale, Mercurialis perennis, Phyllitis scolopendrium, Ranunculus bulbosus, Sanicula europaea

Intrusive neophytes: Hyacinthoides x massartiana, Rhododendron ponticum, Symphoricarpos albus

Former rare or scarce species: *Galium mollugo*, 8147, 1950, Mrs E K Swinton, north drive, *Hypericum humifusum*, 8147, 1939, WFS, [*Plantago media*], 8147, 1956, Mrs E K Swinton, Swinton House lawn, [*Scandix pecten-veneris*], 8147, 1954, Mrs E K Swinton, Swinton House strawberry bed

6. The Hirsel, 8240, 8340, Habitat moderately good ♥

Policies with woodland and Leet Water

S	Rare or scarce species	Popul ⁿ	GR-NT	10m	Date	Rec ^{der}	Comment
	Galium mollugo	Small	828400	33	2009	MEB	
		6 cells	828406		2009	MEB	Top of ha ha
		Modest	830409		2006	MEB, PFB	
			832402	11	2009	MEB	Woodland clearing
	Montia fontana subsp. chondrosperma		828407	08	2006	MEB, PFB	Rut by drive
	[Mycelis muralis]	Large	820400	26	2009	MEB	Woodland bank, naturalised introduction
			830400	21, 56	2009	MEB	Bridge abutment
		Large	831401	34	2009	MEB	Woodland bank
*			831407	09	2009	MEB	
		Large	832402	34	2009	MEB	
*	Schoenoplectus lacustris	3x1m	829409	16	2009	MEB	
	[Viburnum opulus]		827401	70	2009	MEB	Planted

Selected axiophytes: *Carex acuta*, 8340, 1963, *Carex otrubae*, 8240, 1964, *Carex riparia*, *828409, *832407, **Primula veris*, 830409, 832407, *Saxifraga granulata*, 828406, *832405, *832407 [double-flowered introduction in part]

Other axiophytes: Alchemilla filicaulis subsp. vestita, Allium ursinum, Brachypodium sylvaticum, Bromopsis ramosa, Galium odoratum, Geum rivale, Hyacinthoides non-scripta, Iris pseudacorus, Phyllitis scolopendrium, Polystichum aculeatum, Senecio aquaticus

Intrusive neophytes: Allium paradoxum, Centranthus ruber, Doronicum pardalianches, Heracleum mantegazzianum, Hyacinthoides x massartiana, Rosa rugosa, Symphoricarpos albus

Former rare or scarce species: [*Arenaria serpyllifolia subsp. leptoclados*], 828409, 1993, MEB, on ha ha, status uncertain, *Galium mollugo*, 828406, 1993, MEB, *Hippuris vulgaris*, 8240, 1955, AGL, *Hordeum murinum*, 8240, 1956, Miss H M Brown, [*Hyoscyamus niger*], 8240, 1853, Dr G Johnston, introduction, *Lotus glaber*, 8340, 1867, Prof J H Balfour, *Rumex conglomeratus*, *832407, 1983, MEB, [*Sambucus ebulus*], 8240, 1834, Miss E Bell, Miss A Hunter, introduction

7. Hirsel Lake, 8240, Habitat good in part ♥♥

Artificial lake and woodland

S	Rare or scarce species	Popul ⁿ	GR-NT	10m	Date	Rec ^{der}	Comment
*	Carex vesicaria		823403	85	2009	MEB	
*	Epilobium roseum	Modest	822403	65	2009	MEB	Wet ground by path
*	Galium palustre subsp.		823403	94	2009	MEB	Edge of reed bed
	elongatum						
*	[Mycelis muralis]		821401	98	2009	MEB	Side of ride, naturalised introduction
*			823400	09	2009	MEB	
*	Potamogeton pusillus		8240		1997	JJD	Day et al, SNH loch survey
*	Scutellaria galericulata		826404		1997	JJD	Day et al, SNH loch survey. North
							side, east of De'il's Elbow in dense
							vegetation

Selected axiophytes: *Carex riparia*, 8240, *Knautia arvensis*, 822402, *Primula veris*, 822402, *Solanum dulcamara*, 822403, 823402, 823403, 824401, 824403, 825404, 826403, *Zannichellia palustris*, 827404. Other axiophytes: *Ajuga reptans*, *Allium ursinum*, *Anemone nemorosa*, *Brachypodium sylvaticum*, *Galium odoratum*, *Geum rivale*, *Hyacinthoides non-scripta*, *Hypericum hirsutum*, *Iris pseudacorus*, *Veronica montana*

Intrusive neophytes: Rhododendron ponticum, Rosa rugosa

Former rare or scarce species: *Oenanthe aquatica*, 8240, 1834, Miss E Bell, Miss A Hunter, [*Sison amomum*], 8240, 1853, Miss E Bell, Miss A Hunter, status uncertain

8. Hirsel Woods, 8141, 8241, 8242, Habitat good in part ♥♥

Mixed woodland, banks of Leet Water

S	Rare or scarce species	Popul ⁿ	GR-NT	10m	Date	Rec ^{der}	Comment
	[Convolvulus arvensis]		827421		1983	MEB	Introduction
	Listera ovata		828421		1985	MEB	
	Mentha arvensis	Large	825418		1993	MEB	Ride
			826421	62	2009	MEB	Edge of ditch on verge
	Potentilla x mixta	Small	823418	56	2009	MEB	Woodland ride
		Small	824418	39	2009	MEB	Woodland ride
	Pyrola minor	4x1m	823419	37	2009	MEB	Under Fagus and Betula
*	Rumex conglomeratus		821413		1993	MEB	
*	Veronica catenata		821412		1993	MEB	
*	Veronica x		826412		1993	MEB	Purple flowers
	lackschewitzii						
*	[Viburnum opulus]		826411	43	2009	MEB	Planted
*			827411	10	2006	MEB,	Planted
						PFB	
*			829410	05	2009	MEB	Planted

Selected axiophytes: *Carex otrubae*, 815413, *Carex riparia*, 810419, *826410, *Gymnocarpium dryopteris*, 824418, [*Prunus padus*], *825411, introduction, *Silene vulgaris*, 8241, *Solanum dulcamara*, *828410

Other axiophytes: Alchemilla filicaulis subsp. vestita, Brachypodium sylvaticum, Carex flacca, Festuca gigantea, Festuca pratensis, Galium odoratum, Geum rivale, Hyacinthoides non-scripta, Hypericum hirsutum, Iris pseudacorus, Ononis repens, Senecio aquaticus, Trifolium medium, Veronica montana

Intrusive neophytes: Allium paradoxum, Rhododendron ponticum, Rosa rugosa, Symphoricarpos albus

Former rare or scarce species: *Epipactis helleborine*, 8241, 1957, Miss H M Brown, *Gnaphalium sylvaticum*, 8241, 1949, WFS, [*Malva moschata*], 8241, 1956, Miss H M Brown, introduction, *Potamogeton x olivaceus*, 8141, 1831, Dr R D Thomson

9. Hirsel Law, crossroads near, 8242, 8342, Habitat fragmentary

Roadside verge and ditch, pine plantation

S	Rare or scarce species	Popul ⁿ	GR-NT	10m	Date	Rec ^{der}	Comment
	Galium boreale	Three	827421	68, 78	2009	MEB	Edge of ditch on verge
		patches					

Selected axiophytes: [*Rosa rubiginosa*], 8342, status uncertain, [*Sedum telephium*], 828421, 828422, probable neophyte

Other axiophytes: Trifolium medium

Intrusive neophytes: Hyacinthoides x massartiana

Former rare or scarce species: *Galium mollugo*, 836428, 1982, MEB, *Goodyera repens*, 834426, 1993, MEB, *Silaum silaus*, 8242, 1947, WFS

10. Little Swinton, 8245, Habitat fragmentary

Pond

S	Rare or scarce species	Popul ⁿ	GR-NT	10m	Date	Rec ^{der}	Comment
	Veronica catenata	Large	825457	40	2002	MEB	Muddy edge of pond
	Veronica x		826457		1993	MEB	
	lackschewitzii						

Selected axiophytes: Ranunculus trichophyllus, 826457

Former rare or scarce species: Potentilla anglica, 8245, 1829, Rev A Baird, Little Swinton bogs

11. Swinton, 8347, Habitat fragmentary

Village, ruderal habitats and fields near

S	Rare or scarce species	Popul ⁿ	GR-NT	10m	Date	Rec ^{der}	Comment
	[Convolvulus arvensis]		832472	25	2009	MEB	Garden weed
	[Malva moschata]		833474	84, 92	2009	MEB	Introduction
			837475	96	2009	MEB	
	[Veronica polita]	Several	838475	07, 08	2009	MEB	Weed of path edges

Other axiophytes: [Eupatorium cannabinum], casual in yard, Phyllitis scolopendrium, Ranunculus bulbosus

Intrusive neophytes: Buddleja davidii, Sedum album, Symphoricarpos albus

Former rare or scarce species: [*Chelidonium majus*], 8347, 1952, Mrs E K Swinton, introduction, *Cynoglossum officinale*, 8347, 1951, Mrs E K Swinton

12. Morningbank, 8347, Habitat fragmentary

Pond in former oxbow of Leet Water

S	Rare or scarce species	Popul ⁿ	GR-NT	10m	Date	Rec ^{der}	Comment
	Rumex conglomeratus	Three	833477	76	2009	MEB	
	Schoenoplectus tabernaemontani	15 cells	833477		2009	MEB	Filling pond

Selected axiophytes: Solanum dulcamara, 833477

Other axiophytes: Alisma plantago-aquatica, Carex disticha

Former rare or scarce species: *Hippuris vulgaris*, 833477, 1993, MEB, *Listera ovata*, 8347, 1950, Mrs E K Swinton, *Trollius europaeus*, 8347, 1829, Rev A Baird

13. Coldstream, east section, 8440, Habitat fragmentary

Ruderal, bank with sandstone/limestone outcrops and riverside

S	Rare or scarce species	Popul ⁿ	GR-NT	10m	Date	Rec ^{der}	Comment
	[Chelidonium majus]		8440		1993	MEB,	Introduction
						PFB	
	Fumaria officinalis		845400		1993	MEB,	
	subsp. wirtgenii					PFB	
	Hypericum x		846400	72	2006	MEB	
	desetangsii						
	Lactuca virosa	Large	845400	97	2003	MEB	
			846400	31	2006	MEB	Rock
	[Mycelis muralis]		844400	60	2006	MEB,	Wall, neophyte
						PFB	
			846400	31	2006	MEB	Rock
*	Potamogeton x		845400		1993	MEB	
	salicifolius						
*	Rubus caesius		846400	31	2006	MEB	Rock

Selected axiophytes: Campanula latifolia, 8440, Carduus tenuiflorus, 8440, *Elymus caninus, 848402, *Potamogeton pectinatus, 8440, *Potamogeton perfoliatus, 8440, *Ranunculus fluitans, 848401, Silene vulgaris, 8440

Other axiophytes: Alisma plantago-aquatica, Brachypodium sylvaticum, Bromopsis ramosa, Eupatorium cannabinum, Hypericum hirsutum, Iris pseudacorus, Mercurialis perennis, Origanum vulgare, Phyllitis scolopendrium, Scirpus sylvaticus, Valeriana officinalis, Veronica montana

Intrusive neophytes: Buddleja davidii, Centranthus ruber, Fallopia japonica, Heracleum mantegazzianum, Impatiens glandulifera

Former rare or scarce species: Galium boreale, 8440, 1834, Miss E Bell

14. Lennel and Charley's Brae, 8540, 8541, Habitat fragmentary

Ruderal, wooded bank and riverside

S	Rare or scarce species	Popul ⁿ	GR-NT	10m	Date	Rec ^{der}	Comment
	[Chelidonium majus]	One	852409	52	2004	MEB	Introduction
	Lactuca virosa	Three	857411	37	2004	MEB	Wall
*	Potamogeton pusillus		8540		1971	NTHH	Both banks, recent survey inadequate
*			8541		1971	NTHH	Both banks, recent survey inadequate
*	Potamogeton x		8540		1971	NTHH	Both banks, recent survey inadequate
	salicifolius						
*			8541		1971	NTHH	Both banks, recent survey inadequate
	Rubus caesius		857411	40	2006	MEB	Grassy scree
		4 cells	858411		2006	MEB	
	[Veronica polita]		852410		1993	MEB	Garden weed
		Large	857412	82	2004	MEB	Path edges

Selected axiophytes: Campanula latifolia, 859411, Elymus caninus, 859411, *Potamogeton pectinatus, 8540, 1971, 8541, 1971, *Ranunculus fluitans, 8540, 1971, 8541, 1971 Zannichellia palustris, 8540, 8541

Other axiophytes: Allium ursinum, Mercurialis perennis, Origanum vulgare

Intrusive neophytes: *Fallopia japonica, Heracleum mantegazzianum, Hyacinthoides x massartiana, Impatiens glandulifera*

Former rare or scarce species: *Astragalus glycyphyllos*, 8541, 1853, J Melrose, Tweed braes a few yards east of the churchyard, *Blysmus compressus*, 8540, 1853, T Thomson, *Lathraea squamaria*, 8540, 1969, AGL, [*Mycelis muralis*], 8540, 1966, Mrs E O Pate, neophyte

15. Newton Quarry, 8548, Habitat fragmentary

Sandstone quarry with pool in pits (formerly disused, now reopened)

Charophytes: *Chara globularis/virgata agg.*, 853485, 1982, MEB, recorded as *C. globularis*, pit in quarry, modest colony, *Chara vulgaris*, 853485, 1982, MEB, pit in quarry, modest colony

Selected axiophytes: Potamogeton pectinatus, 853485

Other axiophytes: Aira caryophyllea, Dactylorhiza purpurella, Vulpia bromoides

S	Rare or scarce species	Popul ⁿ	GR-NT	10m	Date	Rec ^{der}	Comment
	Hypericum x	Modest	868430	28	2009	MEB,	Hargreaves
	desetangsii					GH	
	[Mycelis muralis]	Small	867429	57	2009	MEB	Abutment wall, neophyte
*	Potamogeton lucens		8642		1971	NTHH	Both banks, recent survey inadequate
*	Potamogeton pusillus		8641		1971	NTHH	Both banks, recent survey inadequate
*			8642		1971	NTHH	Both banks, recent survey inadequate
*			8643		1971	NTHH	Both banks, recent survey inadequate
*	Potamogeton x		8643		1971	NTHH	Both banks, recent survey inadequate
	bottnicus						
*	Potamogeton x		8643		1971	NTHH	Both banks, recent survey inadequate
	olivaceus						
*	Potamogeton x		8641		1971	NTHH	Both banks, recent survey inadequate
	salicifolius						
*			8642		1971	NTHH	Both banks, recent survey inadequate
*			8643		1971	NTHH	Both banks, recent survey inadequate

16. Tweedmill, 8641, 8642, 8643, Habitat moderately good in part ♥ Riverside

Selected axiophytes: Agrimonia eupatoria, 865427, *Potamogeton pectinatus, 8641, 1971, 8642, 1971, 869433, *Potamogeton perfoliatus, 8641, 1971, 8643, 1971, 869433, *Ranunculus fluitans, 8641, 1971, 8642, 1971, 869433, Stellaria nemorum, 8642, 8643, Zannichellia palustris, 8642, 1971, 8643, 1971

Other axiophytes: Allium ursinum, Brachypodium sylvaticum, Bromopsis ramosa, Cardamine amara, Conopodium majus, Eupatorium cannabinum, Mercurialis perennis, Origanum vulgare, Phyllitis scolopendrium, Ranunculus bulbosus, Valeriana officinalis, Veronica montana

Intrusive neophytes: Allium paradoxum, Doronicum pardalianches, Heracleum mantegazzianum, Impatiens glandulifera

17. Milne Graden, 8644, 8743, 8744, Habitat moderately good ♥

Policies including dean by Graden Burn and riverside

S	Rare or scarce species	Popul ⁿ	GR-NT	10m	Date	Rec ^{der}	Comment
	[Ballota nigra]	One	874438	81	2007	MEB	Under wall, neophyte
	Echium vulgare	Two	874438	46	2005	MEB	Cliff top
	Hypericum x		869448	81, 92	2004	MEB	
	desetangsii						
			870448	02, 10	2004	MEB	
		One	871439	37	2004	MEB	Possible backcross with <i>H</i> .
							perforatum
	Lactuca virosa		872438	61	2007	MEB	Path
		3 cells	873437		2007	MEB	Cliff and path
		Several	874438	46, 81	2007	MEB	
	[Milium effusum]		872441	67	2009	MEB	Wood by drive, introduction
	[Mycelis muralis]		874438	81	2007	MEB	Wall, neophyte
			878443	02	2004	MEB	
*	Persicaria lapathifolia	One	877441	67	2004	MEB	
*		One	879446	41	2004	MEB	
*	Potamogeton lucens		877440	29	2004	MEB	
*		Large	877441	30	2005	MEB	
*	Potamogeton pusillus		8743		1971	NTHH	Both banks, recent survey inadequate
*	Potamogeton x		8743		1971	NTHH	Both banks, recent survey inadequate
	salicifolius						
*			877442	73	2005	MEB	
*	Rumex conglomeratus	One	877441	30	2005	MEB	

Selected axiophytes: *Campanula latifolia*, 873437, 871441, **Carex acuta*, 878444, *Chenopodium bonus-henricus*, 8744, [*Cystopteris fragilis*], 8744, presumed neophyte on wall, **Potamogeton pectinatus*, 8743, 1971, 8744, **Potamogeton perfoliatus*, 873437, 8744, 878442, **Ranunculus fluitans*, 878443, *Solanum dulcamara*, 8744, 1981, *Stellaria nemorum*, 873437, 878443, *Zannichellia palustris*, 8743, 1971, 8744, 1971

Other axiophytes: Allium ursinum, Brachypodium sylvaticum, Conopodium majus, Hyacinthoides nonscripta, Iris pseudacorus, Mercurialis perennis, Phyllitis scolopendrium, Polystichum aculeatum, Ranunculus bulbosus, Scirpus sylvaticus, Veronica montana

Intrusive neophytes: Allium paradoxum, Doronicum pardalianches, Fallopia japonica, Glyceria maxima, Heracleum mantegazzianum, Hyacinthoides x massartiana, Impatiens glandulifera, Rhododendron ponticum, Symphoricarpos albus

Former rare or scarce species: [*Carex pendula*], 8744, 1967, Mrs E O Pate, probable introduction, *Euonymus europaeus*, 8744, 1967, Mrs E O Pate, probably planted but 1838 rocky and woody banks, Dr H G C Clarke, probably native, *Galium boreale*, 8743, 1838, Dr H G C Clarke, *Lathraea squamaria*, 8744, 1969, Mrs E O Pate, *Listera ovata*, 8744, 1853, J Hardy, *Potamogeton pusillus*, 8744, 1960, Dr J G Dony, BSBI party, *Pyrola minor*, 8744, 1848, J Hardy

18. Ladykirk House, near, 8844, 8845, Habitat moderately good ♥

Riverside and sandstone cliffs, Bannock Burn, roadside

S	Rare or scarce species	Popul ⁿ	GR-NT	10m	Date	Rec ^{der}	Comment
	[Ballota nigra]	Large	888456		2007	MEB, PSL	Lusby, cliffs, neophyte
		Large	889456		2007	MEB, PSL	Lusby, wall, neophyte
	[Chelidonium majus]		8845		2000	JM, ENHS	Muscott
	Hypericum x desetangsii		8845		2000	JM, ENHS	Muscott
	[Mycelis muralis]	One	884454	37	2004	MEB	Neophyte
	Myosotis ramosissima		884454	37	2004	MEB	Poor material, identity arguable
	[Poa angustifolia]		886455		1993	MEB	River wall, possible introduction
*	Potamogeton pusillus		8844		1971	NTHH	Both banks, recent survey inadequate
*			8845		1971	NTHH	Both banks, recent survey inadequate
*	Potamogeton x bottnicus		8845		1971	NTHH	Both banks, recent survey inadequate
*	Potamogeton x salicifolius		8844		1971	NTHH	Both banks, recent survey inadequate
*			8845		1971	NTHH	Both banks, recent survey inadequate
	Rubus caesius		887455	78	2006	MEB	

Selected axiophytes: Asplenium marinum, 887454, 887456, 888455, 888456, Campanula latifolia, 8845, Carduus tenuiflorus, 8846, *Carex acuta, 880447, 887456, Carex riparia, 884455, Bannock Burn, Knautia arvensis, 885455, [Populus tremula], 8845, presumably planted, *Potamogeton pectinatus, 8844, 1971, 8845, 1971, *Potamogeton perfoliatus, 8844, 1971, 8845, 1971, *Ranunculus fluitans, 8844, 1971, 8845, 1971, [Salix pentandra], 8845, probably planted, Stellaria nemorum, 8845, 8846, Zannichellia palustris, 8845, 1971

Other axiophytes: Aira caryophyllea, Allium ursinum, Brachypodium sylvaticum, Bromopsis ramosa, Cardamine amara, Festuca gigantea, Helictotrichon pratense, Hypericum hirsutum, Ononis repens, Origanum vulgare, Phyllitis scolopendrium, Polystichum aculeatum, Ranunculus bulbosus, Scirpus sylvaticus, Stellaria holostea, Valeriana officinalis, Veronica montana

Intrusive neophytes: Allium paradoxum, Doronicum pardalianches, Fallopia japonica, Glyceria maxima, Heracleum mantegazzianum, Impatiens glandulifera, Sedum album, Symphoricarpos albus

Former rare or scarce species: Viola hirta, 8845, 1838, Dr C Stuart, rocky and woody banks

19. Ladykirk, Blount Bank, 8847, 8945, 8946, 8947, Habitat fine in part ♥♥♥

Ruderal, riverside, grassy bank and wooded bank

S	Rare or scarce species	Popul ⁿ	GR-NT	10m	Date	Rec ^{der}	Comment
	Allium vineale		889470	36	2004	MEB	Double and triple headed
	Carduus nutans	One	891476		1997	DW	Walton
	Centaurium erythraea	One	890474	30	2005	MEB	Path by field
	[Convolvulus arvensis]		888476		2004	MEB	Neophyte
*	Galium boreale	Small	891474	26	2005	MEB	Cleft of sandstone rock by river
	Lactuca virosa	One	896477	24	2005	MEB	High on bank
	Myosotis ramosissima	Small	891475		1993	MEB	
*	Persicaria lapathifolia		896460		1993	MEB	River shingle casual
*	Potamogeton lucens		891474	48	2005	MEB	
*		Large	892475	04	2005	MEB	
*			894464		1993	MEB	
*	Potamogeton pusillus		8847		1971	NTHH	Both banks, recent survey inadequate
*			8945		1971	NTHH	Both banks, recent survey inadequate
*			8946		1971	NTHH	Both banks, recent survey inadequate
*			8947		1971	NTHH	Both banks, recent survey inadequate
*	Potamogeton x		8946		1971	NTHH	Both banks, recent survey inadequate
	bottnicus						
*			899477	08	2005	MEB	In faster water than <i>P. pectinatus</i> and
							very robust
*			899477	27	2005	MEB	Lvs to 1.8 mm wide, at surface
							brownish green, stiiff, sheaths 4-5
							cm
*	Potamogeton x		8847		1971	NTHH	Both banks, recent survey inadequate
	salicifolius						
*			891474	26		MEB	
*		Large	892475	04		MEB	
*			894464			MEB	
*			8945			NTHH	Both banks, recent survey inadequate
	Rubus caesius	Large	891474	26	2005	MEB	In clefts in sandstone rock and below
		Large	891475		2009	MEB	Foot of rocks
*	Rumex conglomeratus	Three	894476	69	2005	MEB	
*			899477	58	2005	MEB	
*	Veronica catenata	One	899477	58	2005	MEB	
*	Veronica x		896460		1993	MEB	
	lackschewitzii						

Selected axiophytes: *Campanula latifolia*, 8947, **Carex acuta*, 894476, 895477, 897477, 898477, *Elymus caninus*, 8947, *Knautia arvensis*, 8947, 891474, **Potamogeton pectinatus*, 8945, 1971, 894464, 892475, 898477, 898477, 899477, **Potamogeton perfoliatus*, 8847, 1971, 8945, 1971, 8945, 1971, 894464, 892475, 899477, **Ranunculus fluitans*, 8847, 1971, 8945, 1971, 8946, 1971, 8947, *Zannichellia palustris*, 8945, 1971, 8946, 1971, 8946, 1971, 8947, 1971

Other axiophytes: Alisma plantago-aquatica, Brachypodium sylvaticum, Helictotrichon pratense, Hypericum hirsutum, Leontodon hispidus, Linum catharticum, Ononis repens, Origanum vulgare, Scirpus sylvaticus, Stellaria holostea, Valeriana officinalis, Veronica montana

Intrusive neophytes: Allium paradoxum, Glyceria maxima, Heracleum mantegazzianum, Impatiens glandulifera, Symphoricarpos albus

Former rare or scarce species: *Clinopodium vulgare*, 8947, 1853, Dr G Johnston, *Geranium pusillum*, 8847, 1960, Dr J G Dony, BSBI party, *Lactuca virosa*, 8847, 1829, Dr W Baird, Old Ladykirk, lane west of,

[Lepidium campestre], 8947, 1893, A Anderson, status unknown, Senecio erucifolius, 8947, 1893, A Anderson, near Toll House, Silaum silaus, 8847, 1856, Miss M R Dickinson

S	Rare or scarce species	Popul ⁿ	GR-NT	10m	Date	Rec ^{der}	Comment
	Aethusa cynapium	Four	842450	33	2009	MEB,	Butterlaw, in field beans
						PFB	
		20	865478	60	2005	MEB	Ramrig, near, grass round barley
	Persicaria lapathifolia		819449		2009	MEB	Ruthven Bog Wood, game strip
		Modest	838478	64	2009	MEB	Swinton, banks of Leet
		Large	849433		2005	MEB	Todhill, east of, kale and grass strip

20. Sundry arable habitats NT84, Habitat fragmentary

Selected axiophytes: *Anagallis arvensis*, 803403, Birgham Wood, 811404, Hagg Wood, near, 8342, Hirsel Law, near, 849433, Skaithmuir Toll, 849446, Simprim, dump to south of, 865478, Mountfair, road south of, *Lamium amplexicaule*, 808478, Longbank, 809487, Harcase, near, 849433, Todhill, east of, 852409, Lennel, 852410, Lennel, 8642, Tweedmill, 8744, Milne Graden, 892483, Ladykirk, near, *Lamium confertum*, 808478, Longbank, 809487, Harcase, near, 811404, Hagg Wood, near, 8145, Swintonmill, 825465, Swinton, near, 865478, Ramrig, near, *Lamium hybridum*, 802401, Birgham Wood, 811404, Hagg Wood, near, 878445, Milne Graden

Former rare or scarce species: *Aethusa cynapium*, 8447, 1939, WFS, Swinton, Coldstream Road, *Chrysanthemum segetum*, 8147, 1956, WFS, Swinton, north field, *Mentha arvensis*, 8347, 1950, Mrs E K Swinton. Trotter's field, Swinton, *Persicaria lapathifolia*, 8242, 1952, Mrs E K Swinton, Hirsel Law, near, *Ranunculus arvensis*, 8347, 1829, Dr G Johnston, Swinton, *Scandix pecten-veneris*, 8347, 1956, Miss H M Brown, Swinton, *Viola tricolor subsp. tricolor*, 8347, 1952, Mrs E K Swinton, Swinton, 808478, 1993, MEB, Longbank, 809487, 1993, MEB, Harcase, near

21. Sundry NT84, Habitat fragmentary

S	Rare or scarce species	Popul ⁿ	GR-NT	10m	Date	Rec ^{der}	Comment
	Galium mollugo	Modest	817457	01	2009	MEB	Coldstream road, south of
							Swintonmill
	Silaum silaus	Three	831449	52, 91	2009	MEB,	Butterlaw, broad roadside verge
						PFB	
		One	832449	23	2009	MEB,	Butterlaw, broad roadside verge
						PFB	

Selected axiophytes: *Agrimonia eupatoria*, 817456, Coldstream road, south of Swintonmill, 8244, Ruthven, near, 1982, 831449, Butterlaw, 832449, Butterlaw, 851434, Skaithmuir Toll, near, *Berula erecta*, 813402, Hagg Wood, 814400, Haigsfield, near, 1979, 813410, Lithtillum Burn, 1987, 893478, Ladykirk Burn, *Campanula latifolia*, 811460, Swintonmill, Leet Water, *Carex paniculata*, 813402, Hagg Wood, 1979, *Carex riparia*, 834428, Hirsel Law, near, 1982, 887479, Ladykirk Burn, *Knautia arvensis*, 813406, Cockburn Lodge, near, Milne Graden, [*Primula veris*], 8349, Laws North Plantation, introduced, [*Rosa rubiginosa*], 849433, Todhill, east of, 857456, Simprim Mains, 868469, Waterstead, west of, 869469, Waterstead, west of, 860499, Whitsomehill, north of, some or all probably introduced, *Saxifraga granulata*, 810449, Marlfield, near, 8145, Swintonmill, Leet Water

Former rare or scarce species: *Baldellia ranunculoides*, 8148, 1893, A Anderson, Harcarse Old Tile Works, bog at, *Carex vesicaria*, 823449, 1993, MEB, Ruthven, Bog Wood, *Daucus carota subsp. carota*, 8345, 1956, Miss H M Brown, Butterlaw, *Epipactis helleborine*, 8343, 1957, Miss H M Brown, Skaithmuir, *Galium boreale*, 8141, 1831, Dr R D Thomson, Hatchednize, roadside north of, 839432, 1982, MEB, Skaithmuir Fox Covert, 8644, 1848, J Hardy, Milne Graden Mains, *Galium mollugo*, 8648, 1853, Dr G Johnston, Mountfair, [*Malva moschata*], 8244, 1952, WFS, Ruthven, near, introduction, *Ophioglossum vulgatum*, 8644, 1853, J Hardy, Milne Graden Mains, wood near, *Plantago media*, 815414, 1969, G

Grahame, Charterpath Bridge, Castlelaw, *Pyrola minor*, 8446, 1848, J Hardy, Swinton Hill, wood near, *Senecio erucifolius*, 8145, 1952, Mrs E K Swinton, Swinton Mill, hedge near, 825467, 1969, G Grahame, Swinton Bridgend, *Silaum silaus*, 8140, 1956, Miss H M Brown, Haigsfield, 838431, 1993, MEB, Skaithmuir Fox Covert, 8445, 1947, Miss H M Brown, Simprim, *Veronica catenata*, 8141, 1960, Dr J G Dony, BSBI party, Hatchednize, pond at

NT85 Chirnside (Systematic sample survey 1998, further samples to 2009)

Hectad Description

Overview

All of the hectad NT85 is in Berwickshire. It lies between 20m by the Whiteadder Water below Hutton Hall and 233m at Bunkle Edge.

Over half the hectad, the southern section, lies on the Carboniferous sandstones. This includes the course of the Blackadder and Whiteadder Waters, though there are deposits of alluvium on the haughs. From Chirnside northwards the slightly higher ground marks the upper Old Red Sandstone with a small section of the lower Old Red Sandstone to the north of the Billiemire Burn.

A great deal of the hectad is productive arable land with very little botanical interest. The banks of the Blackadder and Whiteadder Waters provide the principal habitats of interest. Below Allanton, where the two rivers join, there is the start of the deep secluded valley that continues downstream to the English Border. The haugh and woodland at Edington Mill is the best example of such habitats in the hectad, but its character has been much altered of late by a housing development on the site of the old mill. Bunkle Wood was a fine woodland and wetland site until the 1940's, but little remains. Edingtonhill Moor is similarly reduced with just a fragment of birchwood at Blackburn Fox Covert.

The mansion houses, or their ruins, sit at strategic points overlooking the Blackadder and Whiteadder except for Manderston whose extensive policies are set out on more open land.

The town of Chirnside is the main settlement, with villages at Edrom, Whitsome and Allanton.

The disused railway from Duns to Reston crosses the Whiteadder Water at Chirnsidebridge and then follows the Billie Burn which marks a pre-glacial course of the Whiteadder. There is a paper mill at Chirnside Bridge where the waste tip was at one time a productive hunting ground for alien plants. At Causewaybank a sand and gravel pit was worked until recently but has now been landscaped for wildlife around a large pond.

Habitats

The **riverside** banks of the Whiteadder and Blackadder Waters have a variety of habitats. At Marden on the Whiteadder there is *Agrimonia eupatoria* and *Knautia arvensis* in the grassland. Downstream at Blanerne there is an attractive haugh with *Berula erecta* and *Stellaria nemorum* while the woodland has a little *Hyacinthoides non-scripta* as well as *Allium ursinum*. At Chirnsidebridge there is a complex of habitat fragments including wetland up the Billie Burn. *Leontodon hispidus, Ononis repens* and *Vicia sylvatica* occur on the braes with *Alisma plantago-aquatica, Carex acutiformis* and *Isolepis setacea* in the wetland. Downstream the scaurs of the Blue Braes are topped in spring with a fine show of blossom from *Prunus avium*, while at

Ninewells there is a wooded bank with *Geranium sylvaticum*, *Saxifraga granulata* and a wide variety of associates.

Further south the Blackadder below Nisbet Bridge has an interesting aquatic flora with *Berula erecta, Potamogeton x olivaceus, Ranunculus circinatus x fluitans, Schoenoplectus lacustris* and *Sparganium emersum. Ranunculus circinatus* was recorded here in 1973 but appears to have gone. Similar communities occur around Mouth Bridge and Kelloe Bridge with the addition of *Ranunculus x kelchoensis*. Both the *Ranunculus* hybrids tend to have double flowers but those of *R. x kelchoensis* are considerably the larger. From Kelloe through to Allanton the river valley deepens and there is much more woodland with such species as *Adoxa moschatellina, Cardamine amara, Campanula latifolia, Chrysosplenium alternifolium Festcua gigantea* and Veronica montana.

The two rivers join at Allanton Bridge which is another station for *Potamogeton x olivaceus* and *Ranunculus x kelchoensis.* The haugh below has a few seasonal pools and a small mire at the east end with Carex paniculata and Dactylorhiza purpurella. Steeple Heugh below Whitehall is a wooded riverside crag with a grassland and woodland flora including *Galium odoratum*, *Hypericum* hirsutum and Saxifraga granulata. There are further grassland and wetland fragments around Bluestoneford. Bite-about Wood is a scrubby side dean that has not been visited since 1984 when no separate species list was compiled. Downstream there are woodland and scaurs below Hutton Castle and above and below Edington Mill with *Hieracium* species. Below the mill is a haugh which was a rich grassland site until recently. However it is not now managed as such following a housing development at the old mill and its interest has declined. In particular Galium mollugo, which had its best Berwickshire colony here in 1984, is no longer evident. The old mill lade and pools and runs in the river associated with the cauld support an aquatic flora with *Potamogeton x* olivaceus, Ranunculus x kelchoensis, Sparganium emersum, Veronica catenata, Zanichellia palustris and the charophyte Chara globularis/virgata agg. Scirpus sylvaticus, frequent by the riversides along the Whiteadder, grows nearby. Pinguicula vulgaris has an unlikely station in a flush on the slopes. Grassland species include Agrimonia eupatoria, Hypericum hirsutum, Knautia arvensis, Ononis repens, Origanum vulgare and Trifolium medium. Woodland species include Campanula latifolia, Polysticum aculeatum and Vicia sylvatica. A long-established colony of Artemisia absinthium survives by the lane near the old mill.

The banks of the Whiteadder are much colonised by *Allium paradoxum, Doronicum pardalianches* and *Heracleum mantegazzianum*, though the latter is now controlled up to a point. *Impatiens glandulifera* is now invading also. More acceptable introductions are *Claytonia sibirica, Scrophularia umbrosa, Symphytum tuberosum* and, more locally, *Myrrhis odorata. Butomus umbellatus* has colonised by the Blackadder and by the Whiteadder below the junction of the two rivers at Allanton.

Away from the rivers there are but a **miscellany** of habitat fragments. The policies at Manderston are a possible former station for the introduced *Alchemilla tytthantha* which was found in 1959 in unnamed mansion policies near Duns. The policies only retain remnants of the former woodland and grassland flora in such species as *Ranunculus bulbosus* though the pond has a large colony of the charophyte *Chara globularis/virgata agg*. and *Veronica polita* occurs in the vegetable garden. Bunkle Wood is now just a strip of wet birchwood with *Dryopteris carthusiana* and *Potentilla palustris* hinting of its former glories. A little to the north, above Bunkle Castle, a good population of *Ophioglossum vulgatum* flourishes on an unlikely bank. Middlestots pond has *Isolepis setacea* and *Veronica scutellata*. Craigswall Wood was much visited by the Berwickshire Naturalists in the nineteenth century in search of the *Polygonatum odoratum* claimed from there but a surviving herbarium specimen from 1878 demonstrates that the plant was in fact *P. multiflorum* and is considered to have been a naturalised introduction, as in several other places in Berwickshire. The wood is now a plantation with a few wet areas. The former interest of Old Pistol Plantation is also

believed to be lost. Lazybeds Plantation, once known as Maines Wood, is a little more varied, but with no notable species. The old tarmac at Whifield Airfield has a most unexpected colony of *Echium vulgare* associated with *Galium mollugo* and *Sherardia arvensis*, but the habitat is a mere fragment. A remnant of Edingtonhill Moor at Blackburn Fox Covert has *Ceratocaphnos claviculata* and *Crepis paludosa*.

The Billie Burn flows through the long-drained former **wetland** of Billie Mire, once the haunt of bittern, though tantalising traces remain in small wet areas cut off from the burn by the disused railway where *Carex paniculata* and *C. riparia* are still found. Altogether more surprising is a small area of **base-rich grassland** in a railway cutting below Oldcastles. Here, with such modest associates as *Trisetum flavescens* and *Linum catharticum*, is a colony of the rare *Alchemilla glaucescens*. This was thought to be an introduction with railway ballast until the more extensive colony at Hilton Bay was discovered, where it grows in a very species-rich calcareous grassland community.

Nearby at Causewaybank an exhausted gravel pit has now been converted to wildlife habitats with a fair degree of success. *Littorella uniflora* has colonised the pond but it remains to be seen how long the grassland introductions survive. These include *Centaurea scabiosa, Echium vulgare, Malva moschata, M. neglecta, Plantago media,* a cultivar of *Primula veris* and *Scabiosa columbaria. Listera ovata* has colonised naturally.

The hectad is rich in **arable weeds**, though populations are mostly small and highly localised. *Centaurea cyanus* has been recorded repeatedly over two centuries but its reappearance in 1998, seemingly from the seed bank, at Edrom Mains was a surprise. Amazingly Luke Gaskell and I each discovered the small colony quite independently. Another field between Edrom and Todheugh is even more remarkable. Here Aethusa cynapium was seen in quantity in both 1986 and 2004. In 2004 it was accompanied by Anagallis arvensis, Fumaria muralis subsp. wirtgenii, Lamium ampexicaule, L. hybridum, Ranunculus sardous and Viola tricolor. Persicaria lapathifolia occurs rarely in damp field corners but is also found as a riverside plant. A large population of Mentha arvensis was seen in turnips near Blackadder Mount in 1986, the only relatively recent record for this species in Berwickshire in an arable habitat. Papaver dubium subsp. lecoqii was noted in the vegetable garden of what was then the Chirnside House Hotel in 1986 and much more recently at Edington Castle. There have been several other records of the rapidly-declining Anagallis arvensis, but a fresh survey is needed to see where the species is still to be found. At Oldcastles, arable weeds have recently been sown in quantity in conservation strips. Centaurea cyanus and Chrysanthemum segetum have been accompanied by grassland species such as Daucus carota and Malva moschata while the presence of Sherardia arvensis may relate to an accidental introduction or to a surviving seed bank. *Melilotus* species have been sown in game crops.

GR - NT	Ref	Site	Habitats			
8050, 8051, 8151,	1	Kimmerghame	Policies, riversides			
8152						
8054, 8055, 8154,	2	Manderston	Policies, pond			
8155						
8056, 8156	3	Marden	Riversides			
8058, 8158	4	Bunkle Wood	Birchwood			
8251	5	Middlestots Pond	Pond			
8252, 8253, 8352,	6	Mouth Bridge, Kelloe Bridge	Riversides			
8353						
8255, 8256, 8356	7	Edrom, Blanerne	Riversides, wetland, grassland,			
			ruderal			
8453, 8553, 8554,	8	Kelloe, Blackadder Mount,	Riversides, woodland			
8654		Allanbank				
8455		Craigswalls Wood	Plantation, former wetland			
8456, 8556		Chirnsidebridge	Riversides, ruderal			
8555, 8655		Ninewells	Riversides, woodland			
8557, 8558		Billie Burn	Disused railway, former wetland			
8650		Whitsome	Ruderal			
8652	14	Old Pistol Plantation	Plantation			
8654		Allanton	Ruderal			
8654, 8754, 8755,	16	Allanton Bridge, Whitehall,	Riversides, woodland			
8855		Bluestoneford				
8656, 8756	17	Chirnside	Ruderal			
8855	18	Bite-about Wood	Dean woodland			
8759, 8859	19	Causewaybank Sandpit	Pond, grassland			
8857, 8956, 8957	20	Lazybeds Plantation	Plantation			
8950		Whinfield Airfield, west section	Grassland			
8954, 8955		Edington Mill	Ruderal, riversides			
8957, 8958	23	Blackburn Fox Covert	Birchwood			
85		Sundry	Arable habitats			
85	25	Sundry	Sundry habitats			

Index of Sites NT85 Chirnside

Site Register NT85 Chirnside

1. Kimmerghame, 8050, 8051, 8151, 8152, Habitat fragmentary

Policies, riversides

S	Rare or scarce species	Popul ⁿ	GR-NT	10m	Date	Rec ^{der}	Comment
*	I biumbgeton x		803508		1998	LWG	
	olivaceus						
*	Ranunculus circinatus x		800501	15	2005	MEB	Petals 5 or 7, 7 - 8 mm
	fluitans						
*	Schoenoplectus		8051		1995	RL	Lumb
	lacustris						
*	Sparganium emersum		8051		1995	RL	Lumb

Selected axiophytes: *Berula erecta*, 8151, 800505, *Chrysosplenium alternifolium*, 8151, [*Populus tremula*], 8151, *Potamogeton perfoliatus*, 800505

Other axiophytes: Anemone nemorosa, Brachypodium sylvaticum, Isolepis setacea, Leontodon hispidus, Mercurialis perennis, Rhinanthus minor, Sanicula europaea

Intrusive neophytes: Rhododendron ponticum

Former rare or scarce species: *Potamogeton pusillus*, 8152, 1973, NTHH, *Potamogeton x olivaceus*, 8152, 1973, NTHH, *Ranunculus circinatus*, 8050, 1973, NTHH, *Schoenoplectus lacustris*, 8050, 1960, AGL, DGL, Blackadder below Nisbet Bridge

2. Manderston, 8054, 8055, 8154, 8155, Habitat fragmentary

Policies, pond

S	Rare or scarce species	Popul ⁿ	GR-NT	10m	Date	Rec ^{der}	Comment
	[Convolvulus arvensis]		816542		1998	LWG	
	Polystichum setiferum		810547		1979	AW	Willmot, wall in garden
	Veronica polita	Small	809556		2005	MEB,	In bed in front of greenhouses
						BNC	

Charophytes: Chara globularis/virgata agg., 808550, 1997, J J Day, recorded as C. globularis, pond north of house

Selected axiophytes: Geranium sylvaticum, 8154, [Salix pentandra], 808555

Other axiophytes: Ajuga reptans, Allium ursinum, Anemone nemorosa, Carex flacca, Conopodium majus, Helictotrichon pubescens, Hyacinthoides non-scripta, Leontodon hispidus, Phyllitis scolopendrium, Ranunculus bulbosus

Intrusive neophytes: Hyacinthoides x massartiana, Rhododendron ponticum

Former rare or scarce species: [*Euonymus europaeus*], 8154, 1962, DGL, *Potamogeton pusillus*, 808551, 1956, G Grahame, *Pyrola minor*, 8154, 1853, Dr G Johnston, woods at Manderston

3. Marden, 8056, 8156, Habitat fragmentary

Riversides

Selected axiophytes: Agrimonia eupatoria, 8056, Campanula latifolia, 8056, Elymus caninus, 8056, 813568, Knautia arvensis, 8056, [Salix pentandra], 8056

Other axiophytes: Alisma plantago-aquatica, Festuca gigantea, Ononis repens, Vulpia bromoides

Intrusive neophytes: Impatiens glandulifera

Former rare or scarce species: *Clinopodium vulgare*, 8056, 1931, A A Falconer, *Filago minima*, 8056, 1893, A Anderson, Broomhouse, old barricades, *Filipendula vulgaris*, 8056, 1893, A Anderson, riverside above the ford, [*Malva moschata*], 8056, 1893, A Anderson, in a park, *Veronica catenata*, 8156, 1967, DGL

4. Bunkle Wood, 8058, 8158, Habitat moderately good in part ♥

Birchwood

Other axiophytes: Aira caryophyllea, Ajuga reptans, Carex disticha, Conopodium majus, Crepis paludosa, Dactylorhiza fuchsii, Dryopteris carthusiana, Galium uliginosum, Potentilla palustris, Quercus petraea, Veronica montana

Former rare or scarce species: *Eleocharis multicaulis*, 8158, 1853, R Dunlop, *Goodyera repens*, 8059, 1865, J Hardy, near east end, originally found to the west on hummocky ground under pines, *Linnaea borealis*, 8158, 1945, Miss H M Brown, *Listera cordata*, 8158, 1893, A Anderson, *Lythrum portula*, 8158, 1893, A Anderson, ditch, *Phegopteris connectilis*, 8158, 1865, J Hardy, *Pyrola minor*, 8158, 1893, A Anderson, *Silaum silaus*, 8059, 1893, J Anderson, *Trollius europaeus*, 8158, 1829, Rev A Baird

5. Middlestots Pond, 8251, Habitat fragmentary Pond

Other axiophytes: Isolepis setacea, Veronica scutellata

6. Mouth Bridge, Kelloe Bridge, 8252, 8253, 8352, 8353, Habitat fragmentary Riversides

S	Rare or scarce species	Popul ⁿ	GR-NT	10m	Date	Rec ^{der}	Comment
*	Ranunculus circinatus x		835533	63	2005	MEB	Petals 5 or 7, 7 - 8 mm
	fluitans						
*			836533	02	2005	MEB	
*	Ranunculus x		824529	95	2004	MEB	
	kelchoensis						
*			825525	67	2004	MEB	
*			826525	08	2004	MEB	
*			835533	63	2005	MEB	Double-flowered, petals 11 mm
*			836533	02	2005	MEB	Some plants with intermediate
							leaves, fruits falling without filling
*	Schoenoplectus		8253		1998	LWG	
	lacustris						
*	Sparganium emersum		8353		2007	MEB,	
						BSBI	
*			825529		1998	LWG	

Selected axiophytes: Anthyllis vulneraria, 8253, Berula erecta, 826525, Knautia arvensis, 824528, Saxifraga granulata, 8253

Other axiophytes: Allium ursinum, Brachypodium sylvaticum, Cardamine amara, Carex flacca, Geum rivale, Hypericum hirsutum, Iris pseudacorus, Mercurialis perennis, Ranunculus bulbosus, Scirpus sylvaticus, Veronica montana

Intrusive neophytes: Crocosmia x crocosmiiflora

Former rare or scarce species: *Potamogeton pusillus*, 8252, 1973, NTHH, 8352, 1973, NTHH, 8353, 1973, NTHH, Whitelaw, *Potamogeton x cooperi*, 825529, 1973, NTHH, mouth of Langton Burn, *Potamogeton x olivaceus*, 8252, 1973, NTHH, mouth of Langton Burn, 8253, 1973, NTHH, 8352, 1973, NTHH, 8353, 1973, NTHH, *Schoenoplectus lacustris*, 8353, 1973, NTHH

7. Edrom, Blanerne, 8255, 8256, 8356, Habitat moderately good ♥

Riversides, wetland, grassland, ruderal

S	Rare or scarce species	Popul ⁿ	GR-NT	10m	Date	Rec ^{der}	Comment
*	Potamogeton pusillus		8356		1979	RCLH	Howitt

Selected axiophytes: Berula erecta, 8356, Elymus caninus, 8356, [Populus tremula], 826559, Stellaria nemorum, 8356

Other axiophytes: Allium ursinum, Anemone nemorosa, Brachypodium sylvaticum, Callitriche hamulata, Cardamine amara, Carex acutiformis, Festuca gigantea, Geum rivale, Hyacinthoides non-scripta, Mercurialis perennis, Stellaria holostea

Intrusive neophytes: Doronicum pardalianches, Heracleum mantegazzianum

Former rare or scarce species: *Astragalus glycyphyllos*, 8356, 1861, G Henderson, north bank a little to the west of the old tower, *Blysmus compressus*, 8356, 1834, R Dunlop, bog west of Blanerne House, *Carduus nutans*, 8255, 1834, R Dunlop, fields, [*Chelidonium majus*], 8255, 1902, A Kelly, W Shaw, on rubbish, *Galium boreale*, 8255, 1852, Dr G Johnston, ditch near Edrom, *Galium mollugo*, 8356, 1962, AGL, left bank south of Blanerne House, 8356, 1965, AGL, right bank below Blanerne Bridge, [*Malva moschata*], 8356, 1834, R Dunlop

8. Kelloe, Blackadder Mount, Allanbank, 8453, 8553, 8554, 8654, Habitat moderately good ♥

Riversides, woodland

Selected axiophytes: Campanula latifolia, 8554, Chrysosplenium alternifolium, 8554

Other axiophytes: Adoxa moschatellina, Allium ursinum, Brachypodium sylvaticum, Cardamine amara, Festuca gigantea, Geum rivale, Hypericum hirsutum, Iris pseudacorus, Mercurialis perennis, Phyllitis scolopendrium, Scirpus sylvaticus, Veronica montana

Intrusive neophytes: Allium paradoxum, Doronicum pardalianches

Former rare or scarce species: [*Geranium lucidum*], 8554, 1873, A Kelly, Blackadder woods, [*Hyoscyamus niger*], 8554, 1853, G Henderson, introduction, *Listera ovata*, 8554, 1853, Dr G Johnston, Blackadder plantations, [*Milium effusum*], 8554, 1874, A Kelly, possible introduction, Blackadder woods, *Pyrola minor*, 8554, 1831, Rev T Brown, Blackadder plantations

9. Craigswalls Wood, 8455, Habitat fragmentary

Plantation, former wetland

Former rare or scarce species: Ranunculus lingua, 8455, 1834, G Henderson

10. Chirnsidebridge, 8456, 8556, Habitat fragmentary

Riversides, ruderal

Selected axiophytes: *Chenopodium bonus-henricus*, 856562, *Knautia arvensis*, 841563, [*Prunus padus*], 8456, [*Rosa rubiginosa*], 8556, possibly introduced, *Stellaria nemorum*, 8456, *Vicia sylvatica*, 852565

Other axiophytes:, Alisma plantago-aquatica, Carex acutiformis, Carex flacca, Dactylorhiza purpurella, Festuca pratensis, Hypericum hirsutum, Iris pseudacorus, Isolepis setacea, Leontodon hispidus, Mercurialis perennis, Ononis repens, Phyllitis scolopendrium, Rhinanthus minor, Stellaria holostea, Trifolium medium, Veronica montana

Intrusive neophytes: Allium paradoxum, Impatiens glandulifera

Former rare or scarce species: *Coronopus squamatus*, 8556, 1871, J Anderson, *Daucus carota subsp. carota*, 8556, 1968, Mrs E O Pate, *Echium vulgare*, 8556, 1893, A Anderson, Paper Mill, *Hypericum humifusum*, 8556, 1968, Mrs C I Robson

11. Ninewells, 8555, 8655, Habitat moderately good ♥

Riversides, woodland

Selected axiophytes: Chrysosplenium alternifolium, 856556, Geranium sylvaticum, 855556, Saxifraga granulata, 855556, Stellaria nemorum, 8555

Other axiophytes: Adoxa moschatellina, Allium ursinum, Anemone nemorosa, Brachypodium sylvaticum, Cardamine amara, Conopodium majus, Festuca gigantea, Geum rivale, Hypericum hirsutum, Leontodon hispidus, Mercurialis perennis, Ononis repens, Polystichum aculeatum, Scirpus sylvaticus, Stellaria holostea, Veronica montana

Intrusive neophytes: Allium paradoxum, Heracleum mantegazzianum

Former rare or scarce species: *Cirsium heterophyllum*, 8655, 1873, A Kelly, high banks opposite Ninewells, *Echium vulgare*, 8655, 1834, G Henderson, Ninewells to Hutton Hall Mill

12. Billie Burn, 8557, 8558, Habitat fragmentary

Disused railway, former wetland

S	Rare or scarce species	Popul ⁿ	GR-NT	10m	Date	Rec ^{der}	Comment
	Alchemilla glaucescens		854585		1999	MEB	
			856586		1998	MEB,	
						LWG	
		Large	857587		1982	MEB	Disused railway cutting, one
							substantial colony and some smaller
							ones, with Trisetum flavescens and
							Linum catharticum

Selected axiophytes: Carex paniculata, 856578, Carex riparia, 856578, Knautia arvensis, 8558, Silene vulgaris, 8558

Other axiophytes: Aira caryophyllea, Ajuga reptans, Alchemilla filicaulis subsp. vestita, Geum rivale, Iris pseudacorus, Isolepis setacea, Linum catharticum, Rhinanthus minor, Stellaria holostea, Trifolium medium, Valeriana officinalis

Former rare or scarce species: Cerastium arvense, 8558, 1893, W Shaw

13. Whitsome, 8650, Habitat fragmentary

Ruderal

Selected axiophytes: [Rosa rubiginosa], 860500, possibly introduced

Intrusive neophytes: Rosa rugosa

14. Old Pistol Plantation, 8652, Habitat fragmentary

Plantation

Former rare or scarce species: *Carex remota*, 8652, 1873, A Kelly, *Epipactis helleborine*, 8652, 1866, A Falconer, *Ophioglossum vulgatum*, 8652, 1873, D Ferguson, near Broomdykes tile works

15. Allanton, 8654, Habitat fragmentary

Ruderal

[No relevant data held]

16. Allanton Bridge, Whitehall, Bluestoneford, 8654, 8754, 8755, 8855, Habitat moderately good ♥

Riversides, woodland

S	Rare or scarce species	Popul ⁿ	GR-NT	10m	Date	Rec ^{der}	Comment
*	Epilobium roseum		863545	92	2005	MEB	One at edge of ditch
*	Persicaria lapathifolia		864545	89	2001	MEB	
*	Potamogeton x olivaceus		8654		1979	RCLH	Howitt
*	Ranunculus x kelchoensis		862547		1991	CDP, JMC	Preston, Croft
*			863545	92	2005	MEB	One plant with some +/- laminar leaves, others with normal leaves only
*			864545		1991	CDP, JMC	Preston, Croft, near confluence with Whiteadder Water
*			864546		1991	CDP, JMC	Preston, Croft
*	Rorippa nasturtium- aquaticum		864545		1991	CDP, JMC	Preston, Croft, near confluence with Whiteadder Water
*	Sparganium emersum		8654		1998	LWG, KAV	Velander

Selected axiophytes: Agrimonia eupatoria, 8755, Campanula latifolia, 862543, Carex paniculata, 8754, Chrysosplenium alternifolium, 862543, 878550, [Populus tremula], 862543, Saxifraga granulata, 8654, 8754, Solanum dulcamara, 875554, Stellaria nemorum, 8755

Other axiophytes: Ajuga reptans, Alchemilla filicaulis subsp. vestita, Alisma plantago-aquatica, Brachypodium sylvaticum, Briza media, Bromopsis ramosa, Cardamine amara, Carex acutiformis, Carex disticha, Carex flacca, Conopodium majus, Crepis paludosa, Dactylorhiza fuchsii, Dactylorhiza purpurella, Festuca gigantea, Galium odoratum, Geum rivale, Helictotrichon pratense, Helictotrichon pubescens, Hypericum hirsutum, Iris pseudacorus, Linum catharticum, Lychnis flos-cuculi, Mercurialis perennis, Ononis repens, Phyllitis scolopendrium, Ranunculus bulbosus, Rhinanthus minor, Scirpus sylvaticus, Stellaria holostea, Trifolium medium, Valeriana officinalis

Intrusive neophytes: Allium paradoxum, Doronicum pardalianches

Former rare or scarce species: *Anacamptis pyramidalis*, 8755, 1886, Dr C Stuart, *Astragalus glycyphyllos*, 8754, 1886, Dr C Stuart, *Centaurium erythraea*, 8855, 1836, G Henderson, banks of Bite-about Burn, [*Chelidonium majus*], 8755, 1886, Dr C Stuart, *Echium vulgare*, 8654, 1873, Dr C Stuart, Whiteadder below Allanton, 8754, 1853, Dr G Johnston, *Epipactis helleborine*, 8654, 1893, A A Falconer, [*Malva moschata*], 8755, 1963, DGL, *Plantago media*, 8755, 1873, Dr C Stuart, *Potamogeton pusillus*, 8754, 1973, NTHH, *Potamogeton x cooperi*, 8654, 1946, Sir George Taylor, *Potamogeton x olivaceus*, 8754, 1973, NTHH, 8855, 1973, NTHH, *Ranunculus auricomus*, 8754, 1853, G Henderson, *Ranunculus x kelchoensis*, 8654, 1841, J T

I Boswell Syme, *Schoenoplectus lacustris*, 8754, 1973, NTHH, *Sium latifolium*, 8754, 1873, A Kelly, ditch opposite Whitehall, right hand side going down, on the haugh [plausible, but could be error for *Berula*, MEB], *Stachys officinalis*, 8755, 1834, G Henderson, *Trifolium fragiferum*, 8855, 1834, Dr G Johnston, north side of Whiteadder from here to near Edington Mill, *Utricularia vulgaris sens. lat.*, 8654, 1902, A Kelly, W Shaw, Blackadder on left side under Allanton Bridge, *Viola hirta*, 8754, 1886, Dr C Stuart, on a wooded eminence 100ft high called Steepleheugh, 8755, 1838, Rev T Knight

17. Chirnside, 8656, 8756, Habitat fragmentary

Ruderal

Intrusive neophytes: Centranthus ruber

Former rare or scarce species: [Hyoscyamus niger], 8656, 1951, D Macfarlane, introduction

18. Bite-about Wood, 8855, Habitat moderately good ♥

Dean woodland

19. Causewaybank Sandpit, 8759, 8859, Habitat moderately good ♥

Pond, grassland

S	Rare or scarce species	Popul ⁿ	GR-NT	10m	Date	Rec ^{der}	Comment
	[Echium vulgare]		880592		1990	MEB	Sown
	Listera ovata	One	880592	82	2009	DGL	
	Littorella uniflora	Large	880592	84	2009	DGL	
	[Malva moschata]		880592		1998	MEB	Sown
	[Malva neglecta]		8759		1998	MEB	Sown
	[Plantago media]		880592		1998	MEB	Sown
		One	880593	42	2009	DGL	Sown
	Rorippa nasturtium- aquaticum		8859		1998	LWG	
	[Scabiosa columbaria]		880592		1998	MEB	Sown
	[Vicia sativa subsp. segetalis]		880592		1990	MEB, PFB	Possibly sown, atypical

Selected axiophytes: [Anthyllis vulneraria], 880592, Berula erecta, 8859, Callitriche hermaphroditica, 8859, Carduus tenuiflorus, 880592, 885592, Lamium amplexicaule, 880592, [Primula veris], 880593, Zannichellia palustris, 880592, 881593

Other axiophytes: Aira caryophyllea, Dactylorhiza purpurella, Iris pseudacorus, [Origanum vulgare], Ranunculus aquatilis

Intrusive neophytes: Hippophae rhamnoides, Rosa rugosa

20. Lazybeds Plantation, 8857, 8956, 8957, Habitat moderately good in part ♥ Plantation

Former rare or scarce species: *Epipactis helleborine*, 8956, 1873, Dr C Stuart, *Pyrola minor*, 8956, 1872, Dr C Stuart

21. Whinfield Airfield, west section, 8950, Habitat fragmentary

Grassland

S	Rare or scarce species	Popul ⁿ	GR-NT	10m	Date	Rec ^{der}	Comment
	Echium vulgare	Large	899507		1999	MEB	On runway
	Galium mollugo		8950		1998	LWG	

Sherardia arvensis	Large	892508	1998	LWG	

Other axiophytes: Vulpia bromoides

22. Edington Mill, 8954, 8955, Habitat moderately good in part ♥ Ruderal, riversides

S	Rare or scarce species	Popul ⁿ	GR-NT	10m	Date	Rec ^{der}	Comment
	[Artemisia absinthium]	Small	894549		1999	MEB	Laneside
	Centaurea cyanus		896551		1998	LWG	Oat husk debris
	Epilobium roseum		896548		1998	LWG	
	Galium mollugo		892548		1984	MEB	
*	Persicaria lapathifolia		896551		1998	LWG	
*	Potamogeton x		894548		1999	MEB	Mill lade
	olivaceus						
*	Ranunculus x		8954		1998	LWG	
	kelchoensis						
*			890549	70	2006	MEB	In mill stream, not in flower but with
							intermediate leaves
*			890549	46	2006	MEB	Intermediate leaves and others with
							very flattened segments, flowers very
							double c 15 petals, petals 1.0 cm, no
							fruits set
*	Sparganium emersum		8954		1998	LWG	
*	Veronica catenata		893547		1984	MEB	Riverside rocks.

Charophytes: *Chara globularis/virgata agg.*, 894548, 1998, LWG, recorded as *C. globularis*, mill lade, det. MEB

Selected axiophytes: Agrimonia eupatoria, 8954, Callitriche hermaphroditica, 894548, Campanula latifolia, 8954, Chrysosplenium alternifolium, 899544, Knautia arvensis, 8954, Pinguicula vulgaris, 894546, Stellaria nemorum, 8954, Vicia sylvatica, 8954, Zannichellia palustris, 894548

Other axiophytes: Adoxa moschatellina, Ajuga reptans, Allium ursinum, Brachypodium sylvaticum, Bromopsis ramosa, Cardamine amara, Carex flacca, Conopodium majus, Festuca gigantea, Galium odoratum, Geum rivale, Hyacinthoides non-scripta, Hypericum hirsutum, Iris pseudacorus, Leontodon hispidus, Linum catharticum, Lychnis flos-cuculi, Mercurialis perennis, Ononis repens, Origanum vulgare, Phyllitis scolopendrium, Polystichum aculeatum, Quercus petraea, Ranunculus aquatilis, Rhinanthus minor, Scirpus sylvaticus, Stellaria holostea, Thymus polytrichus, Trifolium medium, Valeriana officinalis

Intrusive neophytes: Allium paradoxum, Centranthus ruber

Former rare or scarce species: *Echium vulgare*, 8954, 1853, Dr G Johnston, *Trifolium fragiferum*, 8954, 1836, A A Carr

23. Blackburn Fox Covert, 8957, 8958, Habitat fragmentary

Birchwood

S	Rare or scarce species	Popul ⁿ	GR-NT	10m	Date	Rec ^{der}	Comment
	Carex muricata subsp.	Small	896578		1998	MEB	
	lamprocarpa						

Selected axiophytes: Ceratocapnos claviculata, 896578

Other axiophytes: Ajuga reptans, Crepis paludosa

S	Rare or scarce species	Popul ⁿ	GR-NT	10m	Date	Rec ^{der}	Comment
	Aethusa cynapium	Large	834558		1986	MEB	Edrom, turnips near
		Large	834559		2004	MEB	Edrom, turnips near
	Centaurea cyanus	Large	8659		2004	JTM	Mercer, Oldcastles
			816556		1998	LWG	Edrom Mains, set-aside
			817556		1998	MEB	Edrom Mains, set-aside
	Chrysanthemum segetum	Large	8659		2004	JTM	Mercer, Oldcastles
	Fumaria bastardii	Four	887539	18	2001	MEB	Broomdykes, set-aside near
	Fumaria densiflora	Large	885545		1983	MEB	Hutton Castle roadend, potatoes
		Small	887540	21	2006	MEB	Broomdykes, game strip near
	Fumaria officinalis subsp. wirtgenii		834558		1986	MEB	Edrom, turnips near
		Small	834559		2004	MEB	Edrom, turnips near
			866531		1986	MEB	Blackadder Mount, turnips
		Small	887540	10	2006	MEB	Broomdykes, game strip near
	Mentha arvensis	Large	866531		1986	MEB	Blackadder Mount, turnips
	Papaver dubium subsp. lecoqii		884567		1986	MEB	Chirnside House Hotel, vegetable garden
			897562		1999	MEB	Edington Castle
	Persicaria lapathifolia		867526		1998	LWG	Blackadder Bank
			897578		1998	MEB	Edingtonhill
	Ranunculus sardous	Modest	834559		2004	MEB	Edrom, turnips near
	Sherardia arvensis	Modest	861598		2005	MM	Magee, Oldcastles, wild bird cover
	Veronica polita		884567		1986	MEB	Chirnside House Hotel
	Viola tricolor subsp. tricolor	Modest	834559		2004	MEB	Edrom, turnips near

24. Sundry arable habitats NT85, Habitat fragmentary

Selected axiophytes: *Anagallis arvensis*, 8056, Broomhouse, 834558, Edrom, 866531, Blackadder Mount, 886528, Crossrig, near, 887538, Broomdykes, near, 887539, Broomdykes, near, *Lamium amplexicaule*, 8557, Chirnsidebridge, along railway north of, 8654, Allanton, 816556, Edrom Mains, 817556, Edrom Mains, 834558, Edrom, 884567, Chirnside House Hotel, 885545, Hutton Castle road end, *Lamium confertum*, 866531, Blackadder Mount, 885545, Hutton Castle road end, *Lamium*, 834558, Edrom, 866531, Blackadder Mount, 884567, Chirnside House Hotel

Former rare or scarce species: *Centaurea cyanus*, 8056, 1931, A A Falconer, Broomhouse Mains, 8255, 1956, WFS Berwickshire County Botanical Record, Edrom, 8256, 1971, AGL, West Blanerne farmyard, 8258, 1893, A Anderson, Lintlaw, cornfield near, *Chrysanthemum segetum*, 8455, 1853, G Henderson, Craigswalls, *Geranium pusillum*, 825528, 1949, G Grahame, Mouth Bridge, *Mentha arvensis*, 8255, 1963, DGL, Edrom, 8653, 1873, Dr C Stuart, Bluestoneford, a common weed in arable land about here, 8755, 1949, WFS Berwickshire County Botanical Record, Chirnside, *Sherardia arvensis*, 8155, 1967, DGL, Edrom Mains, *Silene noctiflora*, 8155, 1971, AGL, Edrom Mains, stubble, 8256, 1971, AGL, West Blanerne, one plant in farmyard, *Stachys arvensis*, 8656, 1936, J Brown, Chirnside

S	Rare or scarce species	Popul ⁿ	GR-NT	10m	Date	Rec ^{der}	Comment
	[Atriplex littoralis]		896562		1999	MEB	A6105, Edington Castle
			897562		1999	MEB	A6105, Edington Castle
			898563		1999	LWG	A6105, Edington
	Carex vesicaria		873554		1999	MEB	Whitehall, west pond
			875554		1984	MEB	Whitehall, east pond
	[Daucus carota subsp. carota]	Modest	8659		2004	JTM	Mercer, Oldcastles, sown, grassland strip
	[Malva moschata]		8659		2004	JTM	Mercer, Oldcastles
	Ophioglossum vulgatum	Large	801593		1998	LWG	Bunkle Castle, several good patches on raised area within field

25. Sundry NT85, Habitat fragmentary

Selected axiophytes: [Rosa rubiginosa], 857591, Billie Mains, possibly introduced

Former rare or scarce species: *Baldellia ranunculoides*, 8258, 1834, R Dunlop, Lintlaw, bog below, *Carex diandra*, 8555, 1873, A Kelly, Cane Pond Stuartslaw, plentiful, *Carex muricata subsp. lamprocarpa*, 8653, 1956, Miss H M Brown, Allanton, The Avenue, [*Chelidonium majus*], 8155, 1963, DGL, Manderston Mains, *Daucus carota subsp. carota*, 8355, 1956, Miss H M Brown, Edrom, railway at, *Galium boreale*, 8357, 1893, A Anderson, lane between Eastside and Hammerhall, 8458, 1853, G Henderson, Jock's-hole, Loaning between Lintlaw and Billymains, 8653, 1853, G Henderson, roadside near Loanhead to the west of Allanbank, 8854, 1853, G Henderson, plantation by the roadside between Hutton Castle and Broomdykes, 8854, 1869, Dr C Stuart, Broomdykes, *Galium mollugo*, 8155, 1967, DGL, Edrom Mains, *Goodyera repens*, 8258, 1865, J Hardy, Lintlaw Burn, behind the cottage, *Lythrum portula*, 8759, 1853, Dr R Hood, ditch between Muirmonting and Stoneshiel, [*Mentha pulegium*], 8659, 1853, G Henderson, at the foot of the hedge bank after passing Billie Mire on the way to Auchencrow, *Symphytum officinale subsp. officinale*, 8453, 1831, Rev T Brown, Kelloe, banks of Blackadder sparingly [accepted hesitantly, MEB], *Trollius europaeus*, 8459, 1836, A A Carr, Billiemains, plantation above, 8854, 1869, Dr C Stuart, Hutton Castle to Broomdykes, only two specimens left

NT86 Grantshouse (Systematic sample survey 1996, further samples to 2010)

Hectad Description

Overview

99% of the hectad NT86 is land, all of which falls in Berwickshire. It lies between sea level and 268m at Drakemire Strips on the slopes of Bunkle Edge.

Most of the hectad lies on Silurian rocks but a tongue of Lower Old Red Sandstone underlies the villages of Auchencrow, Reston and Coldingham. The Silurian is not all acid rock: there are streaks of calcareous sandstone and some small intrusive features.

This is one of the most species-rich hectads in Berwickshire with a short stretch of coast, woodland, grassland, arable, wetland and moorland. While much of the natural habitat has become fragmented, there is a fine section of grassland, wetland and moorland at Coldingham Common, Dowlaw Moss and Lumsdaine Dean which is distinct from comparable habitats further inland in Berwickshire on account of the oceanic influence. Coldingham Loch is the only natural loch of any size in the county.

There is now conifer forestry at Penmanshiel Moor and Lumsdaine Moor with some smaller blocks elsewhere. A wind farm is being erected at Moor House.

There are villages at Auchencrow, Grantshouse, Reston and Coldingham. The A1 trunk road and the railway pass through the hectad following the Eye Water upstream to the low ridge at 118m near Grantshouse which separates its watershed from that of the Pease Burn.

Habitats

The low altitude **moorland** on the Silurian is in many ways the key feature of the hectad. There was formerly moorland along the ridge known as Bunkle Edge, but this has been lost together with a wetland complex at Drakemire, leaving just a few moorland species in the shelter belts. Penmanshiel Moor with its bogs has gone too, as has part of the moorland and moorland-edge at Lumsdaine. *Lycopodium clavatum* has colonised by the new forestry tracks at Penmanshiel Moor and a range of moorland species still find a restricted home there. The convoluted ownership history of Coldingham Common has contributed to its survival. The main block of heather is now ungrazed under a SNH management agreement and the lack of grazing is allowing coarse grasses to invade the rich flush system. The adjacent land at Dowlaw Moss and Lumsdaine Dean is grazed by sheep and cattle and, despite changes over the years, some fine habitats prosper with an acid fen, base-rich flushes, rocky knowes and an area of species-rich wet meadow, the last the only surviving example of its kind in Berwickshire that is relatively undamaged.

Dowlaw Moss has been partly drained in the past and there is no longer any permanent open water, but Carex curta, Drosera rotundifolia and Potentilla palustris flourish with much Hydrocotyle vulgaris at the margins. The moorland-edge adjacent has a small colony of *Potentilla anglica*. Dowlaw Burn follows a post-glacial meltwater channel cut northeast across the line of the natural south-easterly fall of the land. The head of the burn is marked by a fine series of flushes. Here grow colonies of Dactylorhiza incarnata, both subsp. incarnata and subsp. pulchella, with Eleocharis quinqueflora, Narthecium ossifragum, Parnassia palustris, Pedicularis palustris and Sagina nodosa. The knowes by the burn mark the beginning of Lumsdaine Dean and have Erica cinerea, Helianthemum nummularium and Koeleria macrantha. A few spikes of Gymnadenia conopsea still appear in the grassland with a little Salix repens. Downstream the dean deepens sharply with waterfalls and the rocky banks provide habitat for a number of annual species: Filago minima, F. vulgaris and Spergularia rubra with Cynoglossum officinale. Prunus padus, Rosa pimpinellifolia, R. rubiginosa and Solidago virgaurea are found by the burnside. To the south, just above the dean, the series of flushes continues with Cirsium heterophyllum, Eriophorum latifolium, Euphrasia scottica and Selaginella selaginoides in addition to most of the species in the flushes higher up the burn. Intergrading with the flushes, the species-rich wet meadow has Alchemilla filicaulis subsp. vestita, Briza media, Dactylorhiza fuchsii, Festuca pratensis, Geranium sylvaticum, Geum rivale, Helictotrichon pubescens, Trifolium medium and Valeriana dioica.

In the centre of Coldingham Common lies Long Moss, a valley mire much cut over for peat by the feuars. Some of the horrendous peat-holes have *Vaccinium oxycoccus*. Around a small bog pool there is a considerable area with birch and willow carr and some open areas where wetland communities have re-stabilised following the cessation of peat cutting. *Corallorhiza trifida* and *Pyrola minor* are found in the woodland while *Trientalis europaea* flourishes in the wetland. However *Platanthera bifolia* has not been refound in recent years. The drainage to the north leads into the flushed area that extends down to the Dowlaw Burn. Sadly there is now a high risk of invasion by *Picea sitchensis* and *Rhododendron* from the recent forestry plantings adjacent.

South of Moor House the remains of moorland are now the site for a wind farm and Drone Moss lies alongside. This raised bog has been cut over and very little active *Sphagnum* remains with its *Vaccinium oxycoccus*. It is overlooked by a caravan park whence *Rhododendron* is invading. The

birch and willow carr at the fringe conceals some base-rich springs where a good colony of *Trollius europaeus* survives with *Pinguicula vulgaris* in a more open community. *Trientalis europaea* has been found nearby in the fairly recent past and is probably still present.

A scrap of wet birchwood at Silverwells was also a site for *Corallorhiza* until recently, but part has been developed as a woodland garden and the orchid's survival is uncertain. Silverwells was formerly the home of a botanist, Miss E Logan Home, and an alpine garden nursery that she ran with her sister. She and her friends made many botanical records there in the 1940's, mostly relating to grassland and moorland-edge that has since been lost, though the localities of the records are not well defined.

Woodland is mainly represented by plantations on the site of former oakwoods along the Eye Water and by small deans. The oakwoods were once managed by the monks of Coldingham Priory. Around Grantshouse a small part of the Penmanshiel woods falls in the hectad including Redclues Cleugh whose oaks have *Ceratocaphnos claviculata* and *Melica uniflora* as associates, with a lone bush of juniper by the head of the burn. The Howpark Burn above Grantshouse, with its tributaries Winding Burn and Harelaw Burn, has a little natural woodland, albeit mainly as scrappy wood pasture. *Juniperus communis, Rosa pimpinellifolia* and *Salix myrsinifolia* are accompanied by *Gymnocarpion dryopteris, Helianthemum nummularium* and *Sanicula europaea*. Following the Eye Water downstream from Grantshouse, *Prunus padus* is in evidence and Brockholes Wood still has *Adoxa moschatellina* and *Hyacinthoides non-scripta* with a few old oak stumps under the plantation. Atton Dean has *Galium odoratum, Melica uniflora* and *Polystichum aculeatum*. Brockholes Dean also has the *Melica*. Little is left of Green Wood, though *Stachys officinalis* survives precariously in a clearing. Houndwood no longer has a wood of that name, though there is a modest dean at Houndwood House. There are further scraps of woodland at Howburn, Coveyheugh and Lemington Dean.

A further series of deans are found along burns flowing southeast to the Ale Water, Fleurs and Coldingham. Above Press Castle good colonies of *Equisetum sylvaticum* and *Listera ovata* are present in plantations near the South Grange Burn, *Carex remota* has been found in Silverwells Dean, *Campanula latifolia* lower down the Abbey Burn and *Polystichum setiferum* by the Buskin Burn.

To the west of Auchencrow there is a plantation at Greenburn, south of Bunkle Edge, with a moorland-edge and dean woodland flora including *Achillea ptarmica*, *Erica tetralix*, *Geranium sylvaticum*, *Prunus padus* and *Trifolium medium*.

Some of the **wetlands** have been mentioned under moorland. At Old Cambus Townhead there is a pond where the water level fluctuates leaving a muddy margin, habitat for *Apium inundatum* and *Lythrum portula*. The former moorland setting of this pond has been lost. At Harly Darlies there is small moss, rather separate from the Dowlaw Moss complex, with *Carex curta* and *Hippuris vulgaris*. Towards Dowlaw lies Lowries Knowes pond, which is a reservoir with a dam. The water level fluctuates widely and in suitable years *Lythrum portula* and *Ranunculus peltatus* may thrive. However *Littorella uniflora* appears to have gone, probably in response to eutrophication. Another reservoir at West Loch has an unexpected population of *Stellaria neglecta* near the margin. Coldingham Loch is an altogether more significant water body with *Nuphar lutea, Potamogeton filiformis* and *Potamogeton x nitens*. It also has interesting charophytes, *Chara virgata* and *Tolypella glomerata*. A *Nitella* species has been recorded in the past and could well persist.

Inland grasslands away from the Lumsdaine Dean complex include a tiny knowe at Greenlaw Knowe (or Knowle) with the annuals *Cerastium semidecandrum, Stellaria pallida* and *Vulpia bromoides* with *Arabis hirsuta*. Fields at Westerside have a series of rocky knowes in otherwise

reseeded fields with small populations of a slightly different set of annuals: *Cerastium semidecandrum*, *Geranium pusillum*, *Montia fontana subsp. chondrosperma*, *Sagina apetala subsp. apetala* and *Vulpia bromoides*.

The **coast** is but a short strip and is mainly spectacular cliffs. Only half of Lumsdaine Shore falls in the hectad, the part below Rough Heugh. Here there is *Carlina vulgaris*, *Polygala vulgaris* and *Vicia sylvatica*. *Sedum rosea* is also found here but is more plentiful at Westerside Dean to the southeast. The dean and cliff top at Westerside Dean may still have a little *Antennaria dioica*, *Astragalus danicus*, *Erodium cicutarium* and *Gymnadenia conopsea*. Much more secure are *Koeleria macrantha*, *Orchis mascula*, *Primula veris* and *Saxifraga granulata*.

Arable weed habitats are fairly restricted. At Sunnyside near Auchencrow one plant each of *Centaurea cyanus* and *Chrysanthemum segetum* appeared in set-aside in 2005 with *Fumaria bastardii*, *F. densiflora* and *F. purpurea*, an amazing assemblage for Berwickshire. *Anagallis arvensis* and *Fumaria bastardii* were seen in a field near Silverwells Dean in 2002. *Lamium amplexicaule*, *L. confertum* and *L. hybridum* are fairly widespread. A spectacular show of arable weeds, especially poppies, may be seen at Reston Sand Quarry.

The **quarry** at Grantshouse is now disused. There *Filago vulgaris* and *Myosotis ramosissima* grow on the old quarry floor and on spoil heaps. *Lycopodium clavatum* is on the rock ledges with *Ribes sanguineum* well-naturalised nearby.

The main roads have the usual halophytes and *Rumex longifolius*. The railway cuttings have not been botanised.

Index of Sites NT86 Grantshouse

GR - NT	Ref	Site	Habitats
8060, 8061, 8062,	1	Bunkle Edge, Drakemire, Fawcett	Former moorland, flushes, mire,
8063, 8160		Wood	pine plantation
8065, 8165	2	Grantshouse	Woodland, burnsides, old quarry,
			ruderal
8068	3	Redclues Cleugh	Cleugh woodland
8068, 8069	4	Old Cambus Townhead	Pond and wetland
8165	5	Brockholes Wood	Former oakwood
8166, 8266	6	Winding Burn, Howpark Burn	Wood pasture
8167, 8168, 8267,	7	Penmanshiel Moor, Langstruther Bog,	Forestry, former moorland and
8268, 8367		Broad Bog	mires
8264	8	Atton Dean	Dean woodland
8268	9	Penmanshiel Moss, Old Cambus Wood	Forestry, former bog and
			moorland
8361	10	Greenburn Plantation	Dean woodland
8363	11	Brockholes Dean	Dean woodland
8364, 8463, 8464	12	Green Wood, Houndwood	Former oakwood
8368, 8369		Harly Darlies	Moorland, grassland, wetland
8466, 8467		Drone Moss	Raised bog, carr woodland
8369, 8468, 8469	15	Dowlaw Moss	Mire, flushes, grassland
8560		Auchencrow	Ruderal
8562		Howburn	Burnsides
8562		Houndwood House	Dean woodland
8567, 8568		Long Moss, Coldingham Common	Valley mire, flushes, moorland
8569, 8669		Lumsdaine Dean	Grassland, rock outcrops,
,			burnsides
8569	21	Lowries Knowes	Pond, wetland, knowes
8662, 8663		Coveyhaugh, Lemington Dean	Dean woodland
8664, 8665, 8764,		Press Castle, Grange Plantation	Plantations, policies
8765			, r , r
8667, 8668, 8767,	24	Lumsdaine Moor	Moorland, forestry
8768			, <u>,</u>
8762, 8861, 8862	25	Reston	Riverside, ruderal
8766	26	Silverwells	Wet birchwood, former grassland
			and wetland
8668, 8768, 8769	27	Lumsdaine	Grassland, wetland, ponds
8769		Rough Heugh	Sea braes
8864		Greenlaw Knowe (Knowle)	Grassland on knowe
8866		Silverwells Dean	Dean woodland, grassland
8866, 8867, 8965,		Buskin Burn	Dean woodland
8966			
8868, 8968	32	Westerside	Grassland
8869	33	Westerside Dean	Coastal ravine, cliff tops
8861, 8961, 8962		Reston Sand Quarry	Sand quarry, riverside
8964		Ale Water Bridge	Woodland, burnsides
8965		Abbey Burn	Dean woodland
8966	37	Coldingham, west section	Ruderal
8967	38	West Loch	Reservoir

8969	40	Earnsheugh	Cliff tops
86	41	Sundry	Arable habitats
86	42	Sundry	Sundry habitats

Site Register NT86 Grantshouse

1. Bunkle Edge, Drakemire, Fawcett Wood, 8060, 8061, 8062, 8063, 8160, Habitat lost

Former moorland, flushes, mire, pine plantation

Former rare or scarce species: *Cerastium arvense*, 8160, 1893, J Anderson, Marygold, near, *Huperzia selago*, 8060, 1896, J Hardy, Bunkle Edge, *Linnaea borealis*, 8063, 1933, Miss M I Hope, Fawcett Wood, *Sagina subulata*, 8060, 1893, J Anderson, Drakemire, *Scutellaria galericulata*, 803632, 1982, MEB, Ditch

2. Grantshouse, 8065, 8165, Habitat moderately good in part ♥

Woodland, burnsides, old quarry, ruderal

S	Rare or scarce species	Popul ⁿ	GR-NT	10m	Date	Rec ^{der}	Comment
	[Atriplex littoralis]	Small	816655		2001	MEB	Roadside A1
	Carex pendula	Small	810650		1996	MEB	Large clump growing in spring in
							former woodland.
	Filago vulgaris		811652		1996	MEB	Grantshouse Quarry
	Lycopodium clavatum		812653		1996	MEB	Grantshouse Quarry
	Myosotis ramosissima		811652		1996	MEB	Grantshouse Quarry

Selected axiophytes: Prunus padus, 811652, Stellaria pallida, 809655

Other axiophytes: Adoxa moschatellina, Aira caryophyllea, Ajuga reptans, Anemone nemorosa, Conopodium majus, Luzula pilosa, Mercurialis perennis, Quercus petraea, Rhinanthus minor, Stellaria holostea, Valeriana officinalis, Vulpia bromoides

Intrusive neophytes: Doronicum pardalianches, Sedum album

Former rare or scarce species: *Apium inundatum*, 8065, 1851, Dr G Johnston, pond near Eye Water, *Dianthus deltoides*, 8165, 1853, Dr G Johnston, Grantshouse, *Gnaphalium sylvaticum*, 8065, 1893, A Anderson, heath near road, *Hordeum murinum*, 809653, 1954, G Grahame, *Listera cordata*, 8165, 1836, A A Carr, *Melampyrum pratense*, 8065, 1936, J Brown, *Pyrola media*, 8165, 1834, Dr W Baird, wood opposite Bank House, *Ranunculus auricomus*, 8065, 1936, J Brown, *Rosa pimpinellifolia*, 8065, 1868, Anon, *Sherardia arvensis*, 8065, 1936, J Brown, *Stachys officinalis*, 8065, 1936, J Brown, *Viburnum opulus*, 8165, 1839, J Hardy, *Vicia orobus*, 8065, 1931, J H Craw, a few hundred yards west of Grantshouse

3. Redclues Cleugh, 8068, Habitat moderately good ♥

Cleugh woodland

S	Rare or scarce species	Popul ⁿ	GR-NT	10m	Date	Rec ^{der}	Comment
	Melica uniflora		8068		1999	MEB	

Selected axiophytes: *Ceratocapnos claviculata*, 8068, *Juniperus communis subsp. communis*, 806685, Greenside Hill, near head of burn, one small old bush, *Prunus padus*, 8068

Other axiophytes: Ajuga reptans, Anemone nemorosa, Brachypodium sylvaticum, Bromopsis ramosa, Luzula pilosa, Quercus petraea, Stellaria holostea

Former rare or scarce species: Neottia nidus-avis, 8068, 1928, J H Craw, Pyrola media, 8068, 1839, J Hardy

4. Old Cambus Townhead, 8068, 8069, Habitat moderately good ♥ Pond and wetland

S	Rare or scarce species	Popul ⁿ	GR-NT	10m	Date	Rec ^{der}	Comment
	Apium inundatum		802690		1996	MEB	
	Lythrum portula		802689		1996	MEB	
			802690		1996	MEB	

Selected axiophytes: *Callitriche hermaphroditica*, 802689, 802690

Other axiophytes: Achillea ptarmica, Carex flacca, Veronica scutellata

Former rare or scarce species: *Littorella uniflora*, 8069, 1870, J Hardy, mill pond, *Sparganium emersum*, 8069, 1870, J Hardy, mill pond

5. Brockholes Wood, 8165, Habitat fragmentary

Former oakwood

Selected axiophytes: Chrysosplenium alternifolium, 815654, Prunus padus, 8165

Other axiophytes: Adoxa moschatellina, Allium ursinum, Anemone nemorosa, Hyacinthoides non-scripta, Luzula pilosa, Mercurialis perennis, Quercus petraea

Former rare or scarce species: *Goodyera repens*, 8165, 1865, J Hardy, near the march between Brockholes and Drakemire, *Malva moschata*, 8165, 1853, Dr G Johnston, white flowers, by burn at foot, *Pyrola media*, 8165, 1836, A A Carr, *Pyrola minor*, 8165, 1836, A A Carr

6. Winding Burn, Howpark Burn, 8166, 8266, Habitat moderately good ♥ Wood pasture

S	Rare or scarce species	Popul ⁿ	GR-NT	10m	Date	Rec ^{der}	Comment
	Rosa pimpinellifolia		815665		1996	MEB	
	Salix myrsinifolia		815665		1996	MEB	

Selected axiophytes: Geranium sylvaticum, 823666, Gymnocarpium dryopteris, 823665, Helianthemum nummularium, 8166, 8266, Juniperus communis subsp. communis, 815665, one old bush, Pinguicula vulgaris, 8166, Prunus padus, 8166, 8266, Saxifraga granulata, 8266

Other axiophytes: Achillea ptarmica, Adoxa moschatellina, Aira caryophyllea, Ajuga reptans, Allium ursinum, Anemone nemorosa, Briza media, Carex disticha, Carex flacca, Conopodium majus, Crepis paludosa, Dactylorhiza fuchsii, Dactylorhiza maculata, Dactylorhiza purpurella, Erica tetralix, Geum rivale, Helictotrichon pratense, Helictotrichon pubescens, Hyacinthoides non-scripta, Koeleria macrantha, Linum catharticum, Lychnis flos-cuculi, Lysimachia nemorum, Mercurialis perennis, Potentilla palustris, Quercus petraea, Ranunculus bulbosus, Rhinanthus minor, Sanicula europaea, Stellaria holostea, Thymus polytrichus, Trifolium medium, Valeriana officinalis, Vulpia bromoides

Former rare or scarce species: *Listera ovata*, 8266, 1856, J Hardy, *Pyrola media*, 8266, 1835, Dr G Johnston, *Trollius europaeus*, 8266, 1839, J Hardy, Howpark Burn, *Viburnum opulus*, 8166, 1839, J Hardy, Winding Dean, *Vicia orobus*, 8266, 1835, Dr G Johnston, Howpark Dean

7. Penmanshiel Moor, Langstruther Bog, Broad Bog, 8167, 8168, 8267, 8268, 8367, Habitat fragmentary

Forestry, former moorland and mires

S	Rare or scarce species	Popul ⁿ	GR-NT	10m	Date	Rec ^{der}	Comment
	Lycopodium clavatum	One	823679	63	2008	MEB	Stony track side and ditch bank
		Four	824678	67, 96	2008	MEB	Stony track side and ditch bank
		Seven	825678	08, 36	2008	MEB	Stony track side and ditch bank
		Two	826677	18, 26	2008	MEB	Stony track side and ditch bank
		Two	828677	15	2008	MEB	Stony track side and ditch bank

Selected axiophytes: *Hydrocotyle vulgaris*, 820670

Other axiophytes: Ajuga reptans, Anemone nemorosa, Carex disticha, Carex flacca, Dactylorhiza maculata, Erica tetralix, Luzula pilosa, Potentilla palustris

Former rare or scarce species: *Antennaria dioica*, 8268, 1881, J Hardy, *Apium inundatum*, 8268, 1839, J Hardy, *Botrychium lunaria*, 8167, 1853, J Hardy, *Carex diandra*, 8168, 1853, J Hardy, *Dactylorhiza incarnata*, 8167, 1855, J Hardy, *Eleocharis quinqueflora*, 8167, 1839, J Hardy, Langstruther Bog, 8168, 1839, J Hardy, Broad Bog, *Euphrasia micrantha*, 832678, 1960, Miss L W Frost, side of road, *Huperzia selago*, 8168, 1854, J Hardy, The Blakelaws, near, *Listera ovata*, 8168, 1856, J Hardy, The Blakelaws, bog between, *Lythrum portula*, 8167, 1839, J Hardy, Langstruther Bog, pool and ditch, *Sagina subulata*, 8167, 1839, J Hardy, Penmanshiel Moor, old roadsides, *Sedum villosum*, 8167, 1839, J Hardy, Langstruther Bog, *Selaginella selaginoides*, 8268, 1853, J Hardy, *Trientalis europaea*, 8168, 1882, Dr C Stuart, between Penmanshiel and Old Cambus Burn, *Trollius europaeus*, 8167, 1839, J Hardy, Penmanshiel Moss, moor near, *Utricularia intermedia sens. lat.*, 8167, 1839, J Hardy, Langstruther Bog, *Utricularia minor*, 8167, 1839, J Hardy, Langstruther Bog

8. Atton Dean, 8264, Habitat moderately good in part V

Dean woodland

S	Rare or scarce species	Popul ⁿ	GR-NT	10m	Date	Rec ^{der}	Comment
	Melica uniflora		828646		1996	MEB	On rocky outcrops.

Selected axiophytes: Chrysosplenium alternifolium, 827645, Prunus padus, 827645

Other axiophytes: Adoxa moschatellina, Conopodium majus, Galium odoratum, Mercurialis perennis, Polystichum aculeatum, Quercus petraea, Stellaria holostea

9. Penmanshiel Moss, Old Cambus Wood, 8268, Habitat lost

Forestry, former bog and moorland

Former rare or scarce species: *Drosera anglica*, 8368, 1828, A A Carr, a few specimens growing with D rotundifolia, between Renton Bell and the old post road, *Drosera rotundifolia*, 8368, 1955, G Grahame, *Eleogiton fluitans*, 8268, 1839, J Hardy, deep pools in burn, *Hippuris vulgaris*, 8268, 1839, J Hardy, *Utricularia intermedia sens. lat.*, 8268, 1839, J Hardy, *Utricularia minor*, 8268, 1839, J Hardy

10. Greenburn Plantation, 8361, Habitat moderately good in part ♥

Dean woodland

Selected axiophytes: Chrysosplenium alternifolium, 832637, Geranium sylvaticum, 832637, 836639, Prunus padus, 832637

Other axiophytes: Achillea ptarmica, Carex flacca, Carex viridula subsp. brachyrrhyncha, Erica tetralix, Polystichum aculeatum, Stellaria holostea, Trifolium medium

Former rare or scarce species: Pyrola minor, 8361, 1853, Dr G Johnston, plantations

11. Brockholes Dean, 8363, Habitat fragmentary

Dean woodland

S	Rare or scarce species	Popul ⁿ	GR-NT	10m	Date	Rec ^{der}	Comment
	Melica uniflora		832637		1997	IC	Curtis

12. Green Wood, Houndwood, 8364, 8463, 8464, Habitat fragmentary Former oakwood

S	Rare or scarce species	Popul ⁿ	GR-NT	10m	Date	Rec ^{der}	Comment
	Stachys officinalis	Three	835642		2002	AMcB	McBride, in area recently cleared of
							trees

Former rare or scarce species: Cirsium heterophyllum, 8463, 1853, G Henderson, in the plantation by the side of the post road to the east of, Dianthus deltoides, 8463, 1853, Dr G Johnston, in some parts of the plantations, Listera ovata, 8463, 1836, A A Carr, marshy spot behind the inn, Melampyrum pratense, 8463, 1879, J Hardy, Neottia nidus-avis, 8463, 1893, T Renton, Platanthera chlorantha, 8463, 1853, Dr G Johnston, on the verge of Coldingham Moor, Pyrola media, 8463, 1836, A A Carr, Pyrola minor, 8364, 1879, J Hardy, Viburnum opulus, 8364, 1957, AGL, Vicia orobus, 8463, 1886, Rev G Macfarlane

13. Harly Darlies, 8368, 8369, Habitat good ♥♥

Moorland, grassland, wetland

S	Rare or scarce species	Popul ⁿ	GR-NT	10m	Date	Rec ^{der}	Comment
	Hippuris vulgaris		838695	16	2004	MEB	colony in pool rather overshadowed
							by Salix aurita

Selected axiophytes: Carex curta, 837695

Other axiophytes: Achillea ptarmica, Anemone nemorosa, Carex caryophyllea, Dryopteris carthusiana, Luzula pilosa, Potentilla palustris

Former rare or scarce species: Hippuris vulgaris, 835683, 1955, G Grahame

14. Drone Moss, 8466, 8467, Habitat fine ♥♥♥

Raised bog, carr woodland

S	Rare or scarce species	Popul ⁿ	GR-NT	10m	Date	Rec ^{der}	Comment
	Trollius europaeus	5 cells,	842666		2009	MEB	
		50x30m					
		Small	842667	50	2009	MEB	
	Vaccinium oxycoccos		843670	06	2009	MEB	

Selected axiophytes: Carex curta, 843670, 844667, Hydrocotyle vulgaris, 840671, 844669, Narthecium ossifragum, 843670, Pinguicula vulgaris, 845667, Salix repens, 845667

Other axiophytes: Ajuga reptans, Anemone nemorosa, Briza media, Carex flacca, Carex hostiana, Carex pulicaris, Conopodium majus, Crepis paludosa, Dactylorhiza maculata, Dactylorhiza purpurella, Dryopteris carthusiana, Erica tetralix, Galium uliginosum, Potentilla palustris, Senecio aquaticus, Trifolium medium, Valeriana dioica, Veronica scutellata

Intrusive neophytes: Rhododendron ponticum

Former rare or scarce species: *Carex limosa*, 8466, 1910, Rev J J M L Aiken, *Drosera rotundifolia*, 8466, 1979, MEB, *Trientalis europaea*, 845669, 1980, MEB, *Vaccinium oxycoccos*, 845669, 1980, MEB

15. Dowlaw Moss, 8369, 8468, 8469, Habitat excellent ♥♥♥♥

Mire, flushes, grassland

S	Rare or scarce species	Popul ⁿ	GR-NT	10m	Date	Rec ^{der}	Comment
	Carex dioica		843689	51	2004	MEB	
			849690	76	2004	MEB	
	Dactylorhiza incarnata subsp. incarnata		843689	73, 86	2004	MEB	
		4 cells	844689		2004	MEB	
		30	849691	10	2005	MEB, ENHS	
	Dactylorhiza incarnata subsp. pulchella	Three	844689	36, 86	2005	MEB, ENHS	
	Drosera rotundifolia	Modest	841691	58,96	2004	MEB	
			844689	26	2004	MEB	
			849690	76	2004	MEB	
	Eleocharis quinqueflora		843689	51, 86	2004	MEB	
			844689	36	2004	MEB	
			849690	76	2004	MEB	
	Gymnadenia conopsea	One	847692	80	2005	MEB, ENHS	Not det. to subsp.
	Gymnadenia conopsea subsp. borealis	Two	845694	12	2004	MEB	
	Potentilla anglica		842690	26	2005	MEB, ENHS	
	Sagina nodosa	Two	843689	62	2005	MEB	
		One	844689	85	2005	MEB	
	Spergularia rubra	Small	841696	23	2005	MEB, ENHS	One large patch

Selected axiophytes: *Carex curta*, 838693, 841691, *Helianthemum nummularium*, 844690, 847691, *Hydrocotyle vulgaris*, 838693, 839692, 840692, 842689, 843689, 844689, 846694, *Menyanthes trifoliata*, 842691, *Narthecium ossifragum*, 842688, 842694, 844688, 844689, *Parnassia palustris*, 842688, 843689, 844689, 845688, 849690, *Pedicularis palustris*, 840690, 842688, 843687, 843689, 843689, 844689, 845688, 849690, *Salix repens*, 838694, 841694, 843689, 846692, 849693

Other axiophytes: Achillea ptarmica, Aira caryophyllea, Anemone nemorosa, Briza media, Carex caryophyllea, Carex disticha, Carex flacca, Carex hostiana, Carex pulicaris, Carex viridula subsp. brachyrrhyncha, Conopodium majus, Crepis paludosa, Dactylorhiza fuchsii, Dactylorhiza maculata, Dactylorhiza maculata subsp. ericetorum, Dactylorhiza purpurella, Dryopteris carthusiana, Erica tetralix, Galium uliginosum, Helictotrichon pratense, Isolepis setacea, Koeleria macrantha, Linum catharticum, Lychnis flos-cuculi, Potentilla palustris, Thymus polytrichus, Trifolium medium, Triglochin palustre, Valeriana dioica, Veronica scutellata, Vulpia bromoides

Former rare or scarce species: *Eleogiton fluitans*, 8469, 1854, J Hardy, *Littorella uniflora*, 8468, 1853, Dr G Johnston, Dowlaw Moss Burn

16. Auchencrow, 8560, Habitat fragmentary

Ruderal

Former rare or scarce species: Malva moschata, 8560, 1853, G Henderson, lane to ruins of Billie Castle

17. Howburn, 8562, Habitat fragmentary

Burnsides

Other axiophytes: Ranunculus aquatilis

Intrusive neophytes: Hippophae rhamnoides

18. Houndwood House, 8562, Habitat fragmentary

Dean woodland

[No relevant data held]

19. Long Moss, Coldingham Common, 8567, 8568, Habitat excellent ♥♥♥♥

Valley mire, flushes, moorland

S	Rare or scarce species	Popul ⁿ	GR-NT	10m	Date	Rec ^{der}	Comment
*	Corallorhiza trifida	One	855685	34		MEB	
*	Dactylorhiza incarnata		857689	93	2004	MEB	
	subsp. incarnata						
*			858689	07, 26	2004	MEB	
*	Dactylorhiza incarnata	Four	854685	17	2006	MEB	
*	subsp. pulchella		052605	00	2006	MED	
	Drosera rotundifolia	a 11	853685	92		MEB	
*		Small	853686	93		MEB	
*			854685	02, 17, 54	2006	MEB	
*			855685	34	2006	MEB	
*	Eriophorum latifolium		857689	93	2004	MEB	
*			858689	08, 13	2004	MEB	
*	Euphrasia micrantha	Modest	850682	81	2006	MEB	
*	Galium palustre subsp. elongatum		854685		1999	MEB	
*	Pyrola minor	7 cells	854684		2006	MEB	
*			855685	65, 77	2006	MEB	
*	Trichophorum cespitosum nothosubsp. foersteri		855683		1999	MEB	
*	Trientalis europaea		852687	84, 85, 93	2006	MEB	
*		4 cells	854684		2006	MEB	
*		5 cells	854685		2006	MEB	
*			855685	25, 34	2006	MEB	
*	Vaccinium oxycoccos	Modest	853686	09, 93, 94	2006	MEB	
*		6 cells	854685	23, 74	2006	MEB	
*			-	54		MEB	
L.,		Large	855685	54	2006	WIED	

Selected axiophytes: *Carex acuta*, 856685, *Carex curta*, 853686, *Hydrocotyle vulgaris*, 854684, 856689, *Menyanthes trifoliata*, 854684, *Narthecium ossifragum*, 850684, 852682, 854685, 855685, *Parnassia palustris*, 857689, 858689, *Pinguicula vulgaris*, 858689, *Salix repens*, 855685

Other axiophytes: Carex hostiana, Carex pulicaris, Crepis paludosa, Dactylorhiza maculata, Dryopteris carthusiana, Erica tetralix, Galium uliginosum, Potentilla palustris, Sanicula europaea, Trifolium medium, Valeriana dioica

Former rare or scarce species: *Apium inundatum*, 8568, 1829, Dr G Johnston, in small ponds, *Botrychium lunaria*, 8568, 1831, Dr G Johnston, *Carex dioica*, 8568, 1981, MEB, *Eleocharis quinqueflora*, 859689, 1979, MEB, *Epipactis palustris*, 8568, 1836, A A Carr, *Listera cordata*, 855685, 1979, MEB, *Littorella uniflora*, 8568, 1916, A H Evans, *Lycopodium clavatum*, 8568, 1895, J Hardy, *Platanthera bifolia*, 853687, 1979, MEB, 855685, 1980, MEB, *Sedum villosum*, 8567, 1836, A A Carr, *Utricularia minor*, 8568, 1886, Rev G Macfarlane

20. Lumsdaine Dean, 8569, 8669, Habitat excellent VVV

Grassland, rock outcrops, burnsides

S	Rare or scarce species	Popul ⁿ	GR-NT	10m	Date	Rec ^{der}	Comment
	Carex dioica		851690	08	2004	MEB	
			855691		1988	COB	
	Cirsium heterophyllum		855691		1988	COB	
	Cynoglossum officinale	Nine	862694	11	2001	MEB	
	Dactylorhiza incarnata		855691		1988	COB	Not det. to subsp.
	Dactylorhiza incarnata		857690	86	2004	MEB	-
	subsp. incarnata						
	-		858690	00	2004	MEB	
	Drosera rotundifolia		852691	92	2004	MEB	
			855691		1988	COB	
	Eleocharis		850690	99	2004	MEB	
	quinqueflora						
		Large	851690	08	2005	MEB,	
						ENHS	
			852690	67	2004	MEB	
			852691	92	2004	MEB	
			854691	70	2004	MEB	
			858690	00	2004	MEB	
	Eriophorum latifolium	Small	851690	08	2005	MEB,	
						ENHS	
			851691	82	2005	RH	Holme
		Large	854691	70	2004	MEB	
	Euphrasia scottica		853691	95	2004	MEB	
	Filago minima		853691	99	2005	RH	Holme
		Small	854691	09	2005	MEB,	
						ENHS	
		Large	855692	82	2002	MEB	
		Large	856692	02, 30	2005	MEB,	
						ENHS	
	Filago vulgaris	Two	855691	09	2005	MEB,	
						ENHS	
		30	855692	20	2005	MEB,	
						ENHS	
	Gymnadenia conopsea		855691		1988	COB	
	Rosa pimpinellifolia	One	857692	12	2001	MEB	
		One	862693	58		MEB	
			863695	61		MEB	
			863696	86		MEB	
	Selaginella	Three	852690	67		MEB	
	selaginoides						

Selaginella selaginoides	Large	854691	70	2004	MEB	
Spergularia rubra		853691	99	2005	RH	Holme
	Small	854691	09	2005	MEB,	
					ENHS	
	One	855692	82	2002	MEB	
	Three	856692	02	2005	MEB,	
					ENHS	

Selected axiophytes: Agrimonia eupatoria, 8569, Anthyllis vulneraria, 860693, Equisetum sylvaticum, 851690, 851691, 854690, 854691, Geranium sylvaticum, 8569, 860693, 862693, Helianthemum nummularium, 856692, 860693, 863695, Hydrocotyle vulgaris, 854691, Menyanthes trifoliata, 855691, Narthecium ossifragum, 855691, Orchis mascula, 855691, 861694, Parnassia palustris, 852691, 854691, 855691, 858690, Pedicularis palustris, 850690, 851690, 854691, 855691, Pinguicula vulgaris, 850690, 852690, 852691, 852692, 854691, 855691, 855692, 858690, Polygala vulgaris, 855691, Prunus padus, 858692, 859693, Rosa rubiginosa, 860693, Salix repens, 50691, 855691, Saxifraga granulata, 8569, Solidago virgaurea, 860693

Other axiophytes: Achillea ptarmica, Aira caryophyllea, Ajuga reptans, Alchemilla filicaulis subsp. vestita, Allium ursinum, Anemone nemorosa, Brachypodium sylvaticum, Briza media, Bromopsis ramosa, Carex caryophyllea, Carex disticha, Carex flacca, Carex hostiana, Carex pulicaris, Carex viridula subsp. brachyrrhyncha, Conopodium majus, Crepis paludosa, Dactylorhiza fuchsii, Dactylorhiza maculata, Dactylorhiza maculata subsp. ericetorum, Dactylorhiza purpurella, Dryopteris carthusiana, Erica tetralix, Festuca pratensis, Galium odoratum, Galium uliginosum, Geum rivale, Helictotrichon pratense, Helictotrichon pubescens, Hyacinthoides non-scripta, Iris pseudacorus, Koeleria macrantha, Leontodon hispidus, Linum catharticum, Luzula pilosa, Lychnis flos-cuculi, Lysimachia nemorum, Mercurialis perennis, Ononis repens, Oreopteris limbosperma, Polystichum aculeatum, Potentilla palustris, Quercus petraea, Stellaria holostea, Thymus polytrichus, Trifolium medium, Triglochin palustre, Valeriana dioica, Veronica scutellata

Former rare or scarce species: *Allium oleraceum*, 8569, 1853, Dr G R Tate, [somewhat dubious, could refer to *A. vineale*], *Diphasiastrum alpinum*, 8569, 1895, J Hardy, *Euonymus europaeus*, 8669, 1893, J Hardy, Dowlaw upper dean, north side, *Gentianella campestris*, 8669, 1886, Rev G Macfarlane, *Lepidium campestre*, 8669, 1839, J Hardy, *Pyrola media*, 8569, 1897, Dr C Stuart, *Sherardia arvensis*, 8569, 1984, MEB, *Trollius europaeus*, 8669, 1897, Dr C Stuart

21. Lowries Knowes, 8569, Habitat good ♥♥

Pond, wetland, knowes

S	Rare or scarce species	Popul ⁿ	GR-NT	10m	Date	Rec ^{der}	Comment
	Lythrum portula	One	852698	50	2005	MEB	Small plant on mud by inlet, away
							from main water body
	Potamogeton pusillus		851697		2004	MEB	
			852697		2002	MEB	
	Ranunculus peltatus		852697		1996	MEB	

Selected axiophytes: *Callitriche hermaphroditica*, 852697, *Carduus tenuiflorus*, 857698, *Hydrocotyle vulgaris*, 852697, *Stellaria pallida*, 851696, 854697

Other axiophytes: Briza media, Carex disticha, Koeleria macrantha, Linum catharticum, Ranunculus aquatilis, Veronica scutellata

Former rare or scarce species: Apium inundatum, 8569, 1960, AGL, Littorella uniflora, 8569, 1956, Miss H M Brown

22. Coveyhaugh, Lemington Dean, 8662, 8663, Habitat fragmentary Dean woodland

Other axiophytes: Bromopsis ramosa, Linum catharticum

Intrusive neophytes: Fallopia japonica

Former rare or scarce species: *Listera ovata*, 8662, 1834, A A Carr, Coveyheugh, Eye banks, *Lythrum portula*, 8663, 1833, A A Carr, Lemington Dean, near head of, *Malva moschata*, 8662, 1834, R Dunlop, Coveyheugh, Eye near

23. Press Castle, Grange Plantation, 8664, 8665, 8764, 8765, Habitat moderately good in part ♥

Plantations, policies

S	Rare or scarce species	Popul ⁿ	GR-NT	10m	Date	Rec ^{der}	Comment
	Listera ovata		869653		1996	MEB,	
						PFB	
			871652		1996	MEB,	
						PFB	
	Vicia sativa subsp.		871654		1996	MEB,	
	segetalis					PFB	

Selected axiophytes: Equisetum sylvaticum, 868653, Geranium sylvaticum, 868653

Other axiophytes: Ajuga reptans, Carex flacca, Conopodium majus, Geum rivale, Hyacinthoides nonscripta, Luzula pilosa, Lysimachia nemorum, Sanicula europaea, Stellaria holostea

Intrusive neophytes: Doronicum pardalianches, Hyacinthoides x massartiana

Former rare or scarce species: *Listera cordata*, 8665, 1853, Dr G Johnston, *Littorella uniflora*, 8665, 1853, J Hardy, in a burn above the plantations, *Melampyrum pratense*, 8665, 1944, Miss E Logan Home, *Platanthera bifolia*, 8665, 1910, Rev J J M L Aiken, *Trientalis europaea*, 8665, 1910, Rev J J M L Aiken, *Vicia orobus*, 8664, 1861, G Henderson, on the side of a ditch to the north of the onstead

24. Lumsdaine Moor, 8667, 8668, 8767, 8768, Habitat fragmentary

Moorland, forestry

S	Rare or scarce species	Popul ⁿ	GR-NT	10m	Date	Rec ^{der}	Comment
	Carex dioica		877683		1988	COB	
	Cirsium heterophyllum		877683		1988	COB	
	Drosera rotundifolia		877683		1988	COB	
	Eleocharis		877683		1988	COB	
	quinqueflora						
	Eriophorum latifolium		877683		1988	COB	
	Gymnadenia conopsea		877683		1988	COB	
	Trollius europaeus		872682		1988	COB	
			877683		1988	COB	

Intrusive neophytes: Rhododendron ponticum

Former rare or scarce species: *Coeloglossum viride*, 8667, 1895, A Anderson, *Genista anglica*, 8667, 1886, Rev G Macfarlane, *Gentianella campestris*, 8667, 1839, J Hardy, *Gnaphalium sylvaticum*, 8667, 1886, Rev G Macfarlane, *Osmunda regalis*, 8668, 1871, W Shaw, one, *Potentilla anglica*, 8667, 1916, A H Evans, *Sagina subulata*, 8667, 1893, J Anderson, old roads near head of Dowlaw Dean

25. Reston, 8762, 8861, 8862, Habitat fragmentary

Riverside, ruderal

S	Rare or scarce species	Popul ⁿ	GR-NT	10m	Date	Rec ^{der}	Comment
	Geranium lucidum	Small	880622		1996	PFB	Roadside
	Listera ovata		878621		1996	MEB	Ashdale, garden
	Trifolium striatum		884624		1996	ARJ	Jermyn
	Valerianella locusta	Small	875621		1996	MEB	

Selected axiophytes: Chenopodium bonus-henricus, 875621

Other axiophytes: Ajuga reptans, Conopodium majus, Luzula pilosa, Ononis repens, Ranunculus bulbosus, Rhinanthus minor, Stellaria holostea

Intrusive neophytes: Impatiens glandulifera, Symphoricarpos albus

Former rare or scarce species: *Aethusa cynapium*, 8862, 1956, Miss H M Brown, *Cynoglossum officinale*, 8762, 1836, A A Carr, [*Hyoscyamus niger*], 8862, 1853, A A Carr, banks of Eye below, introduction, *Lemna trisulca*, 8762, 1834, A A Carr, pond behind Heughhead farmhouse, *Platanthera bifolia*, 8861, 1900, Dr C Stuart, railway banks

26. Silverwells, 8766,

Wet birchwood, former grassland and wetland

Former rare or scarce species: *Botrychium lunaria*, 8766, 1931, A A Falconer, *Corallorhiza trifida*, 877665, 1979, MEB, reported as having been seen in recent years 'over much of the wetter part of the wood'. About 20 spikes seen near south side, near two Norway spruce, *Gnaphalium sylvaticum*, 8766, 1966, Miss E Logan Home, *Hypericum humifusum*, 8766, 1952, Mrs E K Swinton, *Listera cordata*, 8766, 1956, Miss H M Brown, *Listera ovata*, 8766, 1886, Rev G Macfarlane, *Neottia nidus-avis*, 8766, 1949, Miss E Logan Home, *Ophioglossum vulgatum*, 8766, 1958, Miss E Logan Home, *Pyrola minor*, 8766, 1950, Mrs E K Swinton, *Trientalis europaea*, 8766, 1956, Miss H M Brown, *Trollius europaeus*, 8766, 1952, Mrs E K Swinton

27. Lumsdaine, 8668, 8768, 8769, Habitat fragmentary

Grassland, wetland, ponds

S	Rare or scarce species	Popul ⁿ	GR-NT	10m	Date	Rec ^{der}	Comment
	Scleranthus annuus		872699		1998	COB	

Selected axiophytes: *Equisetum sylvaticum*, 878680, *Menyanthes trifoliata*, 877683, *Parnassia palustris*, 877683, *Pedicularis palustris*, 877683, *Pinguicula vulgaris*, 870685, 877683, *Polygala vulgaris*, 877683, *Populus tremula*, 871690, *Salix repens*, 877683

Other axiophytes: Achillea ptarmica, Ajuga reptans, Anemone nemorosa, Briza media, Carex flacca, Carex hostiana, Carex pulicaris, Carex viridula subsp. brachyrrhyncha, Conopodium majus, Crepis paludosa, Dactylorhiza fuchsii, Dactylorhiza maculata subsp. ericetorum, Dactylorhiza purpurella, Erica tetralix, Festuca pratensis, Galium uliginosum, Helictotrichon pratense, Leontodon hispidus, Lychnis flos-cuculi, Potentilla palustris, Thymus polytrichus, Triglochin palustre, Valeriana dioica

Intrusive neophytes: Hippophae rhamnoides, Symphoricarpos albus

Former rare or scarce species: Schoenus nigricans, 8769, 1853, Dr G Johnston, below Lumsdaine

28. Rough Heugh, 8769, Habitat fine ♥♥♥

Sea braes

S	Rare or scarce species	Popul ⁿ	GR-NT	10m	Date	Rec ^{der}	Comment
*	Sedum rosea		874699		1986	А	MacDonald
						MacD	

Selected axiophytes: Anthyllis vulneraria, 874698, 874699, 875699, 877699, Carlina vulgaris, 874699, 875699, Helianthemum nummularium, 875699, Polygala vulgaris, 874699, 875699, Saxifraga granulata, 874699, 877699, Vicia sylvatica, 875699

Other axiophytes: Anemone nemorosa, Armeria maritima, Conopodium majus, Festuca pratensis, Hyacinthoides non-scripta, Koeleria macrantha, Leontodon hispidus, Linum catharticum, Ononis repens, Thymus polytrichus

29. Greenlaw Knowe (Knowle), 8864, Habitat fragmentary

Grassland on knowe

S	Rare or scarce species	Popul ⁿ	GR-NT	10m	Date	Rec ^{der}	Comment
	Arabis hirsuta		884648		1996	MEB,	
						PFB	
	Cerastium		884648		1996	MEB,	
	semidecandrum					PFB	
	Rosa pimpinellifolia		884648		1996	MEB,	
						PFB	

Selected axiophytes: Saxifraga granulata, 8864, Stellaria pallida, 884648

Other axiophytes: Conopodium majus, Thymus polytrichus, Vulpia bromoides

30. Silverwells Dean, 8866, Habitat fragmentary

Dean woodland, grassland

S	Rare or scarce species	Popul ⁿ	GR-NT	10m	Date	Rec ^{der}	Comment
	Carex remota	Small	884661		1997	IC	Curtis

Former rare or scarce species: *Aethusa cynapium*, 8866, 1942, Miss E Logan Home, [possibly garden], *Neottia nidus-avis*, 8866, 1952, Mrs E K Swinton, *Pyrola minor*, 882664, 1979, MEB, *Scleranthus annuus*, 8866, 1942, Miss E Logan Home

31. Buskin Burn, 8866, 8867, 8965, 8966, Habitat fragmentary

Dean woodland

S	Rare or scarce species	Popul ⁿ	GR-NT	10m	Date	Rec ^{der}	Comment
	Polystichum setiferum		897660		1996	MEB	

Former rare or scarce species: *Crepis mollis*, 8867, 1924, J H Craw, road to Lumsdaine, a mile beyond Coldingham, *Ophioglossum vulgatum*, 8966, 1853, J Hardy

S	Rare or scarce species	Popul ⁿ	GR-NT	10m	Date	Rec ^{der}	Comment
	Cerastium		888686		1996	MEB	
	semidecandrum						
	Geranium pusillum		886686		1996	MEB	
	Montia fontana subsp. chondrosperma		888686		1996	MEB	
	Sagina apetala subsp. apetala		8868		1996	MEB	

32. Westerside, 8868, 8968, Habitat moderately good in part ♥ Grassland

Other axiophytes: *Aira caryophyllea*, *Vulpia bromoides*

33. Westerside Dean, 8869, Habitat good ♥♥

Coastal ravine, cliff tops

S	Rare or scarce species	Popul ⁿ	GR-NT	10m	Date	Rec ^{der}	Comment
*	Antennaria dioica		885695		1988	COB	
*	Astragalus danicus	Small	889693	69	2003	MEB	
*	Carex distans		881698	11	1986	A	MacDonald
						MacD	
*	Erodium cicutarium		883694		1996	MEB	
*	Gymnadenia conopsea		885695		1988	COB	
*	Juncus gerardii		8869		1996	MEB	
*	Rosa pimpinellifolia		887692		1996	MEB	
*	Sedum rosea	Large	889694	90	2003	MEB	Cliff and scree

Selected axiophytes: Anthyllis vulneraria, 889693, Carex otrubae, 888695, Carlina vulgaris, 886695, Geranium sylvaticum, 8869, Helianthemum nummularium, 885695, 889693, Ligusticum scoticum, 888695, Orchis mascula, 886695, 888693, 889693, Polygala vulgaris, 886695, 887692, Primula veris, 889693, 889694, Saxifraga granulata, 888693, Silene vulgaris, 885695, Solidago virgaurea, 885695, Stellaria pallida, 882695

Other axiophytes: Aira caryophyllea, Allium ursinum, Anemone nemorosa, Armeria maritima, Brachypodium sylvaticum, Briza media, Cochlearia officinalis, Conopodium majus, Dactylorhiza fuchsii, Dactylorhiza maculata subsp. ericetorum, Eupatorium cannabinum, Festuca pratensis, Geum rivale, Helictotrichon pratense, Hyacinthoides non-scripta, Koeleria macrantha, Leontodon hispidus, Linum catharticum, Mercurialis perennis, Silene uniflora, Stellaria holostea, Thymus polytrichus, Trifolium medium

34. Reston Sand Quarry, 8861, 8961, 8962, Habitat fragmentary

Sand quarry, riverside

Former rare or scarce species: Carex divulsa subsp. leersii, 8961, 1893, A Anderson, Eye Water

35. Ale Water Bridge, 8964, Habitat fragmentary

Woodland, burnsides

Selected axiophytes: Silene vulgaris, 892644

Other axiophytes: Cardamine amara, Rhinanthus minor, Trifolium medium, Valeriana officinalis

Intrusive neophytes: Doronicum pardalianches, Hyacinthoides x massartiana

36. Abbey Burn, 8965, Habitat fragmentary

Dean woodland

Selected axiophytes: Campanula latifolia, 8965, Elymus caninus, 899658

Other axiophytes: Allium ursinum, Anemone nemorosa, Conopodium majus, Hyacinthoides non-scripta, Mercurialis perennis, Polystichum aculeatum

Intrusive neophytes: Doronicum pardalianches, Fallopia japonica

37. Coldingham, west section, 8966, Habitat fragmentary Ruderal

Other axiophytes: Bromopsis ramosa

Former rare or scarce species: Spergularia rubra, 8966, 1947, WFS Berwickshire County Botanical Record

38. West Loch, 8967, Habitat fragmentary

Reservoir

S	Rare or scarce species	Popul ⁿ	GR-NT	10m	Date	Rec ^{der}	Comment
	Ranunculus peltatus		892679		1996	MEB	
	Rorippa nasturtium- aquaticum		892679		1996	MEB	
	Stellaria neglecta		893679		1996	MEB	Sheltered damp ground by loch in shade of <i>Ulex</i>

Selected axiophytes: *Callitriche hermaphroditica*, 892679, *Rosa rubiginosa*, 892679

Other axiophytes: Iris pseudacorus, Linum catharticum, Ranunculus aquatilis

39. Coldingham Loch, 8968, Habitat excellent ♥♥♥♥

Loch, wetland

S	Rare or scarce species	Popul ⁿ	GR-NT	10m	Date	Rec ^{der}	Comment
*	Nuphar lutea		894685		1997	JJD	Day, 'CC'
*	Potamogeton filiformis		894685		1997	JJD	Day, 'CC'
*			895683		1992	CDP,	Preston, Hollingsworth, near boat
						PH	house
*	Potamogeton pusillus		894685		1998	CDP,	Preston, Hollingsworth
						PH	
*	Potamogeton x nitens		894685		1996	MEB	
*	Ranunculus peltatus		892688		1998	CDP,	Preston, Hollingsworth, pool at north
						PH	end

Charophytes: *Chara globularis/virgata agg.*, 894685, 1997, J J Day, recorded as *C. virgata*, *Tolypella glomerata*, 894685, 1997, J J Day

Selected axiophytes: Callitriche hermaphroditica, 894685, Hydrocotyle vulgaris, 894685, Menyanthes trifoliata, 894685, Orchis mascula, 893686, Potamogeton pectinatus, 894685, Potamogeton perfoliatus, 894685, Salix pentandra, 894685, Zannichellia palustris, 894685

Other axiophytes: Callitriche hamulata, Carex disticha, Conopodium majus, Iris pseudacorus, Potentilla palustris, Ranunculus aquatilis, Silene uniflora

Former rare or scarce species: *Apium inundatum*, 8968, 1855, Dr G Johnston, *Coeloglossum viride*, 8968, 1844, Prideaux J Selby, *Dactylorhiza incarnata*, 8968, 1895, J Hardy, Uily Strynde near loch, *Filago minima*, 8968, 1895, J Hardy, north side, *Gentianella campestris*, 8968, 1834, Dr G Johnston, *Gymnadenia conopsea*, 8968, 1895, J Hardy, *Littorella uniflora*, 8968, 1960, Dr F H Perring, *Lotus glaber*, 8968, 1833, Dr G Johnston, between the loch and the sea [this habitat is unsatisfactory, may have been a form of *L. corniculatus*], *Platanthera chlorantha*, 8968, 1853, Dr G Johnston, *Potamogeton gramineus*, 8968, 1906, Dr G C Druce, *Sanguisorba minor subsp. minor*, 8968, 1895, Rev G Gunn, dry bank, *Sparganium natans*, 8968, 1833, Dr G Johnston, in foss at the top of loch

Former charophytes: Nitella flexilis/opaca agg., 8968, 1853, G Johnston

40. Earnsheugh, 8969, Habitat moderately good ♥

Cliff tops

S	Rare or scarce species	Popul ⁿ	GR-NT	10m	Date	Rec ^{der}	Comment
*	Sedum rosea		891694		1986	MEB	By waterfall at foot of Westerside
							Dean, scree at foot of cliff
*		Modest	893691	25	2003	MEB	Cliff

Selected axiophytes: Orchis mascula, 893690, Primula veris, 893690, 894690

Former rare or scarce species: *Minuartia verna*, 8969, 1834, A A Carr, *Vicia lathyroides*, 8969, 1893, J Hardy

41. Sundry arable habitats NT86, Habitat fragmentary

S	Rare or scarce species	Popul ⁿ	GR-NT	10m	Date	Rec ^{der}	Comment
	Centaurea cyanus	One	851618		2005	LWG	Sunnyside, set-aside
	Chrysanthemum segetum	One	851618		2005	LWG	Sunnyside, set-aside
			851618		2005	LWG	Sunnyside, set-aside
	Fumaria bastardii	25	851618		2005	LWG	Sunnyside, set-aside
		Two	885662		2002	MEB	Silverwells, below, reseeded grass
	Fumaria densiflora	Large	851618		2005	LWG	Sunnyside, set-aside
	Fumaria officinalis subsp. wirtgenii	Modest	851618		2010	MEB	Sunnyside, barley
	Fumaria purpurea	Two	851618		2005	LWG	Sunnyside, set-aside

Selected axiophytes: *Anagallis arvensis*, 880664, Silverwells Dean, near, *Galeopsis speciosa*, 871690, Lumsdaine Farm steading, *Lamium amplexicaule*, 8965, Temple Hall, 812656, Grantshouse, garden, 820670, Penmanshiel Moor, near, 822692, Penmanshiel Moor, below, 851618, Sunnyside, set-aside, 876697, Rough Heugh, near, 892646, Alewater Bridge, near, *Lamium confertum*, 8864, Greenlaw Knowe, near, 8965, Temple Hall, 822692, Penmanshiel Moor, below,, 885662, Silverwells, below, *Lamium hybridum*, 8965, Temple Hall, 812656, Grantshouse, garden, 876697, Rough Heugh, near, 880622, Reston, garden, 892646, Alewater Bridge, near

Former rare or scarce species: *Anagallis arvensis subsp. foemina*, 8067, 1865, J Hardy, Penmanshiel, *Chrysanthemum segetum*, 8661, 1831, G Henderson, Greenhead, Reston, cornfields, *Clinopodium acinos*, 8067, 1854, J Hardy, Penmanshiel, a few in a field, *Coronopus squamatus*, 8866, 1942, Miss E Logan Home, Silverwells, *Euphorbia exigua*, 8769, 1893, W Shaw, Lumsdaine, near, 8968, 1895, J Hardy, between Coldingham Loch and Pilmuir, *Mentha arvensis*, 8866, 1944, Miss E Logan Home, Silverwells, *Persicaria lapathifolia*, 8067, 1839, J Hardy, Penmanshiel, near, *Ranunculus sardous*, 8067, 1854, J Hardy, Penmanshiel, field at, introduced with foreign clover seed, *Sherardia arvensis*, 8268, 1970, AGL, Penmanshiel moss, cultivated field near, *Stachys arvensis*, 8069, 1893, J Hardy, Old Cambus Townhead, upper fields, *Valerianella dentata*, 8160, 1871, J Anderson, Marygold, cornfields

42. Sundry NT86, Habitat fragmentary

S	Rare or scarce species	Popul ⁿ	GR-NT	10m	Date	Rec ^{der}	Comment
	Echium vulgare	Small	8962		1997	ARJ	Jermyn, A1, east of Reston

Selected axiophytes: *Carex curta*, 8465, Drone Hill, wood well south of, *Geranium sylvaticum*, 822646, Renton, near, *Salix repens*, as *var. fusca*, 844656, Drone Hill, wood well south of, *Silene vulgaris*, 867611, Newmains, on old railway embankment

Former rare or scarce species: *Astragalus glycyphyllos*, 8069, 1856, J Hardy, Old Cambus, Oak Brae near, *Botrychium lunaria*, 8269, 1853, J Hardy, Redheugh, moor above, 8360, 1834, R Dunlop, Mayfield, moor above, 8362, 1834, A A Carr, Warlawbank Camp, heights near, *Carduus nutans*, 8360, 1834, R Dunlop, Mayfield, *Cerastium arvense*, 8067, 1839, J Hardy, Penmanshiel, *Clinopodium vulgare*, 8069, 1856, J Hardy, Old Cambus, Oak Brae near, *Geranium columbinum*, 8067, 1839, J Hardy, Penmanshiel, near, *Hypericum humifusum*, 8064, 1839, J Hardy, Butterdean, 8067, 1839, J Hardy, Penmanshiel, near, *Sedum villosum*, 8068, 1839, J Hardy, Greenside Hill, *Senecio erucifolius*, 8461, 1845, Dr R D Thomson, Sunnyside, near, *Stachys officinalis*, 8067, 1853, Dr G Johnston, Penmanshiel Wood, *Viburnum opulus*, 8964, 1874, Dr J A E Stuart, Bee Edge, *Vicia orobus*, 8763, 1910, Rev J J M L Aiken, Hillend, hedgebank near

NT87 Dowlaw (Systematic sample survey 1998, further samples to 2008)

Hectad Description

Overview

Only 6% of the hectad NT87 is land, all of which falls in Berwickshire. It lies between sea level and 174m at Telegraph Hill.

Most of the hectad lies on Silurian rocks but a tongue of Lower Old Red Sandstone running along the coast as far east as Red Heugh gives rise to the classic unconformity between the two at Siccar Point. The Silurian is not all acid rock: there are streaks of calcareous sandstone and some small intrusive features.

The rugged coastline accounts for most of the land area. Although it has more wilderness character than anywhere else in Berwickshire it is far from pristine. Improved fields abut the sea braes except for a limited area of degraded moorland above Rammel Cove and at Telegraph Hill and the sea braes are almost devoid of woodland, so the range of habitats is limited. Dowlaw Dean is a savage place which captures the imagination of all who visit it, but it too is far from pristine.

A turnip factory now blights Old Cambus Quarry impeding access to the world heritage geological site at Siccar Point.

There are farmsteads at Old Cambus West Mains, Redheugh and Dowlaw with some arable land. A car park at Dowlaw provides access to the ruins of Fast Castle.

Habitats

The **coastline** with its cliffs and sea braes is the principal habitat. Access to the shore is limited and the beaches are but rough boulders, except at Brander Heugh. *Glaucium flavum* occurs sporadically on the beach below the ruins of St Helen's Church with *Cochlearia officinalis subsp. scotica* above. The latter has also been found at Siccar Point. The braes on the Old Red Sandstone are quite

species-rich with Anthyllis vulneraria, Helianthemum nummularium, Koeleria macrantha, Ononis repens, Orchis mascula, Polygala vulgaris and Saxifraga granulata but Astragalus danicus has suffered where there is no grazing and is now very scarce. Stellaria pallida was formerly widespread along the cliff top paths but has now gone where there is no grazing. Some slopes have Hyacinthoides non-scripta under bracken. The limited flushed areas have much Eupatorium cannabinum.

East on the Silurian rocks *Filago vulgaris* occurs on an eroding slope at Lansey Bank while the flora of the less acid sections of the sea braes is only a slightly different mix of species to that on the Old Red Sandstone but grading into acid moorland at the cliff tops. *Astragalus danicus* is now known only on the cliff top at the bay below Dowlaw Dean. Soay sheep have been introduced to the braes east of Fast Castle but have proved a disaster, as they avoid the rougher vegetation and destroy the diverse communities at the cliff tops by herding together and uprooting the turf. Flushed areas have *Equisetum telmateia* and *Eupatorium cannabinum*. *Asplenium marinum* is known at Midden Craig and around Fast Castle while *Sedum rosea* is known at Rammel Cove and between Fast Castle and Dowlaw Dean but much suitable habitat for these two species is inaccessible.

The braes and shore by Brander Heugh at Lumsdaine Shore have a wider range of habitats, shared with the section in hectad NT86 known as Rough Heugh. *Carlina vulgaris, Thalictrum minus* and *Vicia sylvatica* occur on the braes with *Asplenium marinum* on the cliffs and a little *Glaucium flavum* and *Ligusticum scoticum* on the shore. The former colony of *Dianthus deltoides*, perhaps the last surviving coastal colony, was destroyed when an access track was constructed in the 1990's but the lack of grazing was already threatening it.

The dramatic dean at Redheugh has a few **woodland** species such as *Mercurialis perennis* and *Stellaria holostea* as well as the species of the sea braes. *Impatiens glandulifera* is naturalised here as, much more unexpectedly, is *Primula florindae*. A surprising woodland relict is found above Rammel Cove where dwarfed oak and aspen hug the cliff with *Geranium sylvaticum*.

Dowlaw Dean is in many ways an extension of the sea braes and is perhaps most remarkable for the relatively accessible colonies of *Sedum rosea* with *Thalictrum minus*. The eroding parts of the cliffs that form the sides of the dean, particularly those near its foot, are refugia for a range of annual grassland species including *Montia fontana subsp. chondrosperma, Myosotis ramosissima, Sherardia arvensis, Valerianella locusta, Vicia lathyroides* and *Vulpia bromoides* with *Allium vineale and Cerastium arvense*. On slightly more stable slopes they give way to *Helianthemum nummularium, Orchis mascula, Primula veris, Saxifraga granulata* and *Vicia sylvatica*. More acid sections have abundant *Hyacinthoides non-scripta*. A variety of *Hieracia* occur on the cliffs themselves. The burnside is modestly wooded with oak and alder. Associated species include *Adoxa moschatellina, Allium ursinum, Campanula latifolia, Geranium sylvaticum* and *Polystichum aculeatum*. Parts of the dean have recently become overrun with brambles.

Old Cambus Quarry, like Dowlaw Dean, is a glacial meltwater channel, but is uncomprisingly acid. The quarrying and the recent anomalous construction of a factory have changed its appearance and have eliminated much of the sandy grassland at the foot of the rocky sides of the dean. The annual **grassland** species *Cerastium semidecandrum*, *Filago vulgaris*, *Geranium pusillum*, *Spergularia rubra* and *Trifolium striatum* have a precarious existence. *Hyacinthoides non-scripta* is still plentiful. A small **pond** and associated wetland has *Callitriche hamulata*, *Ranunculus aquatilis* and *R. peltatus*.

Telegraph Hill is mainly a mix of species-poor **moorland** and **acid grassland**. The knowes have modest interest as refugia for *Sagina apetala*, *Scleranthus annuus* and *Spergularia rubra*, but their

populations are very small. Similar communities are found on knowes in the fields east of Dowlaw Dean.

The **arable weed** flora is quite diverse when cropping allows it to show. The fields between Dowlaw and Dowlaw Dean have *Anagallis arvensis, Erodium cicutarium, Sherardia arvensis, Stachys arvensis, Thlaspi arvense* and the three scarcer annual *Lamium* species, *L. amplexicaule, L. confertum* and *L. hybridum*. Some of these species only survive at the margins of small unploughed knowes. Old Cambus West Mains, on the Old Red Sandstone, has *Fumaria officinalis subsp. wirtgeniii, Thlaspi arvense* and *Urtica urens*.

GR - NT	Ref	Site	Habitats			
8070	1	Old Cambus Quarry	Rocky grassland, pond			
8070	2	St Helen's Church, below	Sea braes, cliffs, boulder beach			
8170	3	Siccar Point	Sea braes, cliffs			
8270	4	Redheugh	Dean, sea braes, cliffs			
8370	5	Lansey Bank, Midden Craig	Sea braes, cliffs			
8470	6	Rammel Cove	Moorland, sea braes, cliffs			
8570	7	Telegraph Hill	Moorland, rocky knowes, sea			
			braes, cliffs			
8670, 8671	8	Fast Castle	Sea braes, cliffs			
8670	9	Dowlaw Dean	Rocky dean			
8770	10	Brander Heugh	Sea braes, cliffs, shingle beach			
87	11	Sundry	Arable habitats			
87	12	Sundry	Sundry habitats			

Index of Sites NT87 Dowlaw

Site Register NT87 Dowlaw

1. Old Cambus Quarry, 8070, Habitat moderately good in part ♥ Rocky grassland, pond

S	Rare or scarce species	Popul ⁿ	GR-NT	10m	Date	Rec ^{der}	Comment
	Cerastium		801704		1996	MEB	
	semidecandrum						
	Filago vulgaris		801704		1996	MEB	
			802705		1992	MEB	
	Geranium pusillum		801704		1996	MEB	
	Montia fontana subsp.		802705		1992	MEB	
	chondrosperma						
	Ranunculus peltatus		806706		1997	MEB	Pond
	Sagina apetala subsp.		801704		1996	MEB	
	apetala						
	Spergularia rubra		801704		1996	MEB	
	Trifolium striatum		8070		1987	MEB	

Selected axiophytes: Carduus tenuiflorus, 801704, 806706, Stellaria pallida, 802705

Other axiophytes: Anemone nemorosa, Callitriche hamulata, Conopodium majus, Hyacinthoides nonscripta, Iris pseudacorus, Koeleria macrantha, Ranunculus aquatilis, Stellaria holostea, Vulpia bromoides

Former rare or scarce species: *Carex muricata subsp. lamprocarpa*, 8070, 1869, J Hardy, *Cerastium semidecandrum*, 803705, 1983, MEB, disturbed sandy ground by road, *Filago minima*, 803705, 1983, MEB,

disturbed sandy ground by road, *Lythrum portula*, 8070, 1856, J Hardy, bog at west end, *Myosotis ramosissima*, 803705, 1983, MEB, disturbed sandy ground by road, *Potamogeton filiformis*, 8070, 1874, J Hardy, pond, *Sherardia arvensis*, 8070, 1981, MEB, *Vicia lathyroides*, 803705, 1983, MEB, disturbed sandy ground by road

2. St Helen's Church, below, 8070, Habitat fine **VVV**

Sea braes, cliffs, boulder beach

S	Rare or scarce species	Popul ⁿ	GR-NT	10m	Date	Rec ^{der}	Comment
	Cochlearia officinalis		808708		1992	MEB,	90% verification P. Wyse Jackson
	subsp. scotica					PFB	
	Glaucium flavum	Two	807708		2008	LWG,	Velander, on shingle
						KAV	_
	Honckenya peploides	Small	800708	00	2002	MEB	On shingle
	Hordeum murinum		808707		2008	LWG,	Velander, patch, near field boundary
						KAV	

Selected axiophytes: Anthyllis vulneraria, 8070, Carduus tenuiflorus, 8070, 805703, Stellaria pallida, 800708, 804706, 805706

Other axiophytes: Aira caryophyllea, Brachypodium sylvaticum, Briza media, Carex caryophyllea, Carex flacca, Conopodium majus, Dactylorhiza purpurella, Eupatorium cannabinum, Hyacinthoides non-scripta, Koeleria macrantha, Linum catharticum, Lychnis flos-cuculi, Ononis repens, Thymus polytrichus, Trifolium medium

Former rare or scarce species: *Astragalus danicus*, 8070, 1966, DGL, *Astragalus glycyphyllos*, 8070, 1914, Rev J J M L Aiken, sea banks between Siccar Point and Pease Bay, *Dianthus deltoides*, 8070, 1886, Dr C Stuart, on sea banks, *Galeopsis angustifolia*, 8070, 1856, J Hardy, uncultivated rocky and gravelly spot in a field, *Mertensia maritima*, 8070, 1856, J Hardy, beach near Greenheugh Point, *Ophioglossum vulgatum*, 8070, 1931, J H Craw, *Seriphidium maritimum*, 805709, 1981, COB, sea stac

3. Siccar Point, 8170, Habitat fine ♥♥♥

Sea braes, cliffs

S	Rare or scarce species	Popul ⁿ	GR-NT	10m	Date	Rec ^{der}	Comment
	Carex distans		812709		2003	MEB,	
						ENHS	
	Cochlearia officinalis		812708		1992	MEB,	90% verification P. Wyse Jackson
	subsp. scotica					PFB	
	Spergularia media		812709	44	2003	MEB,	
						ENHS	

Selected axiophytes: Carduus tenuiflorus, 816705, Cystopteris fragilis, 8170, Orchis mascula, 812708, Stellaria pallida, 811708

Other axiophytes: Brachypodium sylvaticum, Hyacinthoides non-scripta

Former rare or scarce species: Astragalus danicus, 8170, 1956, AGL, Mertensia maritima, 8170, 1853, J Hardy, two miles east of Pease Dean, Trifolium arvense, 8170, 1839, J Hardy

4. Redheugh, 8270, Habitat fine ♥♥♥

Dean, sea braes, cliffs

S Rare or scarce species	Popul ⁿ	GR-NT	10m	Date	Rec ^{der}	Comment
Astragalus danicus		8270		1999	MEB	

Selected axiophytes: Carduus tenuiflorus, 822704, Carex otrubae, 8270, Helianthemum nummularium, 8270, Orchis mascula, 8270, Polygala vulgaris, 8270, Saxifraga granulata, 8270

Other axiophytes: Armeria maritima, Brachypodium sylvaticum, Briza media, Carex caryophyllea, Carex flacca, Conopodium majus, Dactylorhiza purpurella, Eupatorium cannabinum, Helictotrichon pratense, Hyacinthoides non-scripta, Koeleria macrantha, Leontodon hispidus, Linum catharticum, Mercurialis perennis, Stellaria holostea, Thymus polytrichus, Triglochin palustre

Intrusive neophytes: Impatiens glandulifera

Former rare or scarce species: *Cerastium arvense*, 8270, 1839, J Hardy, *Cirsium heterophyllum*, 8270, 1839, J Hardy, marshy spots on sea banks Redheugh to Dowlaw, *Coeloglossum viride*, 8270, 1856, J Hardy, one plant on sea banks behind the Preventive Service houses, *Gymnadenia conopsea*, 8270, 1963, Mrs E O Pate, *Spergularia rubra*, 8270, 1981, MEB

5. Lansey Bank, Midden Craig, 8370, Habitat fine ♥♥♥

Sea braes, cliffs

S	Rare or scarce species	Popul ⁿ	GR-NT	10m	Date	Rec ^{der}	Comment
*	Filago vulgaris		833701		1998	MEB	Eroding bank

Selected axiophytes: Asplenium marinum, 838701, Carduus tenuiflorus, 832700, Equisetum telmateia, 833700, 833701, Helianthemum nummularium, 832701

Other axiophytes: Aira caryophyllea, Armeria maritima, Carex viridula subsp. brachyrrhyncha, Cochlearia officinalis, Crepis paludosa, Eupatorium cannabinum, Geum rivale, Helictotrichon pratense, Hyacinthoides non-scripta, Koeleria macrantha, Leontodon hispidus, Linum catharticum, Luzula pilosa, Lychnis floscuculi, Mercurialis perennis, Silene uniflora, Trifolium medium

Former rare or scarce species: *Rubus caesius*, 8370, 1839, J Hardy, sea banks between Redheugh and Dowlaw, *Thalictrum minus*, 8370, 1839, J Hardy

6. Rammel Cove, 8470, Habitat fine ♥♥♥

Moorland, sea braes, cliffs

S	Rare or scarce species	Popul ⁿ	GR-NT	10m	Date	Rec ^{der}	Comment
*	Sedum rosea		848705		1986	А	MacDonald
						MacD	

Selected axiophytes: Geranium sylvaticum, 845700, Helianthemum nummularium, 849703, Populus tremula, 841701, 842701

Other axiophytes: Quercus petraea

Former rare or scarce species: *Listera ovata*, 8470, 1853, J Hardy, marshy spots on sea banks Redheugh to Dowlaw, *Mertensia maritima*, 8470, 1853, J Hardy, in considerable abundance on shingle between Redheugh and Dowlaw, *Minuartia verna*, 8470, 1839, J Hardy, seabank between Dowlaw and Redheugh

7. Telegraph Hill, 8570, Habitat fine ♥♥♥

Moorland, rocky knowes, sea braes, cliffs

S	Rare or scarce species	Popul ⁿ	GR-NT	10m	Date	Rec ^{der}	Comment
*	Sagina apetala subsp.		8570		1998	MEB,	
	apetala					PFB	
*	Scleranthus annuus		855704		1998	MEB	
*	Spergularia rubra		850700		1998	MEB	
*			850701		1996	MEB	

Selected axiophytes: Helianthemum nummularium, 85708

Other axiophytes: Aira caryophyllea, Armeria maritima, Carex disticha, Carex flacca, Conopodium majus, Dactylorhiza purpurella, Helictotrichon pratense, Hyacinthoides non-scripta, Isolepis setacea, Koeleria macrantha, Silene uniflora, Thymus polytrichus, Vulpia bromoides

Former rare or scarce species: Radiola linoides, 8570, 1836, J C Belaney

8. Fast Castle, 8670, 8671, Habitat fine ♥♥♥

Sea braes, cliffs

S	Rare or scarce species	Popul ⁿ	GR-NT	10m	Date	Rec ^{der}	Comment
*	Astragalus danicus	2x1m	867708	63	2008	MEB	On top of small knowe 4m from field
							edge
*		3x1m	868708	20	2008	MEB	At top of steep slope and on slope at
							entrance to bay
*	Montia fontana subsp.		8670		1999	MEB	Field knowes by Dowlaw Dean
	chondrosperma						
*	Sedum rosea		866708		1998	CD	Dixon, and nearby

Selected axiophytes: *Asplenium marinum*, 860710, 865709, 866708, 867708, 869706, *Helianthemum nummularium*, 864707, *Orchis mascula*, 867708, 868707, 869706, *Saxifraga granulata*, 869707

Other axiophytes: Armeria maritima, Carex flacca, Dactylorhiza purpurella, Eupatorium cannabinum, Triglochin palustre

Former rare or scarce species: *Cynoglossum officinale*, 8670, 1886, Dr C Stuart, not Lumsdaine Dean locality as stated to have disappeared from there, *Genista anglica*, 8670, 1897, Dr C Stuart, *Gentianella campestris*, 8670, 1853, Dr G Johnston, coast at intervals south from Fast Castle, *Sedum rosea*, 8670, 1886, Dr C Stuart

9. Dowlaw Dean, 8670, Habitat excellent ♥♥♥♥

Rocky dean

S	Rare or scarce species	Popul ⁿ	GR-NT	10m	Date	Rec ^{der}	Comment
*	Allium vineale		867704		1996	DJMcC	
*	Cerastium arvense		865702		1999	MEB,	
						LWG	
*	Dianthus deltoides		8670		1987	SWT	Not refound 2002
*	Montia fontana subsp.		865701		1999	MEB,	
	chondrosperma					LWG	
*	Myosotis ramosissima		865701		1999	MEB,	
						LWG	
*	Polypodium interjectum		863701		1998	MEB	
*	Sedum rosea		865703	23	2002	MEB	in several places including this
*			866704		1986	A	MacDonald
						MacD	
*			868706	61	2004	MEB	
*			869706		1998	CD	Dixon
*	Sherardia arvensis	Small	865701		1999	MEB,	
						LWG	
*	Thalictrum minus	Large	865703	23	2002	MEB	
*		Small	865704	92	2002	MEB	
*		One	867706	70	2002	MEB	
*			868706	61	2004	MEB	
*	Valerianella locusta	Large	867704	29	2004	MEB	
*		Large	867706		1999	MEB,	
						LWG	
*	Vicia lathyroides		865701		1999	MEB,	
	· · ·					LWG	

Selected axiophytes: Asplenium marinum, 8670, Campanula latifolia, 8670, Elymus caninus, 863702, Geranium sylvaticum, 8670, Helianthemum nummularium, 8670, Orchis mascula, 867705, 868705, 868706, Primula veris, 867704, 868706, Rosa rubiginosa, 868706, Saxifraga granulata, 867704, Vicia sylvatica, 865703, 868706

Other axiophytes: Adoxa moschatellina, Aira caryophyllea, Allium ursinum, Anemone nemorosa, Armeria maritima, Brachypodium sylvaticum, Bromopsis ramosa, Cochlearia officinalis, Crepis paludosa, Eupatorium cannabinum, Geum rivale, Helictotrichon pratense, Hyacinthoides non-scripta, Iris pseudacorus, Mercurialis perennis, Polystichum aculeatum, Quercus petraea, Silene uniflora, Stellaria holostea, Thymus polytrichus, Trifolium medium, Vulpia bromoides

Former rare or scarce species: *Astragalus danicus*, 8670, 1897, Dr C Stuart, in turf where it gets the sea air, *Botrychium lunaria*, 8670, 1897, Dr C Stuart, on moor at head of dean, *Minuartia verna*, 8670, 1829, Rev A Baird, *Scleranthus annuus*, 8670, 1963, DGL

10. Brander Heugh, 8770, Habitat fine ♥♥♥

Sea braes, cliffs, shingle beach

S	Rare or scarce species	Popul ⁿ	GR-NT	10m	Date	Rec ^{der}	Comment
*	Atriplex laciniata		8770		1996	MEB,	
						PFB	
*	Cakile maritima		875701	04	2000	MEB	
*	Elytrigia juncea		875700		1996	MEB,	
						PFB	
*	Glaucium flavum		875701		1990	MEB	(One only in 1987)
*	Honckenya peploides		875700		1996	MEB,	
						PFB	
*	Sedum rosea		8770		1990	MEB	
*	Thalictrum minus		875700		1996	MEB,	
						PFB	
*	Trifolium arvense		874700		1987	MEB,	
						SWT	

Selected axiophytes: Anthyllis vulneraria, 875700, Asplenium marinum, 874701, Carlina vulgaris, 874700, 874701, 875700, Helianthemum nummularium, 8770, Knautia arvensis, 8770, Ligusticum scoticum, 874702, 875700, 875701, Polygala vulgaris, 8770, Saxifraga granulata, 8770, Vicia sylvatica, 875700

Other axiophytes: Aira caryophyllea, Armeria maritima, Brachypodium sylvaticum, Carex flacca, Cochlearia officinalis, Eupatorium cannabinum, Helictotrichon pratense, Hyacinthoides non-scripta, Hypericum hirsutum, Koeleria macrantha, Leontodon hispidus, Linum catharticum, Mercurialis perennis, Ononis repens, Silene uniflora, Stellaria holostea, Thymus polytrichus, Trifolium medium

Former rare or scarce species: *Atriplex littoralis*, 8770, 1984, COB, *Crambe maritima*, 8770, 1830, A A Carr, a few plants growing on Lumsdaine Shore, *Dianthus deltoides*, 874700, 1987, MEB, SWT, destroyed by track construction, *Mertensia maritima*, 8770, 1886, Rev G Macfarlane, *Salsola kali*, 8770, 1836, A A Carr

11. Sundry arable habitats NT87, Habitat fragmentary

S	Rare or scarce species	Popul ⁿ	GR-NT	10m	Date	Rec ^{der}	Comment
	Erodium cicutarium	Large	860704		1998	MEB	Dowlaw Dean, near
	Fumaria officinalis subsp. wirtgenii		805703		1996	MEB	Old Cambus West Mains
	Sherardia arvensis		865700		2000	MEB	Dowlaw Dean, near, stubble edge
	Stachys arvensis	Small	866705		1998	MEB	Dowlaw Dean, near

Selected axiophytes: Anagallis arvensis, 865700, Dowlaw Dean, near, 866705, Dowlaw Dean, near, Galeopsis speciosa, 857702, Dowlaw, Lamium amplexicaule, 855702, 856703, Dowlaw, 861705, Dowlaw, barley stubble, Lamium confertum, 8070, Old Cambus West Mains, 861705, Dowlaw, barley stubble, Lamium hybridum, 856702, Dowlaw, garden

Former rare or scarce species: *Ranunculus sardous*, 8670, 1855, J Hardy, Dowlaw, field near, not infrequent, *Stachys arvensis*, 8070, 1893, J Hardy, Old Cambus West Mains, 8670, 1853, Dr G Johnston, Dowlaw Dean, near

12. Sundry NT87, Habitat fragmentary

S	Rare or scarce species	Popul ⁿ	GR-NT	10m	Date	Rec ^{der}	Comment
	Hordeum murinum		804703		1996	MEB	Old Cambus West Mains
	Spergularia rubra	Small	849700	95	2004	MEB	Dowlaw, road to

NT94 Fishwick (resurveyed 2007)

Hectad Description

Overview

Only 3% of the hectad NT94 is in Berwickshire. It lies between 2m on the Tweed below Fishwick and 54m near Horndean. The geology is calciferous sandstones of the Carboniferous overlain with glacial drift.

The land lies close to the River Tweed where there are grassland and aquatic habitats as well as arable fields. There are also burnside habitats below Horndean.

Habitats

The **River Tweed** aquatic species are well represented: *Potamogeton lucens*, *P. x salicifolius*, *P. pectinatus* and *P. perfoliatus* form the core of the pondweed community and are frequent while *P. x olivaceus* occurs below Fishwick Mains. There is a strong colony of *P. x bottnicus* at St Thomas's Island and it is also known at the foot of the pool below Blount Bank. With *Ranunculus pencillatus* a taxon traditionally recognised as *Ranunculus fluitans* is occasional, but it is probably a hybrid clone rather than the species in view of its low fertility.

The **river banks** of the Tweed are varied with some sandstone rock exposures, dry grassland and woodland fragments. *Agrimonia eupatoria, Carduus tenuifolius, Knautia arvensis* and *Origanum vulgare* occur on dry banks while at the river's edge *Acorus calamus* and *Butomus umbellatus* are scarce, *Carex acuta* is frequent and *Glyceria maxima* has spread excessively. At the foot of Blount Bank there is a little *Ballota nigra, Centaurium erythraea* and *Lactuca virosa*. Below Fishwick Mains *Ballota nigra* occurs more plentifully on the sandstone rocks with *Cerastium arvense, Ranunculus bulbosus* and *Trifolium striatum* nearby.

In the **burn** below Horndean there is a little *Berula erecta*.

The **arable fields** adjacent to the river have a rich weed flora. *Fumaria densiflora* occurs with *F*. *officinalis subsp. wirtgenii* while *Lamium amplexicaule*, *L. confertum* and *L. hybridum* grow together. *Amsinkia intermedia* is plentiful. *Draba muralis* has colonised the sandy grassland between the fields and the river.

Index of Sites NT94 Fishwick Mains

GR - NT	Ref	Site	Habitats
9047 (also 8947)	1	Blount Bank, Blount Island	Wooded sandstone bank,
			riverside, aquatic
9048, 9049	2	Frockham Brae, Horndean	Wooded sandstone bank,
			burnside, riverside, aquatic
9149, 9249	3	Fishwick Mains, riverside below, St	Sandstone rocks, scrub, riverside,
		Thomas's Island	aquatic
94	4	Sundry	Arable habitats

Site Register NT94 Fishwick Mains

1. Blount Bank, Blount Island, 9047 (also 8947), Habitat fine in part ♥♥♥

Wooded sandstone bank, riverside, aquatic. The *Potamogeton x bottnicus* colony is accompanied by one of its parents, *P. pectinatus*.

S	Rare or scarce species	Popul ⁿ	GR-NT	10m	Date	Rec ^{der}	Comment
	Ballota nigra		901478		1987	MEB	
	Centaurium erythraea	Large	900478	94	2007	MEB, BSBI	Bank
	Lactuca virosa		901478		1987	MEB	
*	Potamogeton lucens		9047		2007	MEB, BSBI	Flotsam only
*	Potamogeton x bottnicus	Modest	903476	18	2005	MEB	
*	Potamogeton x salicifolius		9047		2007	MEB, BSBI	Flotsam only

Selected axiophytes: *Carex acuta*, 901477, *Potamogeton pectinatus*, 903476, *Potamogeton perfoliatus*, 902476, *Ranunculus fluitans*, 901477, 902476

Other axiophytes: Alisma plantago-aquatica, Brachypodium sylvaticum, Festuca gigantea, Origanum vulgare, Trifolium medium

Intrusive neophytes: Fallopia japonica, Impatiens glandulifera

Former rare or scarce species: Potamogeton pusillus, 9047, 1971, NTHH

2. Frockham Brae, Horndean, 9048, 9049, Habitat moderately good in part V

Wooded sandstone bank, burnside, riverside, aquatic

S	Rare or scarce species	Popul ⁿ	GR-NT	10m	Date	Rec ^{der}	Comment
*	Potamogeton lucens		9048		2004	RVL,	
						TJP	
*	Potamogeton x		9048		2004	RVL,	
	salicifolius					TJP	
	Veronica catenata	One	906494	91	2005	MEB	Horndean

Selected axiophytes: *Berula erecta*,905493, 906494, Horndean, *Carduus tenuiflorus*, 9049, *Carex acuta*, 906490, 907483, 907492, 907493, 907495, *Potamogeton pectinatus*, 906487, *Potamogeton perfoliatus*, 906487, 906489, *Ranunculus fluitans*, 9048, *Solanum dulcamara*, 9048, *Stellaria nemorum*, 9049

Other axiophytes: Achillea ptarmica, Alisma plantago-aquatica, Brachypodium sylvaticum, Carex caryophyllea, Carex flacca, Conopodium majus, Festuca gigantea, Hypericum hirsutum, Iris pseudacorus, Isolepis setacea, Linum catharticum, Origanum vulgare, Phyllitis scolopendrium, Ranunculus bulbosus, Trifolium medium

Intrusive neophytes: Allium paradoxum, Glyceria maxima, Heracleum mantegazzianum, Impatiens glandulifera

Former rare or scarce species: *Apium inundatum*, 9049, 1960, AGL, Horndean, *Potamogeton pusillus*, 9048, 1971, NTHH, 9049, 1971, NTHH, *Pulicaria dysenterica*, 9048, 1829, Baird, Dr W, Holywell Haugh, *Rumex conglomeratus*, 9049, 1960, AGL

3. Fishwick Mains, riverside below, St Thomas's Island, 9149, 9249, Habitat fine in part ♥♥♥

Sandstone rocks, scrub, riverside, aquatic

S	Rare or scarce species	Popul ⁿ	GR-NT	10m	Date	Rec ^{der}	Comment
	Ballota nigra	Large	917497		1987	MEB,	Mutch
						MM	
	Cerastium arvense		917496		1987	MEB	
		Small	920495	29	2003	MEB,	Seed
						BLS	
	Erodium cicutarium		9149		1983	MEB	By river
	Hypericum x		920495	39	2003	MEB	
	desetangsii						
*	Potamogeton lucens		918496		1987	MEB,	
						PFB	
*	Potamogeton x	Large	922493	33	2003	MEB	St Thomas's Island, south bank
	bottnicus						
*	Potamogeton x		926498	35	2003	MEB	
	olivaceus						
*	Rumex conglomeratus	One	923494	36	2003	MEB	
	Trifolium striatum	Modest	917497	22	2007	MEB	
			918496	09	2003	MEB,	Seed
						BLS	
*	Veronica catenata	Modest	921495	61	2003	MEB	

Selected axiophytes: Agrimonia eupatoria, 915497, 918496, Carduus tenuiflorus, 927497, Carex acuta, 915497, 917496, 920495, 921496, 922495, 926498, Carex otrubae, 926498, Knautia arvensis, 920495, 921495, 922495, 924494, Potamogeton pectinatus, 922493, 924494, Potamogeton perfoliatus, 922493, 926498, Ranunculus fluitans, 926498, [Rosa rubiginosa], 9149, possible introduction, Stellaria nemorum, 916496

Other axiophytes: Alisma plantago-aquatica, Allium ursinum, Brachypodium sylvaticum, Bromopsis ramosa, Hypericum hirsutum, Ononis repens, Origanum vulgare, Ranunculus bulbosus, Scirpus sylvaticus, Stellaria holostea, Valeriana officinalis, Veronica montana

Intrusive neophytes: Allium paradoxum, Fallopia japonica, Glyceria maxima, Heracleum mantegazzianum, Impatiens glandulifera

Former rare or scarce species: [*Malva moschata*], 9149, 1829, Baird, Dr W, introduction, *Potamogeton pusillus*, 9149, 1971, NTHH, 9249, 1971, NTHH, *Potamogeton x salicifolius*, 9149, 1876, Brotherston, A, 9249, 1971, NTHH

Former charophytes: Nitella flexilis/opaca agg., 9149, 1853, G Johnston, R. Tweed

S	Rare or scarce species	Popul ⁿ	GR-NT	10m	Date	Rec ^{der}	Comment
	Bromus secalinus	Four	901483		2007	LWG	New Ladykirk, in wheat
	Fumaria densiflora	Modest	920497	77	2003	MEB,	Seed, Fishwick Mains, fields below
						BLS	
			925495		1983	MEB	Fishwick Mains, fields below
			926497		1987	MEB,	Fishwick Mains, fields below
						PFB	
	Fumaria officinalis		920497	77	2003	MEB,	Seed, Fishwick Mains, fields below
	subsp. wirtgenii					BLS	
		Modest	925494	86	2003	MEB	Fishwick Mains, fields below

4. Sundry arable habitats NT94, Habitat fragmentary

Selected axiophytes: *Lamium amplexicaule*, 902484, New Ladykirk, 925495, 926497, Fishwick Mains, fields below, *Lamium confertum*, 922495, 925495, Fishwick Mains, fields below, *Lamium hybridum*, 902484, New Ladykirk, 925495, 926497, Fishwick Mains, fields below

NT95 Paxton

(Systematic sample survey 1999, further samples to 2010)

Hectad Description

Overview

53% of the coastal hectad NT95 is land that falls in Berwickshire. It lies between sea level and 215m at Lamberton Moor. Berwick-upon-Tweed and its bounds, or 'Liberties', have a history as disputed territory, but today fall within England.

The geology is varied. There is a narrow strip of Carboniferous sandstones and limestones along the coastline, inland the higher ground at Lamberton Moor is Silurian. Paxton and Hutton fall on the Carboniferous sandstone while the slope above Foulden to Edingtonhill is on the upper Old Red Sandstone. This meets the lower Old Red Sandstone at the watershed between the Whiteadder and the Eye Waters.

The cliff top north from the English Border below Lamberton has little of botanical interest but there is a rugged undercliff area below which has a character of its own. North again, below Lamberton Shiels, there is a mix of cliffs and sea braes with a varied series of rock strata giving rise to some species-rich habitats especially at Hilton Bay. Most of Lamberton Moor has been destroyed, but a few surprising pockets of vegetation survive. The banks of the Tweed lack much truly natural vegetation but the extensive policies of Paxton House provide refuge for many woodland species. The aquatic flora of the Tweed is diverse, especially near Union Bridge. The fertile arable land is intersected by the Whiteadder Water which runs in a steep-sided valley that gives the riversides an unexpectedly cloistered feel. Here there are relatively rich aquatic, grassland and woodland habitats, albeit considerably fragmented. Edingtonhill Moor is largely destroyed, but here again fragments survive.

There are villages at Paxton, Hutton and Foulden. The A1 trunk road and the mainline railway pass though the hectad.

Habitats

The **coastline** north from the English border commences with undercliff below Lamberton. It is extremely rugged and more or less ungrazed. Much of it is species-poor but there is considerable

botanical interest. The wet ledges below the cliffs hold a large population of *Carex pendula*, a rare species in the Scottish Borders with Dunglass Dean being home to the only other sizeable native colony. *Equisetum telmateia* and *Eupatorium cannabinum* are associates. The cliffs themselves have a little *Asplenium marinum* and some colonies of *Populus tremula* with *Allium ursinum* below, suggesting that much of the undercliff is former woodland. While much of the grassland is on the sandstone and is neutral to acid with some bracken, there are some base-rich sectionson limestone and calcareous sandstone, often on unstable slopes. Here grow *Agrimonia eupatoria, Anthyllis vulneraria, Carlina vulgaris, Centaurium erythraea, Gymnadenia conpsea, Orchis mascula* and much *Vicia sylvatica*. A little *Pinguicula vulgaris* occurs in flushes. There are some large colonies of *Rubus caesius*.

The next section northwards includes some small areas of limestone grassland at Hilton Bay which have a specialised community notable for *Alchemilla glaucescens* and *Sanguisorba minor*. These have *Catapodium rigidum, Polygala vulgaris* and *Primula veris* as associates. More widely distributed are *Agrimonia eupatoria, Carlina vulgaris* and *Helianthemum nummularium*, indeed this may be the best population of the *Agrimonia* in Berwickshire. There is much small-scale habitat variety providing limited opportunities for *Centaurium erythraea, Myosotis ramosissima, Trifolium arvense, T. striatum, Valerianella locusta* and *Viola canina* in dry grassland and for *Parnassia palustris, Pinguicula vulgaris* and *Selaginella selaginoides* in flushes. Two small bushes of juniper occur on the cliffs, the only known survival on the coast. *Astragalus danicus* grows at the cliffedge near the ruins of a salmon netting station. It was thought that *Leontodon hispidus*, with the normal form not far away.

The presence of the railway precariously close above the eroding slopes of Hilton Bay has led to drastic engineering action. Massive boulders have recently been landed on the beach to build a breakwater to reduce the erosion and plastic netting has been draped over the eroding slopes themselves with a wall of concrete blocks at its foot. The engineering has been fairly successful, which is very bad news for the specialised flora dependent on the erosion to keep the grassland habitat open. The netting has encouraged the spread of whins and other scrub species, so the prospects for the rare *Alchemilla glaucescens* are bleak indeed. The current status of the flush species is also in doubt as the underlying spring system appears to have been disturbed by recent work on the railway above and in the fields beyond.

The former **moorland** above the coast at Lamberton is famous for the remarkable discovery of *Tofieldia pusilla* by John Ray in 1671, new to science, though its locality is now thought to have been just on the English side of the border. Agricultural development of the moorland was much delayed by it being a former war zone and having a fragmented ownership structure. Surprisingly a little survives to this day. One field has a large wet hollow where a calcareous flush community survives more or less intact with *Dactylorhiza incarnata* in two colour forms (or subspecies), *Eriophorum latifolium, Parnassia palustis, Pedicularis palustris, Sagina nodosa, Schoenus nigricans, Selaginella selaginoides, Senecio aquaticus* and the charophyte *Chara globularis/virgata agg.*. The surrounding grassland has *Helictotrichon pubescens, Trifolium medium* and *Valeriana dioica*. There is an area of acid grassland with some moorland species to the south and a further flush system towards Mordington with more *Sagina nodosa* and *Selaginella*. *Cerastium arvense* grows on the knowes nearby.

Turning away from the coast to the **River Tweed** it should be noted that the estuary is in England and, though the river is tidal in the hectad, the tides more or less just back-up fresh water so the saline influence is small. The Union Bridge provides an easy point of access to the river and it was the scene for some of the early studies of its aquatic species. *Potamogeton lucens, P. perfoliatus* and *P. x salicifolius* are still present but *P. x bottnicus* has not been recorded since 1971. A sandstone cliff a little above the bridge is a station for *Lactuca virosa* and *Mycelis muralis* and this is probably where *Echium vulgare* was recorded in 1966. The status of both the *Lactuca* and the *Mycelis* is debateable, though if they are introductions both are fully naturalised, particularly the *Lactuca*. Downstream at Paxton House there is a greater variety of habitats. The aquatic species are similar, though *Ranunculus fluitans* and *Zannichellia palustris* are also recorded with the latter perhaps an indicator of slightly saline conditions. The woodland includes modified elm deans with much *Allium ursinum*. *Carex remota* is scarce but two colonies of *Lathrea squamaria* are known, the colony under yews by the old ice house being a fine one. *Ranunculus auricomus*, so scarce in Berwickshire, is recorded from Linn Dean. *Campanula latifolia* and *Sanicula europaea* are a little more frequent. Riverside grassland plants include *Ononis repens* and *Origanum vulgare* while *Carex acuta* grows at the water's edge. *Parietaria judaica* is naturalised on stonework by the river.

The Whiteadder Water contrasts with the Tweed in having a much greater diversity of grassland and woodland habitats, though the aquatic flora is somewhat poorer. The junction of the Tweed and Whiteadder is in England. The Foulden braes across the Whiteadder from Hutton Castle Mill to Hutton Mill were, until recently, species-rich grassland with a partly intact haugh below, but the haugh has received fertiliser and the braes have suffered much scrub encroachment. Meanwhile the woodland on the scaurs at Cripple Nick (or Harper Heugh) has suffered from elm die-back leading to colonisation of the gaps by aggressive species such as Urtica dioica and Chamerion, fuelled by fertiliser run-off from the adjacent fields. A fine colony of Lathyrus sylvestris on partly wooded scree under a cliff at Cripple Nick is a highpoint. This has generally been considered a native, but one could debate this view. Mycelis muralis, as elsewhere, is probably an introduction. Malva neglecta is always an archaeophyte at best, leaving Malva moschata as just possibly native with the equally problematic Vicia sativa subsp. segetalis. While these species suggest that their communities might not be easy to classify, comfort may be taken from Agrimonia eupatoria, Carduus tenuiflorus, Helianthemum nummularium, Koeleria macrantha, Knautia arvensis, Ononis repens and Polygala vulgaris in defining a recognisable native calcareous grassland flora. A feature of the Whiteadder is the eroding scaurs at bends in the river with scrub woodland. Species favouring such habitat include Hypericum hirsutum, Orchis mascula, Origanum vulgare and Vicia sylvatica.

Foulden Dean is a side-dean off the Whiteadder that has much the same flora as the Foulden Braes but part of it is even more calciferous. *Scabiosa columbaria, Listera ovata* and *Viola hirta* are present on the banks with *Dactylorhiza purpurella, Festuca pratensis, Geum rivale* and *Triglochin palustre* near the burn below. Below Hutton Bridge stands Clarabad with a long strip of scrub woodland on the eroding bank below. This has a reasonably complete woodland flora and more hazel than is normal in Berwickshire. Species present include *Adoxa moschatellina, Geranium sylvaticum, Phyllitis scolopendrium, Polystichum aculeatum, Ranunculus auricomus, Rubus caesius, Sanicula europaea* and *Veronica montana*. Following the Whiteadder downstream below Clarabad Mill one comes to the secluded valley know as Tibbie Fowler's Glen after a reclusive woman, supposedly a witch, who once had a cottage there. Much the same mix of species occurs on the braes until the bend of the river is reached where Witches Cleugh lies. The banks here are rich in *Hieracium* species and *Echium vulgare* is present as are *Orchis mascula* and *Primula veris*.

The Lambsmill Burn runs through another side-dean to the Whiteadder. The woodland is much modified but there is a linn below Edrington House where *Poystichum aculeatum* and *P. setiferum* occur with probable hybrids. Woodland species present include *Campanula latifolia* and a little *Hyacinthoides non-scripta* in the more acid woodland, but the current status of the *Gymnadenia conopsea* and *Listera ovata* recorded in 1979 is unknown.

Below Witches Cleugh the Whiteadder runs to Edrington Castle and Cawderstanes. The river here is the station for a large colony of *Ranunculus x kelchoensis*. There are oxbows by the river with

Alisma plantago-aquatica, Iris pseudacorus and Scirpus sylvaticus. This section was until recently overrun with Heracleum mantegazzianum. While that species is much reduced, Allium paradoxum and Impatiens glandulifera abound leaving vanishingly little habitat for Chrysosplenium alternifolium and Stellaria nemorum.

Scrophularia umbrosa and *Symphytum tuberosum* are widespread by the Whiteadder and the Tweed while *Butomus umbellatus* is more local.

The hill road from Chirnside to Ayton crosses former moorland at Edingtonhill. The Covert there has birchwood with remnants of the moorland flora. *Ceratocaphnos claviculata* is a notable species recorded here in some quantity, but it requires confirmation as the only recent record was just into hectad NT85. A somewhat similar fragment occurs at Hag Wood to the east, but this is even more modified.

Miscellaneous habitat fragments include part of the former Whinfield airfield with *Galium mollugo* and *Sherardia arvensis* in grassland.

Arable weeds have a hard time of it in the intensively farmed cereal land near the Tweed and the Whiteadder. There are some fields on the hill above Mordington and Foulden where *Fumaria* bastardii and *F. densiflora* have recently shown up in crops other than cereals. Lamium amplexicaule, L. confertum and L. hybridum are rather more widespread. Anthemis arvensis, Centaurea cyanus and Chrysanthemum segetum were sown in quantity in 2008 in a strip of turnips grown as game cover near Mordington House. Papaver dubium subsp. lecoqii has been noted around Paxton and Foulden villages, while Veronica polita occurs in the walled garden at Mordington House.

The A1 along the coast has the usual **roadside** halophytes. This was one of the first sections for *Cochlearia danica* to colonise, back in 1994. *Armeria maritima* also occurs by the tarmac with *Rumex longifolius* back from the road. The railway bankings were surveyed by a specially-commissioned team of botanists in 1980, when *Bromus erectus* was discovered naturalised near Lamberton. While its presence has been confirmed since, without trespassing on railway property, the full extent of the colony is not known.

GR - NT	Ref	Site	Habitats
9050	1	Whinfield Airfield, east section	Grassland
9053	2	Hutton	Ruderal
9054, 9154	3	Foulden Braes	Grassland, woodland, scaurs
9057	4	Edington Hill Covert	Birchwood, former moorland
9154, 9254, 9255	5	Foulden Dean	Calcareous grassland
9254	6	Hutton Bridge	Woodland
9157, 9257	7	Hag Wood	Plantation on former moorland
9250, 9350, 9351	8	Union Bridge	Riverside, wooded cliff
9251, 9252, 9351,	9	Paxton House	Policy woodland, deans, ponds
9352, 9452			
9253, 9254, 9354	10	Clarabad Wood	Woodland
9352, 9353	11	Paxton	Ruderal
9354, 9453, 9454	12	Tibbie Fowler's Glen, Witches	Riverside, grassland, scaurs
		Cleugh	
9352, 9353, 9452,	13	Edrington Castle, Cawderstanes	Riverside, woodland, cliffs,
9453, 9454			ruderal
9354, 9355, 9454,	14	Lambsmill Burn, Edrington House	Dean woodland
9455			
9355	15	Foulden	Ruderal
9458, 9459	16	Habchester Fort, Ayton Hill	Grassland
9556	17	Mordington House	Policies
9557, 9558	18	Lamberton Moor	Moorland, dry grassland, wet
			grassland, flushes, pond
9558, 9658	19	Lamberton Shiels	Former grassland
9757, 9758	20	Lamberton Undercliff	Sea braes, cliffs
9658, 9659	21	Lamberton Shiels, shore below,	Sea braes, cliffs
		Hilton Bay, Catcairn Bushes	
9757	22	Lamberton Toll	Former wetland
95	23	Sundry	Arable habitats
95	24	Sundry	Sundry habitats

Site Register NT95 Paxton

Index of Sites NT95 Paxton

1. Whinfield Airfield, east section, 9050, Habitat fragmentary

Grassland

S	Rare or scarce species	Popul ⁿ	GR-NT	10m	Date	Rec ^{der}	Comment
	Galium mollugo		901507		1999	MEB	Runway
	Sherardia arvensis		903509		2003	MEB	

2. Hutton, 9053, Habitat fragmentary

Ruderal

3. Foulden Braes, 9054, 9154, Habitat good ♥♥

Grassland, woodland, scaurs

S	Rare or scarce species	Popul ⁿ	GR-NT	10m	Date	Rec ^{der}	Comment
	Echium vulgare		902548		1999	MEB	
	Hypericum x		9054		1984	MEB	
	desetangsii						
	Lathyrus sylvestris	Large	902548		1999	MEB	
			903548		1984	MEB	
	[Malva moschata]		9054		1984	MEB	Probable introduction
	[Malva neglecta]		9054		1984	MEB	
			9154		1985	MEB	
	[Mycelis muralis]	One	904549		1999	MEB	Probable introduction
*	Schoenoplectus		9054		1984	MEB	
	lacustris						
*			9154		1999	MEB,	Aungier
						FMA	
	Vicia sativa subsp.		9154		1999	MEB,	Aungier
	segetalis					FMA	

Selected axiophytes: Agrimonia eupatoria, 902548, Carduus tenuiflorus, 9154, Chrysosplenium alternifolium, 9054, 914545, Elymus caninus, 9054, 9154, Helianthemum nummularium, 9154, Knautia arvensis, 902548, Orchis mascula, 9054, Polygala vulgaris, 9154, Rosa rubiginosa, 9054, Stellaria nemorum, 9054, 9154, Vicia sylvatica, 9154, 902545

Other axiophytes: Adoxa moschatellina, Ajuga reptans, Allium ursinum, Brachypodium sylvaticum, Briza media, Bromopsis ramosa, Cardamine amara, Carex flacca, Conopodium majus, Crepis paludosa, Festuca gigantea, Galium odoratum, Geum rivale, Helictotrichon pratense, Hyacinthoides non-scripta, Hypericum hirsutum, Iris pseudacorus, Koeleria macrantha, Leontodon hispidus, Linum catharticum, Mercurialis perennis, Ononis repens, Origanum vulgare, Polystichum aculeatum, Rhinanthus minor, Scirpus sylvaticus, Stellaria holostea, Thymus polytrichus, Valeriana officinalis, Veronica montana

Intrusive neophytes: Allium paradoxum, Doronicum pardalianches, Fallopia japonica, Heracleum mantegazzianum, Impatiens glandulifera

Former rare or scarce species: *Blysmus compressus*, 9054, 1873, Dr C Stuart, haugh above Hutton Castle Mill, [*Convolvulus arvensis*], 9054, 1873, Dr C Stuart, sandy pasture above red scaur above Hutton Castle Mill, *Epipactis helleborine*, 9154, 1869, Dr C Stuart, Broadmeadows, in tolerable abundance, *Listera ovata*, 9154, 1853, Dr G Johnston, Broadmeadows, *Potamogeton pusillus*, 9054, 1873, Dr C Stuart, Whiteadder near haugh above Hutton Castle Mill

4. Edington Hill Covert, 9057, Habitat moderately good in part ♥

Birchwood, former moorland

Other axiophytes: Ajuga reptans, Stellaria holostea

Former rare or scarce species: *Antennaria dioica*, 9057, 1873, Dr C Stuart, *Dactylorhiza incarnata*, 9057, 1873, Dr C Stuart, as *'var. carnosa'*, probably *subsp. pulchella*, *Epipactis helleborine*, 9057, 1873, Dr C Stuart, Mains road, *Gymnadenia conopsea*, 9057, 1829, Rev A Baird, marshy field, *Platanthera chlorantha*, 9057, 1873, Dr C Stuart, *Pyrola media*, 9057, 1873, Dr C Stuart, *Pyrola minor*, 9057, 1873, Dr C Stuart, *Trollius europaeus*, 9057, 1900, Dr C Stuart, Edington Woods, *Vicia lathyroides*, 9057, 1873, Dr C Stuart

5. Foulden Dean, 9154, 9254, 9255, Habitat fine ♥♥♥

Calcareous grassland

S	Rare or scarce species	Popul ⁿ	GR-NT	10m	Date	Rec ^{der}	Comment
	Festuca ovina subsp.		920548		1999	MEB	This <i>subsp</i> . is believed to favour
	ophioliticola						calcareous grassland
	Geranium pusillum		9154		1985	MEB	
	Listera ovata		921549		1989	PSL	Lusby
	Melica uniflora		922550		1997	AMcB	McBride
	[Mycelis muralis]		922550		1997	AMcB	McBride, probable introduction
	Scabiosa columbaria		920548		1999	MEB	
	Viola hirta		9254		1989	PSL	Lusby

Selected axiophytes: Agrimonia eupatoria, 920548, 921549, Helianthemum nummularium, 920548, Knautia arvensis, 921549, Rosa rubiginosa, 9254, Vicia sylvatica, 921545

Other axiophytes: Ajuga reptans, Brachypodium sylvaticum, Briza media, Bromopsis ramosa, Carex flacca, Dactylorhiza fuchsii, Dactylorhiza purpurella, Festuca pratensis, Geum rivale, Helictotrichon pratense, Hypericum hirsutum, Leontodon hispidus, Linum catharticum, Lysimachia nemorum, Ononis repens, Ranunculus bulbosus, Stellaria holostea, Thymus polytrichus, Trifolium medium, Triglochin palustre, Valeriana officinalis, Veronica montana

Intrusive neophytes: Heracleum mantegazzianum

Former rare or scarce species: [*Malva moschata*], 9254, 1886, Dr C Stuart, on a haugh above Hutton Bridge, *Scabiosa columbaria*, 921549, 1979, MEB

6. Hutton Bridge, 9254, Habitat fragmentary

Woodland

Former rare or scarce species: *Listera ovata*, 921545, 1979, MEB, good oak/elm wood fragment to south of bridge

7. Hag Wood, 9157, 9257, Habitat fragmentary

Plantation on former moorland

Former rare or scarce species: Pyrola minor, 9157, 1891, Dr P W Maclagan

8. Union Bridge, 9250, 9350, 9351, Habitat good in part ♥♥

Riverside, wooded cliff

S	Rare or scarce species	Popul ⁿ	GR-NT	10m	Date	Rec ^{der}	Comment
	Hypericum x	Small	931516	84	2001	MEB	Top of wall
	desetangsii						
	Lactuca virosa		931505		1999	MEB	
			932505	73	2006	MEB	On sandstone rocks and slope below
	[Mycelis muralis]		932512		1999	MEB	Probable introduction
*	Potamogeton lucens		9350		1990	KD	Dale
*			9351		1990	KD	Dale
*	Potamogeton x	Large	931513	97	2001	MEB	
	salicifolius	-					
*		Large	931515	99	2001	MEB	
*	Veronica catenata		933510		1999	MEB	

Selected axiophytes: Potamogeton pectinatus, 9350, Potamogeton perfoliatus, 932513, 933509

Other axiophytes: Alisma plantago-aquatica, Scirpus sylvaticus

Former rare or scarce species: *Allium scorodoprasum*, 9351, 1950, Mrs E K Swinton, *Echium vulgare*, 9350, 1966, Mrs E O Pate, *Epipactis helleborine*, 9250, 1893, A A Falconer, *Lathraea squamaria*, 9350, 1921, J H Craw, above Union Bridge, *Listera ovata*, 9250, 1866, J Hardy, common in woods near Fishwick, *Potamogeton pusillus*, 9250, 1971, NTHH, 9351, 1959, Mrs E K Swinton, *Potamogeton x bottnicus*, 9350, 1971, NTHH, 9350, 1971, NTHH, *Valerianella locusta*, 9351, 1829, Dr G Johnston, below Union Bridge

9. Paxton House, 9251, 9252, 9351, 9352, 9452, Habitat good in part VV

Policy woodland, deans, ponds

S	Rare or scarce species	Popul ⁿ	GR-NT	10m	Date	Rec ^{der}	Comment
	Allium scorodoprasum	Small	947524		1999	MEB	English Border, Paxton
	Carex remota		938522		1984	MEB	Linn Burn
	Hypericum x		930517		1984	MEB	
	desetangsii						
			931518		1999	MEB	
	Lathraea squamaria		932517		1987	DR	Rollo, just to north of burn by
							footbridge
			933522	Large	1999	MEB,	Paxton House, ice house at, under
						PFB	Taxus baccata
*	Potamogeton lucens	Small	9351		1999	MEB	
*			9352		1990	KD	Dale
*			9452		1990	KD	Dale
*	Potamogeton pusillus		9351		1990	COB	
*	Potamogeton x	Large	9351		1999	MEB	
	salicifolius						
	Ranunculus auricomus		9351		1990	COB	
			936523		1990	COB	Linn Dean, east part

Selected axiophytes: Campanula latifolia, 9351, 9352, Carex acuta, 9351, 943522, Elymus caninus, 9351, Potamogeton pectinatus, 9351, 9452, Potamogeton perfoliatus, 9452, 931514, 932516, Primula veris, 9352, 924517, Ranunculus fluitans, 9351, 9452, Stellaria nemorum, 9352, 931513, Zannichellia palustris, 9351, 9452

Other axiophytes: Adoxa moschatellina, Alisma plantago-aquatica, Allium ursinum, Brachypodium sylvaticum, Bromopsis ramosa, Cardamine amara, Carex acutiformis, Conopodium majus, Festuca gigantea, Festuca pratensis, Geum rivale, Hyacinthoides non-scripta, Hypericum hirsutum, Mercurialis perennis, Ononis repens, Origanum vulgare, Phyllitis scolopendrium, Polystichum aculeatum, Ranunculus bulbosus, Sanicula europaea, Stellaria holostea, Trifolium medium, Valeriana officinalis, Veronica montana

Intrusive neophytes: Allium paradoxum, Crassula helmsii, ornamental pond by house, Doronicum pardalianches, Fallopia japonica, Heracleum mantegazzianum, Impatiens glandulifera, Rhododendron ponticum, Symphoricarpos albus

Former rare or scarce species: *Carex divulsa subsp. leersii*, 9352, 1874, J Hardy, in the fern dean, *Centaurium erythraea*, 9351, 1956, S McNeill, Tweed banks, *Potamogeton pusillus*, 9452, 1971, NTHH, *Veronica x lackschewitzii*, 9252, 1889, Dr P W Maclagan, Paxton, pond at Nabdean, could be 924524 or 924525

10. Clarabad Wood, 9253, 9254, 9354, Habitat good ♥♥

Woodland

S Rare or scarce species	Popul ⁿ	GR-NT	10m	Date	Rec ^{der}	Comment
Ranunculus auricomus		9254		1984	MEB	
Rubus caesius		926542		1999	MEB	

Selected axiophytes: Chrysosplenium alternifolium, 926542, Geranium sylvaticum, 929543, Orchis mascula, 926542, Stellaria nemorum, 926542, Vicia sylvatica, 929543

Other axiophytes: Adoxa moschatellina, Ajuga reptans, Allium ursinum, Brachypodium sylvaticum, Bromopsis ramosa, Cardamine amara, Conopodium majus, Festuca gigantea, Geum rivale, Hypericum hirsutum, Mercurialis perennis, Origanum vulgare, Phyllitis scolopendrium, Polystichum aculeatum, Ranunculus bulbosus, Sanicula europaea, Stellaria holostea, Valeriana officinalis, Veronica montana

Intrusive neophytes: Allium paradoxum, Heracleum mantegazzianum, Impatiens glandulifera

11. Paxton, 9352, 9353, Habitat fragmentary Ruderal

S	Rare or scarce species	Popul ⁿ	GR-NT	10m	Date	Rec ^{der}	Comment
	Fumaria officinalis		934530		1992	MEB	Building site
_	subsp. wirtgenii		001500		1000	1 (22)	
	Viola tricolor subsp. tricolor		934530		1999	MEB	Building site

12. Tibbie Fowler's Glen, Witches Cleugh, 9354, 9453, 9454, Habitat good ♥♥ Riverside, grassland, scaurs

S	Rare or scarce species	Popul ⁿ	GR-NT	10m	Date	Rec ^{der}	Comment
	Echium vulgare		944539		1984	MEB	Witches Cleugh, scaur

Selected axiophytes: *Helianthemum nummularium*, 9354, *Knautia arvensis*, 9354, *Orchis mascula*, 930543, *Primula veris*, 931545, 932545, 944539

Other axiophytes: Adoxa moschatellina, Ajuga reptans, Allium ursinum, Brachypodium sylvaticum, Bromopsis ramosa, Conopodium majus, Geum rivale, Hypericum hirsutum, Mercurialis perennis, Ononis repens, Origanum vulgare, Polystichum aculeatum, Stellaria holostea, Thymus polytrichus, Trifolium medium, Valeriana officinalis Former rare or scarce species: *Astragalus glycyphyllos*, 9354, 1834, R Dunlop, Whiteadder beyond Clarabad Mill, *Blysmus compressus*, 9354, 1834, Dr G Johnston, below Clarabad Mill, *Cirsium heterophyllum*, 9354, 1831, R Dunlop, banks of Whiteadder above Clarabad Mill, *Echium vulgare*, 9354, 1979, COB, *Euonymus europaeus*, 9354, 1834, R Dunlop, Whiteadder above Clarabad Mill, *Listera ovata*, 9354, 1829, Dr Thompson, woods below Clarabad Mill, *Potamogeton pusillus*, 9354, 1973, NTHH, *Potamogeton x olivaceus*, 9354, 1973, NTHH, 9454, 1973, NTHH, *Pulicaria dysenterica*, 9453, 1853, Dr G Johnston, *Rumex conglomeratus*, 9354, 1979, COB, *Scabiosa columbaria*, 9454, 1853, Dr G Johnston, *Schoenoplectus lacustris*, 9354, 1973, NTHH, *Sparganium emersum*, 9354, 1970, S M Haslam

13. Edrington Castle, Cawderstanes, 9352, 9353, 9452, 9453, 9454, Habitat moderately good in part ♥

Riverside, woodland, cliffs, ruderal

S	Rare or scarce species	Popul ⁿ	GR-NT	10m	Date	Rec ^{der}	Comment
	Epilobium roseum	Small	939533	32	2001	MEB	Several, one with double flowers
*		Small	939533	58	2006	MEB	By river
	[Malva neglecta]		9353		1999	MEB	
*	Persicaria lapathifolia		940532		1992	MEB	By river
*	Ranunculus x		938534		1991	CDP,	Preston, Croft
	kelchoensis					JMC	
*		Large	939533	58	2006	MEB	One plant with smaller flowers
							tangled up with this colony, could be
							R. circinatus x fluitans

Selected axiophytes: Agrimonia eupatoria, 9353, 9453, Chrysosplenium alternifolium, 936535, Geranium sylvaticum, 944539, Helianthemum nummularium, 9453, Populus tremula, 9353, Primula veris, 9453, Stellaria nemorum, 9353, Vicia sylvatica, 9453

Other axiophytes: Alisma plantago-aquatica, Allium ursinum, Brachypodium sylvaticum, Bromopsis ramosa, Callitriche hamulata, Festuca gigantea, Geum rivale, Hypericum hirsutum, Iris pseudacorus, Mercurialis perennis, Ononis repens, Origanum vulgare, Polystichum aculeatum, Scirpus sylvaticus, Stellaria holostea, Valeriana officinalis

Intrusive neophytes: Allium paradoxum, Fallopia japonica, Heracleum mantegazzianum, Impatiens glandulifera

Former rare or scarce species: [*Artemisia absinthium*], 9353, 1807, Dr J V Thompson, 9453, 1874, J Hardy, introductions, *Euonymus europaeus*, 9353, 1831, Dr G Johnston, wooded bank opposite Edrington Mill, [*Malva moschata*], 9353, 1829, Dr G Johnston, *Potamogeton pusillus*, 9453, 1973, NTHH, *Potamogeton x cooperi*, 9453, 1967, AGL, *Potamogeton x olivaceus*, 9453, 1973, NTHH, *Pyrola minor*, 9353, 1872, Dr C Stuart, *Rubus caesius*, 9353, 1850, Dr G Johnston, *Schoenoplectus lacustris*, 9353, 1973, NTHH, 9453, 1973, NTHH, *Senecio erucifolius*, 9453, 1886, Dr C Stuart, in the Boundary Lane near Edrington, *Stachys officinalis*, 9453, 1807, Dr J V Thompson, Edrington Craigs, near

14. Lambsmill Burn, Edrington House, 9354, 9355, 9454, 9455, Habitat moderately good in part ♥

Dean woodland

S	Rare or scarce species	Popul ⁿ	GR-NT	10m	Date	Rec ^{der}	Comment
	[Malva moschata]		935546		1997	AMcB	McBride, probable introduction
	Polystichum setiferum		9354		1996	MEB	Possible hybrids with <i>P. aculeatum</i>

Selected axiophytes: Agrimonia eupatoria, 935546, Campanula latifolia, 942550

Other axiophytes: Allium ursinum, Brachypodium sylvaticum, Briza media, Bromopsis ramosa, Carex flacca, Conopodium majus, Dactylorhiza purpurella, Festuca gigantea, Geum rivale, Helictotrichon pratense, Hyacinthoides non-scripta, Hypericum hirsutum, Iris pseudacorus, Leontodon hispidus, Linum catharticum, Mercurialis perennis, Phyllitis scolopendrium, Polystichum aculeatum, Ranunculus bulbosus, Scirpus sylvaticus, Thymus polytrichus, Trifolium medium, Valeriana officinalis Intrusive neophytes: Allium paradoxum, Doronicum pardalianches, Heracleum mantegazzianum, Impatiens glandulifera, Sedum album

Former rare or scarce species: *Gymnadenia conopsea*, 935548, 1979, COB, Steep bank, *Listera ovata*, 935548, 1979, COB, Steep bank

15. Foulden, 9355, Habitat fragmentary

Ruderal

S	Rare or scarce species	Popul ⁿ	GR-NT	10m	Date	Rec ^{der}	Comment
	Papaver dubium subsp.		925558		1999	MEB	
	lecoqii						

Selected axiophytes: Lamium confertum, 925558

16. Habchester Fort, Ayton Hill, 9458, 9459, Habitat lost

Grassland

Intrusive neophytes: Hyacinthoides x massartiana

Former rare or scarce species: *Potentilla anglica*, 9458, 1836, A A Carr, Habchester Fort, G Johnston stated that required confirmation

17. Mordington House, 9556, Habitat fragmentary

Policies

S	Rare or scarce species	Popul ⁿ	GR-NT	10m	Date	Rec ^{der}	Comment
	Veronica polita		951561		2008	MEB,	Several in walled garden
						BNC	

18. Lamberton Moor, 9557, 9558, Habitat fine in part ♥♥♥

Moorland, dry grassland, wet grassland, flushes, pond

S	Rare or scarce species	Popul ⁿ	GR-NT	10m	Date	Rec ^{der}	Comment
	Carex dioica	Large	953575		1992	MEB	
			955582		1992	MEB	
	Cerastium arvense		953575		1991	MEB	
	Dactylorhiza incarnata		955582		1999	MEB	'Two forms, one rich crimson, the other pallid pink', probably <i>subsp. pulchella</i> and <i>subsp. incarnata</i>
	Eleocharis quinqueflora	Large	953575		1992	MEB	
			955582		1999	MEB	
	Eriophorum latifolium	Large	955582		1992	MEB	
	Hypericum humifusum		953575		1991	MEB	
	Potamogeton pusillus		953575		1991	MEB	
	Sagina apetala subsp. apetala	Small	955581		1991	MEB	Dry bank
	Sagina nodosa		953575		1991	MEB	
		Small	955582		1991	MEB	

Schoenus nigricans		955582	1999	MEB	
Selaginella selaginoides		953575	1991	MEB	
	Small	955582	1991	MEB	
Veronica catenata		953575	1991	MEB	Pond

Charophytes: *Chara globularis/virgata agg.*, 955582, 1999, MEB, recorded as *C. globularis*, calcareous mire, modest colony

Selected axiophytes: Hydrocotyle vulgaris, 9557, 955582, Menyanthes trifoliata, 9557, 955582, 957588, Parnassia palustris, 955582, Pedicularis palustris, 953575, 955582, Pinguicula vulgaris, 9557, 954584, 955582, 957588

Other axiophytes: Achillea ptarmica, Aira caryophyllea, Ajuga reptans, Alisma plantago-aquatica, Anemone nemorosa, Briza media, Carex disticha, Carex flacca, Carex hostiana, Carex pulicaris, Carex viridula subsp. brachyrrhyncha, Conopodium majus, Crepis paludosa, Dactylorhiza fuchsii, Dactylorhiza maculata, Dactylorhiza purpurella, Erica tetralix, Galium uliginosum, Geum rivale, Helictotrichon pubescens, Isolepis setacea, Linum catharticum, Lychnis flos-cuculi, Potentilla palustris, Senecio aquaticus, Thymus polytrichus, Trifolium medium, Triglochin palustre, Valeriana dioica

Former rare or scarce species: *Antennaria dioica*, 9558, 1829, Dr G Johnston, *Botrychium lunaria*, 9558, 1869, Dr C Stuart, one specimen only, *Carex dioica*, 957588, 1980, MEB, northeast face of hill, good flushes, small colony, *Dactylorhiza incarnata*, 951586, 1980, MEB, good colony near fence, 954584, 1980, MEB, small disturbed area near road, 957588, 1980, MEB, northeast face of hill, good flushes, strong colonies, *Diphasiastrum alpinum*, 9559, 1831, Dr G Johnston, *Drosera rotundifolia*, 954584, 1980, MEB, small disturbed area near road, *Epipactis palustris*, 9558, 1836, A A Carr, *Equisetum hyemale*, 9558, 1836, A A Carr, abundantly, *Euphrasia micrantha*, 956582, 1960, Miss E I Biggar, BSBI party, *Genista anglica*, 9558, 1836, A A Carr, sparingly, *Gnaphalium sylvaticum*, 9558, 1829, Dr G Johnston, *Gymnadenia conopsea*, 9558, 1836, A A Carr, *Hippuris vulgaris*, 9557, 1965, AGL, pond between Lamberton Moor and Mordington, *Huperzia selago*, 9559, 1831, Dr G Johnston, *Listera cordata*, 9558, 1872, W Shaw, among heather, *Orchis morio*, 9558, 1942, J Brown, a few spikes were picked in flower, *Ranunculus peltatus*, 9558, 1889, Dr P W Maclagan, *Schoenus nigricans*, 954584, 1980, MEB, small disturbed area near road, 957588, 1980, MEB, northeast face of hill, good flushes, several good colonies, *Sparganium emersum*, 9557, 1965, AGL, pond between Lamberton Moor and Mordington, near whin covert, *Trollius europaeus*, 9558, 1836, A Carr, Viola tricolor subsp. tricolor, 9558, 1965, AGL

19. Lamberton Shiels, 9558, 9658, Habitat lost

Former grassland

Former rare or scarce species: *Hypericum humifusum*, 9658, 1829, Rev A Baird, Lamberton Shiels, above, *Platanthera bifolia*, 9658, 1836, A A Carr, Lamberton Shiels

20. Lamberton Undercliff, 9757, 9758, Habitat fine ♥♥♥

Sea braes, cliffs

S	Rare or scarce species	Popul ⁿ	GR-NT	10m	Date	Rec ^{der}	Comment
*	Carex distans		9757		1999	PFB	
*	Carex pendula		9757		1999	PFB	
*		Large	971584		2001	MEB,	Here and at intervals south, fine
						LWG	colonies in flushes and under cliffs
*	Centaurium erythraea	Modest	970585	68	2001	MEB,	
						LWG	
*		Modest	970587	83	2001	MEB,	
						LWG	
*		Modest	972583	08	2001	MEB,	
						LWG	

*	Gymnadenia conopsea		9758		1991	FGH	Hardy
*	Rubus caesius		969588		2001	MEB,	
						LWG	
*		Large	970587	27	2004	MEB,	
		_				PFB	

Selected axiophytes: Agrimonia eupatoria, 9757, 9758, Anthyllis vulneraria, 970586, Asplenium marinum, 975579, Carex otrubae, 9757, Carlina vulgaris, 970586, Equisetum telmateia, 9757, 9758, Orchis mascula, 9757, 970586, Pinguicula vulgaris, 9757, 9758, Polygala vulgaris, 9758, Populus tremula, 970586, 970588, 971583, Vicia sylvatica, 9757, 9758

Other axiophytes: Aira caryophyllea, Allium ursinum, Armeria maritima, Brachypodium sylvaticum, Briza media, Bromopsis ramosa, Carex flacca, Cochlearia officinalis, Crepis paludosa, Dactylorhiza fuchsii, Eupatorium cannabinum, Geum rivale, Helictotrichon pratense, Hyacinthoides non-scripta, Koeleria macrantha, Leontodon hispidus, Linum catharticum, Luzula pilosa, Lychnis flos-cuculi, Phyllitis scolopendrium, Silene uniflora, Stellaria holostea, Thymus polytrichus

Former rare or scarce species: *Astragalus glycyphyllos*, 9757, 1916, A H Evans, *Catapodium rigidum*, 970586, 1981, COB

21. Lamberton Shiels, shore below, Hilton Bay, Catcairn Bushes, 9658, 9659, Habitat outstanding in part **VVVV**

Sea braes, cliffs

S	Rare or scarce species	Popul ⁿ	GR-NT	10m	Date	Rec ^{der}	Comment
*	Alchemilla glaucescens	Large	967593		2000	MEB	
*	Astragalus danicus	One	966593	75	2003	MEB,	
						ENHS	
*		Large	969590	33	2002	MEB,	
						BNC	
*	Catapodium rigidum		966595	11	2003	· · · ·	
*			0.67500	60	2010	ENHS	
*		Large	967593	60	2010	MEB	By plastic netting and in gaps in
*		Lorgo	967597		1999	MEB	concrete wall Very plentiful just above shore and
		Large	907397		1999	NICD	for a considerable distance uphill
*		Large	968589		1999	MEB	
*	Centaurium erythraea	Twenty	965596	44	2000		
	Centuar tum er ymraed	1 wenty	105570		2000	PFB	
*		Large	965597		2001	MEB,	
						LWG	
*		Ten	966594	44	2010	MEB	
*		Two	967589	99	2010	MEB	
*	Myosotis ramosissima	Large	966594	17	2000	MEB,	
						PFB	
*		One	967590	65	2000	MEB,	
						PFB	
*	Rubus caesius		969588	48	2004	(
						PFB	
*	Sanguisorba minor	Large	967594	21	2003		
*	subsp. minor	T	0.00702	(2)	2000	ENHS	
*		Large	969593	63	2000	· · · ·	
*	<u> </u>		0.69502		1001	PFB	
	Selaginella		968592		1991	DGL	
	selaginoides						

*	Trifolium arvense		9659		2005	JTM	Mercer
*	Trifolium striatum		9658		2003	JM	Muscott
*		Small	966593	74	2000	MEB,	
						PFB	
*	Valerianella locusta		965597		2000	MEB	
*	Viola canina		9659		1990	FGH	Hardy
*	Viola hirta		967593		1999	MEB	

Selected axiophytes: Agrimonia eupatoria, 9658, 9659, Anthyllis vulneraria, 9658, 967593, Asplenium marinum, 9658, Asplenium marinum, 969591, Carduus tenuiflorus, 967592, Carex otrubae, 968593, Carlina vulgaris, 966595, 967593, 968588, 968591, 969588, 969590, Equisetum telmateia, 9658, 965599, Geranium sylvaticum, 9658, Helianthemum nummularium, 9659, Juniperus communis subsp. communis, 967594, two bushes, Knautia arvensis, 967593, Ligusticum scoticum, 9658, 967596, Orchis mascula, 9659, 969588, 969589, Parnassia palustris, 968589, Pinguicula vulgaris, 968588, 968589, 968591, Polygala vulgaris, 9659, 968589, Populus tremula, 969587, Primula veris, 9658, 966595, 967593, 967593, Rosa rubiginosa, 9659, Saxifraga granulata, 965596, Vicia sylvatica, 9658, 9659

Other axiophytes: Aira caryophyllea, Ajuga reptans, Allium ursinum, Armeria maritima, Brachypodium sylvaticum, Briza media, Carex caryophyllea, Carex disticha, Carex flacca, Carex pulicaris, Carex viridula subsp. brachyrrhyncha, Cochlearia officinalis, Conopodium majus, Dactylorhiza fuchsii, Dactylorhiza maculata, Dactylorhiza purpurella, Eupatorium cannabinum, Geum rivale, Helictotrichon pratense, Helictotrichon pubescens, Hyacinthoides non-scripta, Hypericum hirsutum, Koeleria macrantha, Leontodon hispidus, Linum catharticum, Luzula pilosa, Lychnis flos-cuculi, Ononis repens, Origanum vulgare, Phyllitis scolopendrium, Ranunculus bulbosus, Rhinanthus minor, Silene uniflora, Stellaria holostea, Thymus polytrichus, Trifolium medium, Vulpia bromoides

Intrusive neophytes: Centranthus ruber, Fallopia japonica

Former rare or scarce species: *Carex distans*, 9659, 1979, COB, *Daucus carota subsp. carota*, 9659, 1980, C M Sargent, J O Mountford, Lamberton Railway, *Gentianella amarella*, 9659, 1836, A A Carr, sea banks below Lamberton Shiels, accepted G Johnston, *Honckenya peploides*, 9659, 1807, Dr J V Thompson, *Rosa pimpinellifolia*, 9659, 1807, Dr J V Thompson, *Sedum rosea*, 9659, 1829, Dr G Johnston, between Lamberton and Burnmouth, *Valerianella locusta*, 9659, 1980, C M Sargent, J O Mountford, *Viola hirta*, 9659, 1980, C M Sargent, J O Mountford

22. Lamberton Toll, 9757, Habitat lost

Former wetland

Selected axiophytes: Carduus tenuiflorus, 9757, Knautia arvensis, 9757

Former rare or scarce species: *Epipactis palustris*, 9757, 1829, Dr G Johnston, field below, *Eriophorum latifolium*, 9757, 1829, Dr G Johnston, field below, *Schoenus nigricans*, 9757, 1829, Dr G Johnston, field below

23. Sundry arable habitats NT95, Habitat fragmentary

S	Rare or scarce species	Popul ⁿ	GR-NT	10m	Date	Rec ^{der}	Comment
	Aethusa cynapium		916519		1991	JW	Wimham, Broadmeadows, set-aside
	Centaurea cyanus		957565		2008	MEB,	Mordington House, near, sown in
						BNC	game crop of turnips
	Chrysanthemum		957565		2008	MEB,	Mordington House, near, sown in
	segetum					BNC	game crop of turnips
		Large	973579		2003	JM	Muscott, Lamberton, below
	Erodium cicutarium		9757		1991	MEB	Lamberton, below
	Fumaria bastardii		940580		2005	LWG	Peelham, winter beans, turnips, oats
		Two	948578		2005	LWG	Peelham, turnips

Fumaria densiflora		940580	2005	LWG	Peelham, winter beans, turnips, oats
	Three	941575	2005	LWG	Peelham, beans
		974572	1985	MEB	Lamberton Toll, roots
		974574	1999	MEB	Lamberton, below
Papaver dubium subsp. lecoqii		932537	1999	MEB	Paxton, near
		933537	1999	MEB	Paxton, near
Viola tricolor		972575	1994	MEB	Lamberton, below

Selected axiophytes: *Galeopsis speciosa*, 940580, Peelham, *Lamium amplexicaule*, 9659, Lamberton, 912537, Hutton, 974570, Lamberton, below, *Lamium confertum*, 909539, Hutton, 912537, Hutton, 927537, Clarabad, near, 934542, Clarabad Mill, 938530, Paxton, *Lamium hybridum*, 9659, Lamberton, 909539, Hutton, 933537, Paxton, 934535, Paxton, 938530, Paxton, 940580, Peelham, 952599, Ayton Hill

Former rare or scarce species: *Euphorbia exigua*, 9259, 1836, A A Carr, roadside between Peelwalls and Bastleridge, *Fumaria densiflora*, 973574, 1981, MEB, Lamberton, roots field, *Geranium pusillum*, 9353, 1807, Dr J V Thompson, Paxton, hedges near, *Mentha arvensis*, 9351, 1952, Mrs E K Swinton, Union Bridge, *Ranunculus arvensis*, 9352, 1873, Kelly, A, Paxton, near, *Scandix pecten-veneris*, 9255, 1951, AGL, Foulden, near, *Sherardia arvensis*, 9757, 1807, Dr J V Thompson, Lamberton Shiels, at turnpike, *Silene noctiflora*, 9255, 1931, A A Falconer, Foulden, *Stachys arvensis*, 9757, 1807, Dr J V Thompson, Lamberton, gravelly cornfield below, plentiful

24. Sundry NT95, Habitat fragmentary

S	Rare or scarce species	Popul ⁿ	GR-NT	10m	Date	Rec ^{der}	Comment
	[Atriplex littoralis]	Small	966593		1999	MEB	Lamberton, A1 near
		Small	973571		2002	MEB	English Border, A1 at
	[Daucus carota subsp.		956562		2008	MEB,	Mordington House, near, sown in
	carota]					BNC	set-aside
	[Malva moschata]		956562		2008	MEB,	Mordington House, near, sown in
						BNC	set-aside

Selected axiophytes: Saxifraga granulata, 9659, Lamberton, A1 near, Vicia sylvatica, 948577, Mordington, near

Former rare or scarce species: *Allium vineale*, 921527, 1972, G Grahame, Spittal House, Paxton, roadside at, *Baldellia ranunculoides*, 9356, 1922, WFS Berwickshire County Botanical Record, Foulden, *Epipactis helleborine*, 9757, 1916, A H Evans, Lamberton, *Galium boreale*, 9151, 1831, Dr G Johnston, roadside half way between here and West Fishwick, *Listera ovata*, 9658, 1829, Dr G Johnston, boggy ground on Ayton road at 4 mile stone [from Berwick], [*Nymphoides peltata*], 9156, 1840, G Henderson, Foulden New Mains, in a large pond or dam head behind the farm, introduced from Hen Poo, Duns Castle, *Pulicaria dysenterica*, 9757, 1836, A A Carr, Lamberton, marshy ground near by the sea side near old coal pit, *Ranunculus circinatus*, 9156, 1853, Dr G Johnston, Foulden East Mains, mill dam, *Silaum silaus*, 9151, 1835, Prof J H Balfour, Fishwick, near [probably sent to him by an anonymous recorder], *Trollius europaeus*, 9155, 1900, Dr C Stuart, Foulden West Mains, in the strips

NT96 Eyemouth (resurveyed 2006, 2010)

Hectad Description

Overview

38% of the coastal hectad NT96 is land, all of which falls in Berwickshire. It lies between sea level and 195m at Ayton Hill.

The geology is complex and has been extensively studied. Relatively acid Silurian rocks underlie the higher ground to the west of St Abbs Head and form much of the cliffs between Burnmouth and Eyemouth while tongues of the Lower Old Red Sandstone have weathered to give the productive farmland around Ayton and towards Coldingham. St Abbs Head is an intrusive feature, largely of andesite and basalt but there is vent agglomerate immediately adjacent in Starney Bay. Further andesite outcrops are responsible for the gorges along the Ale Water and for Hairy Ness by Eyemouth Fort. More vent agglomerate outcrops at Killedraught Bay, Fleurs Dean and St Abbs village. Carboniferous sandstones and limestones outcrop around Burnmouth, while Chester Hill is capped by Upper Old Red Sandstone conglomerate.

The complex geology has led to a varied coastline in what is the most species-rich hectad in Berwickshire, despite its limited land area. Sadly the coast is ploughed almost to the cliffs except at St Abbs Head and on the Silurian rock nearby, so the botanical interest is largely on the sea braes and shores. Inland, the main features are the woodlands along the Ale and Eye Waters though there is grassland interest at Chester Hill and north of Millar's Moss.

Eyemouth is the largest town in Berwickshire and there are villages at Ayton, Coldingham, St Abbs and Burnmouth. The harbour at Eyemouth has recently been enlarged and there is modest industrial development. There are small harbours at St Abbs and Burnmouth. The A1 trunk road and the mainline railway pass though the hectad.

Habitats

The **coast** provides the principal habitats of the hectad. In the southernmost section around Ross Point the cliffs are steep and inaccessible while above the houses at Ross there is much scrub. The ravine at Ross has lost some of its interest recently, including a flush with *Pinguicula vulgaris*, but there is *Equisetum telmateia* and *Eupatorium cannabinum*, the latter a widespread species on the sea braes. The braes north to Burnmouth are rich in *Hieracia* and *Origanum vulgare* is frequent.

The ravine below Burnmouth has crumbling slopes prone to slippages and is very species-rich but, alas, it is now dominated by *Cotoneaster* species and *Centranthus ruber* with sloes and whins also encroaching on the grassland. *Rubus caesius* is quite plentiful immediately behind the beach with *Ranunculus sceleratus* nearby, while *Sanguisorba minor*, *Viola hirta*, *Myosotis ramosissima* and *Valerianella locusta* survive as features of the slopes. The first two of these species are under threat from the intrusive neophytes while the last two struggle in the face of rabbit burrowing and grazing, though the rabbits do help to keep the habitat open. *Leontodon saxatilis* was thought to be present alongside the *Viola hirta* but it proves to be a small form of *L. hispidus*. Normal *L. hispidus* is plentiful on the braes not far away. A form of *Petroselinum crispum* with flat rather than crisped leaves is well naturalised here. There is a good colony of *Geranium sanguineum* just beyond the houses at Partanhall, a rarity in Berwickshire but plentiful on the coast south of Berwick.

As the braes continue north the scrub is mainly sloe and is confined to the higher slopes. Below this there is splendid calcareous grassland with an abundance of *Primula veris* and *Orchis mascula* accompanied by *Carlina vulgaris, Helianthemum nummularium, Polygala vulgaris, Saxifraga granulata* and great masses of *Vicia sylvatica*. *Arabis hirsuta, Catapodium rigidum, C. marinum, Thalictrum minus, Trifolium fragiferum* and *Viola canina* are present in small quantity with *Ligusticum scoticum* and *Triglochin maritimum* on the rocks at the shore. The vegetation changes abruptly where the Silurian rocks begin and the coast north is mainly inaccessible cliff. The bay just beyond Fancove Head has some accessible ledges where the calcareous grassland species reappear. The land drops away beyond Blaikie Heugh and on the slope past Horse Head there are small colonies of *Viola tricolor* in the grassland.

The coast south of Eyemouth, seaward of Gunsgreen, is varied and interesting with many small coves and low promontories. The Eyemouth Golf Course is adjacent and much good habitat has been lost over the years to agriculture and now to the fairways and greens. Fertiliser runoff onto the braes is an increasing issue. Nevertheless the botanical interest remains high. *Astragalus danicus* is scattered at the cliff top, there is a tiny patch of maritime heath with a fine population of *Scilla verna*, one slope has a magnificent colony of *Viola canina* and wet places on the rocks harbour *Carex distans, Schoenus nigricans, Seriphidium maritimum, Spergularia media* and *Triglochin maritimum. Ligusticum scoticum* is widespread. However the new harbour wall has destroyed a rich shoreline where *Primula veris* and *Orchis mascula* were formerly plentiful and dumping has introduced a suite of neophytes, in particular *Allium paradoxum, Crocosmia x crocosmiflora* and *Sedum album*.

Eyemouth Fort occupies a promontory on the Old Red Sandstone to the north of the town and its turbulent history has ensured the destruction of any grassland interest. However the northwest side of the promontory is andesite and at the very tip stands Hairy Ness. Here there is a tiny amphitheatre where *Puccinellia distans subsp. borealis* is found in a largely vegetation-free area. Following the cliff northwest the slopes become less rocky and *Euphrasia tetraquetra* and *Centuarium erythraea* occur. Killedraught Bay lies just to the north again and for a modest length the sea braes are very species-rich with *Carlina vulgaris, Gymnadenia conopsea, Listera ovata* and other calcicoles. *Rosa rugosa* has recently naturalised here, forming an unwelcome thicket behind the shore below.

There is little habitat at the top of the cliffs at Linkim Kip, but *Primula veris* remains constant through to the foot of Fleurs Dean, where *Carlina vulgaris* also flourishes. Fleurs Dean itself is much given over to scrub and its botanical interest is declining, with *Cynoglossum officinale* one of the casualties. However small open flushed areas survive for the present where *Carex pulicaris, Dactylorhiza fuchsii, Gymnadenia conopsea* and *Pinguicula vulgaris* are found. Linkim Shore has been much botanised over the years so there is evidence that the interest of the sandy grassland behind the beach has declined. *Myosotis ramosissima* and *Valerianella locusta* just hang on but *Vicia lathyroides* was last seen in 1994 so its survival is more doubtful. There is a good show of bluebells in spring under the bracken on the slopes behind where a tiny colony of *Corydalis claviculata* was refound in 2010. Immediately to the north of Linkim Shore at Yellow Craig Head there is a complex of bays, promontories, saltmarsh and flushes of high botanical interest. Highlights *are Carex distans, C. extensa, C. otrubae, Eleocharis quinqueflora, Glaux maritima, Parnassia palustris, Pinguicula vulgaris, Spergularia media* and *Triglochin maritimum*. A wholly unexpected recent arrival is *Crambe maritima*. One plant has flourished on a small beach and flowered for the first time in 2009.

Coldingham Bay has a sandy beach popular with holiday makers in the summer so the disappearance of *Cakile maritima* in the 1990's was attributed to them. This seems to have been a fallacy as the *Cakile* has now re-colonised in some abundance. The frequency of *Atriplex* species,

especially *A. laciniata*, is similarly variable. The modest dunes behind the beach with *Ammophila arenaria*, allegedly deliberately introduced to stabilise the sand, and *Leymus arenarius* are also home to a small colony of *Geranium sanguineum*, better colonies of *Carex arenaria* and *Thalictrum minus* and a large population of *Stellaria pallida* by the beach huts. The grass banks are no longer grazed and scrub is spreading, but *Primula veris* is still widespread. Homeli Knowe, a fort-like feature at the foot of Milldown Burn has a few *Gymnadenia conopsea* and many *Listera ovata* with *Helianthemum nummularium*, *Koeleria macrantha*, *Primula veris* and *Orchis mascula*. *Astragalus danicus* appears to have been lost since 1996. The *Anthyllis vulneraria* here formerly supported a colony of Small Blue butterflies, but these died out quite recently though another colony has been discovered near Eyemouth. The Milldown Burn has a small dean with woodland species including *Phyllitis scolopendrium*, which has probably increased recently. Behind the north end of the beach *Clematis vitalba* has naturalised in great abundance over bracken and other vegetation.

The cliffs to the immediate south of St Abbs village suffer from dumping and *Sedum album* in particular has colonised to excess, endangering a colony of *Trifolium arvense*, though this species is also present about the harbour. A small colony of *Daucus carota* at the foot of the cliffs is the sole extant population known in Berwickshire and does not seem to relate to cultivars. It has a long recorded history in this neighbourhood. Starney Bay, to the north of the village has related geology and *Trifolium arvense* is plentiful on the cliffs. There is a little *Astragalus danicus* on the cliff top and the slopes below have *Agrimonia eupatoria, Centaurium erythraea, Helianthemum nummularium* and *Orchis mascula*.

Ligusticum scoticum is plentiful on the north face of White Heugh where the geology changes to andesite. This geological fault properly marks the beginning of St Abbs Head, very much the Berwickshire Mecca of birdwatchers and botanists. The botanical interest is secondary to the sea birds and has been much modified over the centuries by settlement, cultivation, quarrying, the construction of a reservoir on the site of a mire and even a short-lived nine-hole golf course. In the circumstances it is perhaps remarkable that so much has survived with the main losses relating to maritime heath and mire communities. The key to the high survival rate is the hardness of the andesite and basalt, and their mineralogy is what favours the specialist plants of the head. While *Minuartia verna* is the most characteristic of these, with good colonies on inland cliffs at Kirk Hill and near Petticowick, the very extensive population of *Astragalus danicus* at the cliff edge and on the knowes with *Koeleria macrantha* as an associate is perhaps more significant. Here they are accompanied by abundant *Armeria maritima* with *Silene uniflora* more restricted to the cliff edge. *Sagina subulata* has recently been discovered on an undistinguished knowe not far from the old lighthouse and near a small colony of *Viola canina*.

The slopes below Kirk Hill and by Mire Loch have some notable annuals: *Anagallis arvensis*, *Catapodium rigidum, Myosotis ramosissima, Sherardia arvensis, Torilis nodosa, Trifolium striatum* and much *Vulpia bromoides*. Some of these annuals, the *Torilis* in particular, are threatened by the spread of *Sedum album*. The coastal rocks are very inaccessible but there are further populations of *Ligusticum scoticum* and a little *Catapodium marinum*. The cliffs on the northwest side of the old lighthouse have substantial but totally inaccessible colonies of *Sedum rosea*. At Petticowick the north end of the geological fault defining St Abbs Head is reached and Silurian rocks follow northwards. Juncus ambiguus occurs by a seepage on the beach where occasional plants of *Puccinellia distans subsp. borealis* may be found. This grass has its main colony on a sea stac in Broadhaven Bay nearby, with a little *Seriphidium maritimum*. Conversely, the main colony of the *Seriphidium* is on a boulder beach adjacent. The rocky slopes of Broadhaven Bay have good colonies of *Orchis mascula* and *Hyacinthoides non-scripta*, the latter being absent on the andesite. In the recesses of the bay by West in Thirle Heugh there are further colonies of *Sedum rosea*, some plants of which may be reached with care.

Inland from West in Thirle there are a series of rocky knowes across to Millar's Moss Reservoir. Most of the **inland grassland** here is fertilised and the botanical interest has suffered accordingly. *Stellaria pallida* remains frequent on the tops and *Cerastium arvense* is quite widespread on the lower slopes. *Filago minima* and *Geranium pusillum* are not faring well and *Filago vulgaris* has not been seen since 1983. Elsewhere inland grassland is rare. There are fragments on knowes by the Eye Water above the Victoria Jubilee Bridge near Ayton. Here *Carex muricata subsp. lamprocarpa* just survives with *Koeleria macrantha* but *Dianthus deltoides* appears to have been lost. *Malva neglecta* occurs here in two places and also in a number of other localities near the coast as an archaeophyte. It is often associated with *M. moschata* and *M. sylvestris*. In better condition is the grassland on rocks and a steep slope at Chester Hill near Burnmouth. Here a calcareous community occurs, not dissimilar to that on the sea braes below, with plentiful *Primula veris* and *Orchis mascula* and an unexpected colony of *Arabis hirsuta*. *Viola lutea* just survives in the remains of a more acid community on the hill top.

Wetland is almost limited to the two small reservoirs at Millar's Moss and Mire Loch. The former is notable for *Potamogeton filiformis* which has its headquarters in the nearby Coldingham Loch. There is also *Ranunculus peltatus*, *Zannichellia palustris* and the charophyte *Chara globularis/virgata agg*. but the *Ranunculus baudotii* recorded in 1954 has never been found again and may have been casual. However *Littorella uniflora* has disappeared since 1994 so the water chemistry may have been changing. Mire Loch is much used by Kittiwakes for bathing and is not very species-rich, though the adjacent flushes have much *Dactylorhiza purpurella* and *Hydrocotyle vulgaris*. A taxon that survived the mire destruction, and may even have originated then, is *Equisetum x litorale*.

Woodland is mainly represented by the deans along the Ale and Eye Waters. Whitfield Wood by the Ale Water was formerly very wet woodland with moorland adjacent and had a specialist flora but only vestiges of these communities survive. The Ale Water has a long series of deep gorges with apparent botanical potential. The reality is rather disappointing. Allium ursinum, Phyllitis scolopendrium and Polystichum aculeatum are plentiful as are Claytonia sibirica and Symphytum tuberosum as introductions but more specialist woodland indicators like Adoxa moschatellina and Sanicula europaea are very scarce. Near the foot of the Ale Water the geology changes and Geum rivale, Hypericum hirsutum and Saxifraga granulata appear. Just at the junction with the Eye Water there is a remarkable rock outcrop, the Kip Rock. Here Allium vineale var. compactum and *Echium vulgare* are found. The steep banks opposite have an even more unexpected community with Astragalus glycyphyllos and Thalictum minus. While the Eye Water both above this point to Ayton and downstream to Netherbyres has many pleasant wooded banks they are much modified by plantings and by intrusive neophytes such as Allium paradoxum and Doronicum pardalianches. There is *Cardamine amara* and a little *Campanula latifolia*. Myrrhis odorata and Oenanthe crocata are very frequent. Berula erecta occurs in an old mill stream. Some of the rocky banks have colonies of Daphne laureola, thought to be an introduction in Berwickshire, but a wellnaturalised one. The few plants of *Carex pendula* at Netherbyres could be garden escapes as could the Polystichum setiferum nearby while Tulipa sylvestris is a well-naturalised introduction near the house. All the Viburnum opulus, especially evident around Eyemouth, is clearly planted.

Moorland is all but extinct in the hectad away from the few coastal fragments. Nevertheless a surprising number of moorland and moorland-edge species may be found in the Feuarsmoor, Mileknowe and Drill Plantations, Longueville and Whitfield Wood. There is a little *Calluna* with such species as *Achillea ptarmica, Carex disticha, C. flacca, Geum rivale, Rhinanthus minor* and *Trifolium medium. Rhinanthus* is a species in serious decline in Berwickshire and the colonies here are some of the best remaining in the county. The woodland rides are one of the few localities in Berwickshire where *Mentha arvensis* is still found, as it almost gone from arable fields.

The settlements have a variety of **ruderal habitats** with species of interest. Outside Coldingham there is a rocky knowe at Coldingham Law with *Geranium pusillum* among the remnants of a grassland flora but there is also a colony of *Artemisia absinthium*, notable because it could be a survival from plants cultivated for medicinal purposes by the monks of Coldingham Priory. This species is also found in St Abbs and at least until very recently at Ross, below Burnmouth. *Epilobium roseum* is present in Coldingham, St Abbs and Eyemouth while *Coronopus squamatus* is a speciality of the Eyemouth area, being more often found around the town than in the fields, though it used to be frequent in field gateways at Gunsgreen before the golf course development. *Hordeum murinum* is almost restricted to the coastal strip in Berwickshire and occurs here and there around Coldingham, St Abbs and Eyemouth. *Fumaria capreolata* was found at the base of a wall in Eyemouth in 2010, a similar habitat to its one other Berwickshire locality at Cockburnspath. *Sagina maritima* occurs about the harbours of St Abbs, Burnmouth and Eyemouth and occasionally by roads. Eyemouth has been mentioned under a variety of habitat headings and, despite its predominately urban nature, its monad, NT9464, is the most botanically diverse in Berwickshire in terms of rare or scarce plant species with twenty-seven such species present.

The roadsides have the usual halophytes but have been relatively little surveyed for other plants of interest. The railway has not been surveyed, but no banks worthy of particular attention have been noted. However *Ceterach officinarum* has a good colony on the lane leading to the old Ayton station.

The hectad has a relatively rich **arable weed** flora, especially in the fields adjacent to the coast, but it is now rare to see many plants of the scarcer species. *Anthriscus caucalis* has prospered briefly in two fields on Northfield in recent years but *Chrysanthemum segetum* has all but disappeared except in wildflower sowings. *Stachys arvensis* is occasionally met with at the headland by the coastal path and *Anagallis arvensis* is persistent in one field at Burnmouth where *Borago officinalis* has recently become naturalised where it had been grown as a crop. *Fumaria* species are well represented. *Fumaria purpurea* appeared in some profusion along a headland to the north of Eyemouth in 2000 and has been met with on disturbed ground elsewhere about the town. One plant of *F. bastardii* was seen in 2010 but *F. densiflora* has not been seen since 1981. *F. muralis subsp. boraei* and *F. officinalis subsp. officinalis* are widespread with *F. officinalis subsp. wirtgenii* occasional. *Lamium amplexicaule, L. confertum* and *L. hybridum* are all quite frequent.

Index of Sites NT96 Eyemouth

GR - NT	Ref	Site	Habitats
9061, 9160	1	Victoria Bridge, Eye Water	Grassland on rocky knowes,
,			riverside
9063, 9064, 9163	2	Whitfield Wood, Ale Water	Wet woodland, burnside, heathy
, ,			grassland
9065, 9066	3	Coldingham, east section, Coldingham	Ruderal, rocky knowe
,		Law	, <u>,</u>
9067, 9068	4	Millar's Moss	Grassland on rocky knowes,
			reservoir
9062, 9063, 9162,	5	Feuarsmoor, Mileknowe and Drill	Woodland on former moorland
9163		Plantations, Longueville	
9166	6	Coldingham Bay	Sandy beach, dunes, cliffs,
			burnsides
9167, 9168, 9266,	7	St Abbs Village, Northfield	Harbour, cliffs, pond, ruderal
9267			
9167	8	St Abbs Head NNR, Starney Bay	Cliff tops, sea braes
9168, 9169	9	St Abbs Head NNR, St Abbs Head	Grassland on rocky knowes, cliff
			tops, cliffs, gullies, reservoir on
			site of former mire
9068, 9069	10	St Abbs Head NNR, Petticowick	Grassland on rocky knowes,
			cliffs, rocky beach
9068, 9069	11	West in Thirle, Broadhaven Bay	Cliffs, gullies
9260, 9261, 9361		Ayton, Ayton Castle, Eye Water	Ruderal, dean woodland,
			grassland
9162, 9262, 9263	13	Linthill, Ale Water near, Little Dean	Dean woodland, rock outcrops
9362, 9462	14	Old Linthill, Ale Water, Eye Water	Dean woodland, basic rock
			outcrop
9363, 9364, 9365,	15	Eyemouth, Eyemouth Fort, Hairy	Harbour, sandy beach, cliff tops,
9463, 9464, 9465		Ness	sea braes, dean woodland, ruderal
9364, 9465	16	Killiedraught Bay	Sea braes
9165, 9264, 9265	17	Fleurs Dean, Linkim Kip	Dean with base-rich grassland
			and scrub, sea braes
9265, 9266, 9365	18	Linkim Shore, Yellow Craig	Sandy beach and grassland, base-
			rich flushes, rocky foreshore
9560	19	Chester Hill	Base-rich crumbling cliffs,
			grassland
9560, 9660	20	Burnmouth, south	Cliffs, sea braes, ruderal
9561		Burnmouth, north	Base-rich crumbling cliffs, sea
			braes
9562	22	Fancove Head	Cliff tops
9464, 9563, 9564	23	Gunsgreen	Cliff tops, sea braes, base-rich
			flushes, harbour wall, ruderal
96	24	Sundry	Arable habitats
96	25	Sundry	Sundry habitats

Site Register NT96 Eyemouth

1. Victoria Bridge, Eye Water, 9061, 9160, Habitat fragmentary

Grassland on rocky knowes, riverside

S	Rare or scarce species	Popul ⁿ	GR-NT	10m	Date	Rec ^{der}	Comment
	Carex muricata subsp.	Two	916603	20	2009	MEB	Road verge rocks
	lamprocarpa						
	Malva neglecta		912607		1994	MEB	Archaeophyte
			918603		1994	MEB	

Selected axiophytes: Berula erecta, 918603, 918609, Chenopodium bonus-henricus, 917603, Silene vulgaris, 915603

Other axiophytes: Conopodium majus, Koeleria macrantha, Ranunculus aquatilis, Thymus polytrichus

Former rare or scarce species: *Dianthus deltoides*, 9160, 1900, C Bailey, rocks on the banks of the Eye Water between Ayton and East Reston, *Filago vulgaris*, 9160, 1900, C Bailey, hedgebank on the road from Ayton to Victoria Jubilee Bridge, 9160, 1900, C Bailey, banks of the Eye Water between Ayton and East Reston, *Hypericum humifusum*, 9160, 1829, Dr G Johnston, Eye above Ayton, *Ranunculus circinatus*, 9160, 1900, C Bailey

2. Whitfield Wood, Ale Water, 9063, 9064, 9163, Habitat fragmentary

Wet woodland, burnside, heathy grassland

Other axiophytes: Ajuga reptans, Allium ursinum, Anemone nemorosa, Brachypodium sylvaticum, Carex flacca, Conopodium majus, Dactylorhiza fuchsii, Galium odoratum, Geum rivale, Hyacinthoides nonscripta, Hypericum hirsutum, Leontodon hispidus, Linum catharticum, Mercurialis perennis, Phyllitis scolopendrium, Polystichum aculeatum, Rhinanthus minor, Stellaria holostea, Trifolium medium, Valeriana officinalis

Intrusive neophytes: Crocosmia x crocosmiiflora, Doronicum pardalianches, Hyacinthoides x massartiana, Rhododendron ponticum

Former rare or scarce species: *Clinopodium vulgare*, 9163, 1874, Dr C Stuart, *Corallorhiza trifida*, 9063, 1905, D S Fish, on the opposite side of the road from the original station, 9163, 1866, W Shaw, in a wood on the roadside between Alemill and Whitfield, *Goodyera repens*, 9063, 1891, Dr P W Maclagan, *Listera ovata*, 9163, 1931, A A Falconer, *Pyrola minor*, 9063, 1891, Dr P W Maclagan, *Sanguisorba officinalis*, 9163, 1871, W Shaw, *Thalictrum minus*, 9163, 1836, A A Carr, *Viola tricolor subsp. tricolor*, 906637, 1994, MEB

3. Coldingham, east section, Coldingham Law, 9065, 9066, Habitat fragmentary Ruderal, rocky knowe

S	Rare or scarce species	Popul ⁿ	GR-NT	10m	Date	Rec ^{der}	Comment
	Aethusa cynapium	Small	903658	94	2010	MEB	By lane
		Small	904658	24	2010	MEB	By lane
	[Artemisia absinthium]	5 cells	907657		2010	MEB	Coldingham Law, on rock outcrop
							and in quite thick grass nearby
	Epilobium roseum		903658	39	2010	MEB	Bank of burn
			903661	70	2010	MEB	
	Fumaria officinalis		907656		1994	MEB	Garden
	subsp. wirtgenii						
	Geranium pusillum	One	907657	23	2010	MEB	Coldingham Law, rock outcrop
	Hordeum murinum		902659	70	2010	MEB	
	[Malva moschata]		905657	19	2010	MEB	Pathside, introduction

		[Scabiosa columbaria]	904660	09	2010	MEB	Coldingham Priory, sown
--	--	-----------------------	--------	----	------	-----	-------------------------

Other axiophytes: Mercurialis perennis, Thymus polytrichus

Intrusive neophytes: Allium paradoxum, Buddleja davidii, Centranthus ruber, Symphoricarpos albus

Former rare or scarce species: *Coronopus squamatus*, 9065, 1853, Dr G Johnston, waste grounds about, *Epipactis helleborine*, 9065, 1916, A H Evans, *Malva neglecta*, 9065, 1942, Miss E Logan Home, *Rubus caesius*, 9065, 1895, J Hardy, in hedge by lane to Coldingham Law, *Sambucus ebulus*, 9065, 1831, Rev A Baird, *Spergularia rubra*, 9066, 1956, Miss H M Brown

4. Millar's Moss, 9067, 9068, Habitat moderately good ♥

Grassland on rocky knowes, reservoir

S	Rare or scarce species	Popul ⁿ	GR-NT	10m	Date	Rec ^{der}	Comment
	Cerastium arvense		901680	70	2010	MEB	
			902679	49, 79	2010	MEB	
			902680	90	2010	MEB	
			902682	85	2010	MEB	
		4 cells	903682		2010	MEB	
			903683	70	2010	MEB	
		Large	904679		1994	MEB	
		Small	904683	64	2010	MEB	
	Filago minima	Small	905682	47	2010	MEB	Just above rocks
	Geranium pusillum		902681	39	2010	MEB	
	Potamogeton filiformis		903681	84, 96	2010	MEB	
			905681	64,	2010	MEB	Near outflow
				82, 87			
	Ranunculus peltatus		902684	77	2010	MEB	
	Rorippa nasturtium- aquaticum		905682		1994	MEB	

Selected axiophytes: *Stellaria pallida*, 901688, 902685, 903683, 903684, 903685, 904683, 904684, 905684, *Zannichellia palustris*, 9068

Other axiophytes: Aira caryophyllea, Conopodium majus, Iris pseudacorus, Vulpia bromoides

Former rare or scarce species: *Cerastium semidecandrum*, Small, 903682, 1983, MEB, sandy knowe, *Filago minima*, Four, 903682, 1983, MEB, sandy knowe, *Filago vulgaris*, three, 903682, 1983, MEB, sandy knowe, *Gymnadenia conopsea*, 9068, 1910, Rev J J M L Aiken, Westerside and Northfield, boundary wall between, *Littorella uniflora*, 904681, 1994, MEB, 905682, 1981, MEB, *Montia fontana subsp. chondrosperma*, 904687, 1954, P S Green, *Potentilla anglica*, 9067, 1829, Dr G Johnston, Coldingham, heath one mile north of Coldingham (as requiring confirmation), *Ranunculus baudotii*, 903682, 1954, P S Green, *Scleranthus annuus*, 903682, 1983, MEB, *Sherardia arvensis*, small colony, 903682, 1983, MEB, sandy knowe, *Trifolium striatum*, large colony, 903682, 1983, MEB, sandy knowe, *Vicia orobus*, 9067, 1895, J Hardy, Blackpots farm, Coldingham, *Vicia sativa subsp. segetalis*, 9068, 1910, Rev J J M L Aiken

5. Feuarsmoor, Mileknowe and Drill Plantations, Longueville, 9062, 9063, 9162, 9163, Habitat fragmentary

Woodland on former moorland

S	Rare or scarce species	Popul ⁿ	GR-NT	10m	Date	Rec ^{der}	Comment
	Mentha arvensis		911631	18	2010	MEB	Damp area in ride
	Rorippa nasturtium-		910627	03	2010	MEB	Runnel below pond
	aquaticum						

Selected axiophytes: Equisetum sylvaticum, 906632

Other axiophytes: Achillea ptarmica, Carex disticha, Carex flacca, Geum rivale, Rhinanthus minor, Trifolium medium

6. Coldingham Bay, 9166, Habitat good ♥♥

Sandy beach, dunes, cliffs

	Rare or scarce species	Popul ⁿ	GR-NT	10m	Date	Rec ^{der}	Comment
	Allium vineale	Small	918662	05	2007	· · ·	Crowther, small clump 8m up cliff
						ENHS	face
	Ammophila arenaria	Modest	917664		2010	JM,	Muscott, Sumner, and more widely
						BEHS	
	Atriplex laciniata	One	919662	75	2010	MEB	In boulders
			919663		2006	JM,	Muscot
						ENHS	
	Cakile maritima	23	916664		2008	MEB,	Edge of marram
						PFB	
		12	916665		2008	MEB,	Edge of marram
						PFB	
		39	916666		2008	MEB,	Edge of beach
						PFB	
		Five	917664	24, 25	2008	MEB,	Edge of marram
_						PFB	
_		One	918663		2006		Blane
	Carex arenaria	3 cells	916664			MEB	
		Modest	917664	17, 37		MEB	Sand dunes
		Modest	918664	53		MEB	Colony on rocks above sea
	Carex distans	Modest	918663	19		MEB	
		Modest	919663	08		MEB	Colony on rocks above sea
	Carex extensa		9166		2006		Muscott
						ENHS	
	[Echium vulgare]		9166		2006		Muscott, sown near car park
_						ENHS	
	Elytrigia juncea		916665		1999		Dargie
	[Geranium lucidum]		915665	10		MEB	By wall, introduction
	Geranium sanguineum	Small	916664	95		MEB	
		Modest	917664	06		MEB	
	Gymnadenia conopsea	Two	918662	93	2010	DGL	
	subsp. borealis						
	Honckenya peploides	Modest	919663	09		MEB	
_	Hordeum murinum	Modest	915665	33		MEB	
_			915665	74		MEB	Pathside
			917667	27		MEB	Pathside
			918668	04		MEB	Pathside
			919669	77		MEB	Pathside
	Juncus gerardii		919662	55		MEB	
	Leymus arenarius		917664	70	2010		Muscott, Sumner
_						BEHS	
	Listera ovata	4 cells,	918663		2010	DGL	
		350					
			918664	60		DGL	
	Puccinellia maritima		9166		2006		Muscott
						ENHS	
	Rorippa nasturtium-		9166		1994	MEB	

aquaticum						
[Rosa pimpinellifolia]		915664	20	2010	MEB	Planted in new hedge
Spergularia media		9166		2006	JM,	Muscott
					ENHS	
Thalictrum minus	Modest	916664	60, 69	2010	MEB	
	Modest	916665	41	2010	MEB	
	Modest	917664	21, 30	2010	MEB	
Triglochin maritimum		9166		1994	MEB	

Selected axiophytes: Agrimonia eupatoria, 915663, Anthyllis vulneraria, 9166, Carex otrubae, 918663, Helianthemum nummularium, 917663, 918663, 918664, Knautia arvensis, 915663, Orchis mascula, 918664, Primula veris, 916664, 916665, 917663, 917664, 918662, 918663, 918664, Silene vulgaris, 9166, Stellaria pallida, 915666

Other axiophytes: Achillea ptarmica, Allium ursinum, Anemone nemorosa, Armeria maritima, Brachypodium sylvaticum, Briza media, Bromopsis ramosa, Carex caryophyllea, Carex disticha, Carex flacca, Cochlearia officinalis, Crepis paludosa, Dactylorhiza fuchsii, Dactylorhiza purpurella, Eupatorium cannabinum, Helictotrichon pratense, Koeleria macrantha, Leontodon hispidus, Linum catharticum, Lychnis flos-cuculi, Mercurialis perennis, Ononis repens, Phyllitis scolopendrium, Ranunculus bulbosus, Silene uniflora, Thymus polytrichus, Triglochin palustre

Intrusive neophytes: Allium paradoxum, Buddleja davidii, Doronicum pardalianches, Fallopia japonica, Heracleum mantegazzianum, Hippophae rhamnoides, Hyacinthoides x massartiana, Rosa rugosa

Former rare or scarce species: *Astragalus danicus*, Modest, 918663, 1996, R Singleton, Homeli Knowe, *Atriplex x taschereaui*, 917665, 1977, MEB, *Botrychium lunaria*, 917664, 1968, Mrs E O Pate, *Centaurium erythraea*, 9166, 1886, Rev G Macfarlane, *Cynoglossum officinale*, 9166, 1834, Dr G Johnston, *Daucus carota subsp. carota*, 9166, 1977, MEB, *Erodium cicutarium*, 9166, 1944, Miss E Logan Home, *Glaux maritima*, 9166, 1942, Miss E Logan Home, *Salsola kali subsp. kali*, 9166, 1836, A A Carr, *Stellaria neglecta*, 9166, 1956, Miss E P Beattie, *Trifolium arvense*, 9166, 1956, Miss H M Brown

7. St Abbs Village, Northfield, 9167, 9168, 9266, 9267, Habitat moderately good in part ♥

Harbour, cliffs, pond, ruderal

S	Rare or scarce species	Popul ⁿ	GR-NT	10m	Date	Rec ^{der}	Comment
	Ammophila arenaria		9167		1994	MEB	
	[Artemisia absinthium]	Modest	920672	05	2010	MEB	Crag at rear of yard
	Atriplex laciniata		920675		1994	MEB	
	Cerastium semidecandrum		913676		1993	MEB	Northfield, bank by road
	Daucus carota subsp. carota	Ten	920669	55	2005	MEB	Sandy grassland at foot of cliff
	Epilobium roseum		920672	48	2010	MEB	Foot of wall
	Geranium pusillum	One	912677	98	2010	MEB	Northfield, bank by road
			916675		2005	LWG	Northfield
	Honckenya peploides		9167		1994	JM, ML	Murray, Little
	Hordeum murinum		915675		2006	MEB	Starney path
			918673	77	2010	MEB	
			919672	42	2010	MEB	
			919673	15	2010	MEB	
			920670	21, 49	2010	MEB	
	Leymus arenarius		9167		1994	JM, ML	Murray, Little
	Malva neglecta		919671	39	2010	MEB	Native or naturlaised
	[Rosa pimpinellifolia]		9167		1994	JM, ML	Murray, Little, planted

Sagina apetala subsp. apetala		913676		1993	MEB	Northfield, bank by road
Trifolium arvense		919672	68	2010	MEB	Top of brick wall
		919673	42	2010	MEB	Rock in harbour car park
	Large	920669	45, 56	2005	MEB	On cliff ledge
	3 cells	920670		2005	MEB	Cliff ledge
	Small	920674		1994	MEB	Harbour
Trifolium striatum	Six	912677	88, 98	2010	MEB	Bank by road
	Small	912678	26	2006	MEB	St Abbs Head, road to, bank
Veronica polita		920671	30	2010	MEB	Pathside

Selected axiophytes: Anthyllis vulneraria, 920669, [Populus tremula], 916676, planted, Rosa rubiginosa, 9167

Other axiophytes: Armeria maritima, Brachypodium sylvaticum, Cochlearia officinalis, Eupatorium cannabinum, Koeleria macrantha, Ononis repens, Phyllitis scolopendrium, Silene uniflora, Thymus polytrichus, Vulpia bromoides

Intrusive neophytes: Centranthus ruber, Crocosmia x crocosmiiflora, Hippophae rhamnoides, Hyacinthoides x massartiana, Impatiens glandulifera, Sedum album, Symphoricarpos albus

Former rare or scarce species: Antennaria dioica, 9167, 1896, R H Dunn, Astragalus danicus, 920670, 1973, MEB, Carex arenaria, 920670, 1973, MEB, Carex distans, 920670, 1977, MEB, Cerastium arvense, 9167, 1886, Rev G Macfarlane, Dianthus deltoides, 9167, 1896, R H Dunn, Erodium cicutarium, 9167, 1896, R H Dunn, Glaux maritima, 9167, 1896, R H Dunn, Gymnadenia conopsea, 9167, 1834, Dr G Johnston, [Hyoscyamus niger], 9167, 1853, Dr G Johnston, introduction, Littorella uniflora, 9167, 1834, Dr G Johnston, mill pond, Sparganium natans, 9167, 1833, R Dunlop

8. St Abbs Head NNR, Starney Bay, 9167, Habitat outstanding ♥♥♥♥♥

Cliff tops, sea braes

S	Rare or scarce species	Popul ⁿ	GR-NT	10m	Date	Rec ^{der}	Comment
*	Anthriscus caucalis	One	916676	34	2006	MEB	At reserve entrance, casual from
							arable adjacent
*	Astragalus danicus	7 cells	916679		2008	MEB	
*	Centaurium erythraea	5 cells	916677		2006	MEB	
*	Sagina apetala subsp.	Large	916677		1993	MEB	On ant hills
	apetala						
*	Trifolium arvense	Large	916678	79	2005	MEB	On cliffs
*		Large	917679	03, 39	2005	MEB	On cliffs

Selected axiophytes: Agrimonia eupatoria, 915677, 916676, 916677, Anthyllis vulneraria, 916676, Carduus tenuiflorus, 916675, Helianthemum nummularium, 916676, 916677, Ligusticum scoticum, 916677, Orchis mascula, 916677, 917676, Primula veris, 916677, 917676

Other axiophytes: Aira caryophyllea, Armeria maritima, Brachypodium sylvaticum, Carex flacca, Cochlearia officinalis, Conopodium majus, Dactylorhiza fuchsii, Helictotrichon pratense, Iris pseudacorus, Koeleria macrantha, Leontodon hispidus, Linum catharticum, Ononis repens, Silene uniflora, Stellaria holostea, Thymus polytrichus

Intrusive neophytes: Hyacinthoides x massartiana, small colony, Sedum album, large colony

Former rare or scarce species: Atriplex laciniata, 916677, 1977, MEB, Starney Bay, Vicia lathyroides, 916677, 1977, MEB

9. St Abbs Head NNR, St Abbs Head, 9168, 9169, Habitat outstanding **VVVV** Grassland on rocky knowes, cliff tops, cliffs, gullies, reservoir on site of former mire

S	Rare or scarce species	Popul ⁿ	GR-NT	10m	Date	Rec ^{der}	Comment
*	Astragalus danicus		910689	57	2006	MEB	
*		5 cells	910692		2004	MEB	
*		3 cells	910693		2004	MEB	
*			911688	88	2006	MEB	
*		3 cells	911691		2004	MEB	
*		7 cells	911692		2004	MEB	
*		4 cells	911693		2004	MEB	
*		7 cells	912690		2004	MEB	
*		9 cells	912691		2004	MEB	
*		6 cells	912692		2004	MEB	
*		9 cells	913688		2004	MEB	
*		6 cells	913689		2004	MEB	
*			913690	70, 80	2004	MEB	
*		6 cells	913691		2004	MEB	
*			913693		2006	LWG	
*			914685	69	2006	MEB	
*		4 cells	914689		2004	MEB	
*		13 cells	914690		2004	MEB	
*		6 cells	914691		2004	MEB	
*		Two	915686	46, 64	2006	MEB	
*		3 cells	915687		2004	MEB	
*		6 cells	915688		2004	MEB	
*		15 cells	915689		2004	MEB	
*			915690	01, 20	2004	MEB	
*		11 cells	916686		2004	MEB	
*		10 cells	916687		2004	MEB	
*		3 cells	916688		2004	MEB	
*		3 cells	917680		2004	MEB	
*			917684	85, 87	2004	MEB	
*		12 cells	917686		2004	MEB	
*		3 cells	918681		2004	MEB	
*			918682	89	2006	MEB	
*			918683	99	2004	MEB	
*		5 cells	918684		2004	MEB	
*		4 cells	919681		2004	MEB	
*		3 cells	919682		2004	MEB	
*		4 cells	919683		2004	MEB	
*			919684	00, 11	2004	MEB	
*	Catapodium marinum	Two	915693		2006	KJR	Rideout, seaward end of Eelicar Rocks
*		Small	918687		2006	KJR	Rideout, Waimie Carr, small colony at end of promentory
*	Catapodium rigidum	3 cells	910690		2006	MEB, PFB	Just above Lighthouse road
*		Three	913686	93	2006	MEB, PFB	Mire Loch, by
*		Large	914686	20	2006	MEB, PFB	Mire Loch, on rock outcrop by
*	Cochlearia officinalis subsp. scotica	Six	917685		2007	MFG	Godfrey, in soil-filled cracks in rocks at head of shingle beach
*	[Convolvulus arvensis]	Large	913690	15	2006	MEB	By former Lighthouse garden
-		Large	713090	15	2000		by torner Eighthouse garden

*	Equisetum x litorale		911686		1996	MEB	Mire Loch, by
*		Modest	918683	62		MEB	Wuddy Heugh, flush near
*	Filago vulgaris	110000	9168		1991	Anon	St Abbs Head Rangers, Mire Loch,
							east side
*			912689		1985	SRW	Warman, Mire Loch, near foot
*	Gymnadenia conopsea	Six	919683			KJR,	Rideout, Leyshon, Wuddy Heugh
						OL	
*	Minuartia verna	Two	910690	24	2006	MEB,	One by road, one on rock near
						PFB	
*		Six	911691	35	2002	MEB	
*		80	911692	95	2002	MEB	
*		50	915686		2002	MEB	
*	Myosotis ramosissima	Small	913686	83, 92	2006	MEB	
*		Small	914685	38	2006	MEB	
*			914686	02	2006	MEB	
*			914686	20, 30	2006	MEB	
*		Modest	915685	77, 79	2006	MEB	
*		14 cells	915686		2007	MEB	
*		Large	915687	11, 21	2006	MEB	
*			916685	05	2006	MEB	
*	Rorippa nasturtium-		910689		1992	CDP,	Preston, Hollingsworth
	aquaticum					PH	
*			913687		1994	MEB	
*			917684	66	2006	MEB	
*	Sagina apetala subsp.		914686	02	2006	MEB	
	apetala						
*	Sagina subulata	177	911691		2002	MEB	Bare, peaty patch on knowe
*		20	911691	15	2006	MEB,	On steep rather bare earthy bank
						PFB	
*		15	912692	12	2002	MEB	At roadside
*		Seven	912692	01	2006	MEB,	On hard verge by road
						PFB	
*		Two	913691	76		MEB	On path
*	Sedum rosea	Small	911692	87	2009	MEB,	Half way up cliff below 'Minuartia
						BSBI	mound'
*		Large	912692	56		MEB	Middle of cliff
*			912693		1986		MacDonald
						MacD	
*		Modest	913692			MEB	Middle of cliff
*			913693			MEB	Recent survey inadequate
*			914692			MEB	Recent survey inadequate
*	Sherardia arvensis	Two	915686	53		MEB	
*	Spergularia media		918687			RRE	Elliot, foot of rocks
*	Torilis nodosa	23	914686	30		JMcI	McIntosh and BSBI party
*		Small	915686	64, 65		MEB	
*	Trifolium arvense		915693		1995		Leyshon, undercliff by Eelicar Rock
*		Ten	916686			MEB	Kirk Hill
*		Large	917680	45		MEB	Plentiful on cliffs
*	Trifolium striatum	Six	913686	74, 91	2006	MEB,	
		 				PFB	
*		4 cells	914686	03	2006	MEB,	
						PFB	
*		One	915686	45		MEB	
*	Viola canina	Ten	911691	56		MEB	
*			912691		2000	MEB	

Charophytes: Chara globularis/virgata agg., 911686, 1996, J J Day, Mire Loch, recorded as C. virgata

Selected axiophytes: Anagallis arvensis, 915686, Anthyllis vulneraria, 910690, 911686, 914685, Berula erecta, 911686, Carduus tenuiflorus, 911686, 911688, 915686, 917684, 917685, 917686, Carex otrubae, 917685, Hydrocotyle vulgaris, 910689, 911686, Ligusticum scoticum, 916687, 916688, Orchis mascula, 912692, Primula veris, 911692, 914691, Saxifraga granulata, 913686, 914685, 914686, Zannichellia palustris, 911686

Other axiophytes: Achillea ptarmica, Aira caryophyllea, Armeria maritima, Brachypodium sylvaticum, Briza media, Carex caryophyllea, Carex disticha, Carex flacca, Carex viridula subsp. brachyrrhyncha, Cochlearia officinalis, Conopodium majus, Dactylorhiza maculata, Dactylorhiza purpurella, Eupatorium cannabinum, Helictotrichon pratense, Iris pseudacorus, Koeleria macrantha, Lychnis flos-cuculi, Ononis repens, Ranunculus bulbosus, Silene uniflora, Thymus polytrichus, Triglochin palustre, Vulpia bromoides

Intrusive neophytes: *Hippophae rhamnoides*, small patch, *Hyacinthoides x massartiana*, *Rosa rugosa*, modest thicket, *Sedum album*, large colony

Former rare or scarce species: *Apium inundatum*, 9168, 1896, R H Dunn, *Arabis hirsuta*, 915686, 1981, S R Warman, *Baldellia ranunculoides*, 9168, 1829, Rev A Baird, in a ditch at the foot of St Abbs Head, 9168, 1896, R H Dunn, *Carex arenaria*, 916685, 1977, MEB, East Hurker, plentiful, 917684, 1986, A Macdonald, *Carex distans*, 914691, 1986, A Macdonald, south of Lighthouse, in two seepages, *Hordeum murinum*, 9168, 1977, MEB, Mire Loch, near, *Lemna trisulca*, 9168, 1977, MEB, *Malva neglecta*, 9168, 1963, DGL, *Potamogeton filiformis*, 9168, 1896, R H Dunn, *Potamogeton pusillus*, 9168, 1969, AGL, *Spergularia media*, 918680, 57, 1977, MEB, low cliff, *Vicia lathyroides*, 914686, 1983, MEB, Kirk Hill

10. St Abbs Head NNR, Petticowick, 9068, 9069, Habitat outstanding VVVV

S	Rare or scarce species	Popul ⁿ	GR-NT	10m	Date	Rec ^{der}	Comment
*	Astragalus danicus	4 cells	907692		2004	MEB	
*			908690	38	2004	MEB	
*			908691	03, 05	2004	MEB	
*		13 cells	908692		2004	MEB	
*		5 cells	908693		2004	MEB	
*		4 cells	908694		2004	MEB	
*			909691	99	2004	MEB	
*		8 cells	909692		2004	MEB	
*	Cakile maritima		906690		1991	RRE	Elliot
*	Catabrosa aquatica		909689		1993	DP	Patterson, Mire Loch, path in reeds
*	Catapodium marinum	15	907690	99	2006	MEB	Unstable bank
*		One	908690	09	2006	MEB	Unstable bank
*	Catapodium rigidum	Small	909690	17	2006	MEB, PFB	Lighthouse road, by passing place
*	Equisetum x litorale		908689	63, 74	2006	MEB	Runnel
*	-		908690	01, 51	2006	MEB, PFB	Into quite dry grassland
*		Modest	909689	06	2006	MEB, PFB	
*		Modest	909690	04, 10	2006	MEB, PFB	
*	Juncus ambiguus	3 cells	907690		2006	MEB, PFB	Foot of slope
*	Minuartia verna	750	908691		2002	MEB	
*		370	909690		2002	MEB	
*	Puccinellia distans	One	907690	99	2006	MEB,	Plant at back of beach with prostrate
	subsp. borealis					PFB	stem

Grassland on rocky knowes, cliffs, rocky beach

*	Rorippa nasturtium- aquaticum		909690	10	2006	MEB	
*	Sagina apetala subsp. apetala	Four	908690	78	2006	MEB, PFB	
*		Two	909690	27	2006	MEB, PFB	Passing place
*	Viola canina	Six	909691	14	2007	MEB	Head of gully

Selected axiophytes: Anagallis arvensis, 909690, Anthyllis vulneraria, 909691, Berula erecta, 909689, Carduus tenuiflorus, 909690, Carex otrubae, 907690, 907691, Hydrocotyle vulgaris, 909689, 909690, Orchis mascula, 907690, 908691, 908692, Saxifraga granulata, 908691, 909691, Stellaria pallida, 908691, 908692

Other axiophytes: Achillea ptarmica, Aira caryophyllea, Armeria maritima, Brachypodium sylvaticum, Carex caryophyllea, Carex flacca, Cochlearia officinalis, Conopodium majus, Dactylorhiza purpurella, Eupatorium cannabinum, Koeleria macrantha, Linum catharticum, Lychnis flos-cuculi, Ranunculus bulbosus, Silene uniflora, Thymus polytrichus, Triglochin palustre, Vulpia bromoides

Former rare or scarce species: *Hypericum humifusum*, 9069, 1896, R H Dunn, *Trifolium striatum*, Small, 909692, 1983, MEB, steep grassy slope, *Vicia lathyroides*, small colony, 909691, 1977, MEB, slope

11. West in Thirle, Broadhaven Bay, 9068, 9069, Habitat good in part ♥♥ Cliffs, gullies

S	Rare or scarce species	Popul ⁿ	GR-NT	10m	Date	Rec ^{der}	Comment
*	Puccinellia distans	Small	906690	44	2006	MEB	Few high on ledge of stac, 5m
	subsp. borealis						altitude
*	Sedum rosea		900689		1986	A	MacDonald
						MacD	
*			905689	58	2006	MEB	
*		Small	907690	04	2006	MEB	
*	Seriphidium maritimum	3x3m	906690	35, 44	2002	MEB	Plus few on stac above
*	Thalictrum minus		903690		1981	MEB	

Selected axiophytes: Orchis mascula, 906690, Stellaria pallida, 905690

Other axiophytes: Brachypodium sylvaticum, Eupatorium cannabinum, Hyacinthoides non-scripta

Former rare or scarce species: Coeloglossum viride, 9068, 1895, J Hardy, sea banks above West-in-Thirle

12. Ayton, Ayton Castle, Eye Water, 9260, 9261, 9361, Habitat moderately good in part♥

Ruderal, dean woodland, grassland

Selected axiophytes: *Campanula latifolia*, 930612, *Chrysosplenium alternifolium*, 936615, 936616, *Elymus caninus*, 936616, *Knautia arvensis*, 929604

Other axiophytes: Allium ursinum, Cardamine amara, Eupatorium cannabinum, Mercurialis perennis

Intrusive neophytes: Allium paradoxum, Doronicum pardalianches, Fallopia japonica, Hyacinthoides x massartiana, Rhododendron ponticum, Symphoricarpos albus

Former rare or scarce species: *Carex remota*, 9261, 1893, T Renton, *Cerastium arvense*, 9260, 1893, T Renton, *Coeloglossum viride*, 9261, 1866, J Hardy, a marshy field near Ayton, [*Convolvulus arvensis*], 9260, 1836, A A Carr, *Dianthus deltoides*, 9261, 1900, C Bailey, in the shade of rocks on the path above the river,

Ayton, along the banks of the Eye Water, *Fumaria capreolata*, 9260, 1878, Cmdr F M Norman, *Lactuca virosa*, 9260, 1829, Dr G Johnston, near the six mile stone [to Berwick], [*Malva moschata*], 9261, 1893, J Anderson, introduction, *Pyrola minor*, 9361, 1893, W Shaw, in most of the woods, *Sparganium natans*, 9260, 1871, W Shaw, Eye, *Trifolium striatum*, 9261, 1893, W Shaw, *Valerianella locusta*, 9261, 1834, A A Carr, Eye below Ayton Bridge, *Viola tricolor*, 9260, 1900, C Bailey, Berrybank, Ayton

13. Linthill, Ale Water near, Little Dean, 9162, 9262, 9263, Habitat moderately good in part ♥

Dean woodland, rock outcrops

Selected axiophytes: Agrimonia eupatoria, 922627, Elymus caninus, 916633, Orchis mascula, 927627, Saxifraga granulata, 923626

Other axiophytes: Adoxa moschatellina, Allium ursinum, Anemone nemorosa, Brachypodium sylvaticum, Bromopsis ramosa, Cardamine amara, Conopodium majus, Festuca gigantea, Hyacinthoides non-scripta, Hypericum hirsutum, Mercurialis perennis, Phyllitis scolopendrium, Polystichum aculeatum, Quercus petraea, Sanicula europaea, Stellaria holostea, Valeriana officinalis, Veronica montana

Intrusive neophytes: Allium paradoxum, Rhododendron ponticum

Former rare or scarce species: *Dianthus deltoides*, 9262, 1836, A A Carr, banks of Ale Water, *Neottia nidus-avis*, 917625, 1985, R McBeath, under beech, fragment of woodland, *Valerianella locusta*, 9263, 1868, J Hardy, *Viola hirta*, 920632, 1978, MEB, 14, *Arabis hirsuta*, 9362, 1868, W Shaw, *Centaurium erythraea*, 9362, 1868, J Hardy, *Clinopodium vulgare*, 9362, 1871, T Renton, *Crepis mollis*, 9362, 1893, Dr P W Maclagan, *Euonymus europaeus*, 9362, 1893, Dr F Douglas, *Myosotis ramosissima*, 9362, 1893, W Shaw, banks of Eye and Ale, *Rosa pimpinellifolia*, 9362, 1868, J Hardy, *Rubus caesius*, 9362, 1868, J Hardy, *Sagina subulata*, 9362, 1836, A A Carr, banks of Ale Water, *Sanguisorba minor subsp. minor*, 9362, 1868, J Hardy, *Vicia lathyroides*, 9362, 1831, Dr G Johnston, on the precipitous and dry rocky banks

14. Old Linthill, Ale Water, Eye Water, 9362, 9462, Habitat good in part ♥♥

Dean woodland, basic rock outcrop

S	Rare or scarce species	Popul ⁿ	GR-NT	10m	Date	Rec ^{der}	Comment
	Allium vineale	Two	939626	52	2010	MEB	Rock ledge, var. compactum, often
							double headed
	Astragalus glycyphyllos	10	940626	13	2010	MEB	
		clumps					
	Echium vulgare		939626		1994	MEB	
	Galium mollugo	50x50cm	938625	95	2010	MEB	Bank above Eye Water
	Listera ovata	Three	938625	74, 98	2010	MEB	
		Modest	938626		1994	MEB	
	Thalictrum minus	10x5m	940626	13, 24	2010	MEB	
	Valerianella locusta	Modest	938626		1994	MEB,	
						PFB	

Selected axiophytes:, *Campanula latifolia*, 939629, *Elymus caninus*, 936620, 939625, *Rosa rubiginosa*, 9362, *Saxifraga granulata*, 937626, 938626, 940626, *Vicia sylvatica*, 9362

Other axiophytes: Ajuga reptans, Allium ursinum, Anemone nemorosa, Brachypodium sylvaticum, Bromopsis ramosa, Cardamine amara, Conopodium majus, Crepis paludosa, Festuca gigantea, Geum rivale, Hyacinthoides non-scripta, Hypericum hirsutum, Mercurialis perennis, Phyllitis scolopendrium, Polystichum aculeatum, Quercus petraea, Ranunculus bulbosus, Sanicula europaea, Stellaria holostea, Thymus polytrichus, Trifolium medium

Intrusive neophytes: Allium paradoxum, Doronicum pardalianches, Fallopia japonica, Heracleum mantegazzianum, Hyacinthoides x massartiana, Rhododendron ponticum, Symphoricarpos albus

15. Eyemouth, Eyemouth Fort, Hairy Ness, 9363, 9364, 9365, 9463, 9464, 9465, Habitat moderately good in part ♥

Harbour, sandy beach, cliff tops, sea braes, dean woodland, ruderal

5	Rare or scarce species	Popul ⁿ	GR-NT	10m	Date	Rec ^{der}	Comment
	Astragalus danicus		943648		1994	MEB	Eyemouth Fort, pathside
	Atriplex laciniata	Small	942645	75	2010	MEB	
			942646	46, 54	2010	MEB	Back of beach
		Large	942647	57	2010	MEB	
	Carex pendula	One	941633	09	2008	MEB	Netherbyres, Eye Water near, south
							bank, foot of rivulet
	Catapodium marinum	Large	944641	31	2010	MEB	Wall top
			946646		1994	MEB	
	[Centaurea cyanus]	One	938647	84	2010	MEB	Casual by gas store
		Large	944635		2004	MEB	Municipal flower bed, sown
	Centaurium erythraea	Large	938649		1994	MEB, BSBI	
	[Convolvulus arvensis]	Modest	934642	82	2010	MEB	Creeping out from garden
_	<u> </u>	Modest	942644	26		MEB	
		Large	942646	63		MEB	
		Modest	942647	57		MEB	Back of beach
	Coronopus squamatus	One	937647	72		MEB	Pathside
			939643	00, 56		MEB	Garden, 20 Northburn Road
			941648			MEB	
		Small	942644	25,	2010		Road edges and banking
				34, 36			
		Small	942645	16	2010	MEB	Banking
	[Echium vulgare]	Small	944635			MEB	Planted strip
	Elytrigia juncea		946646			MEB	
	Epilobium roseum	Small	944641	03		MEB	Lane
	Erodium cicutarium	One	948644	14		MEB	Eyemouth Industrial Estate
	Euphrasia tetraquetra	Large	938648	56		MEB,	Sea braes
						WFS	
			938649	22	2010	MEB	Cliff top
	Fumaria capreolata	One	942643	64		MEB	Foot of wall
	[Geranium lucidum]		944639	41		MEB	Pathside, introduction
	Glaux maritima		938650	90		MEB	Cliff top
			939650	01,		MEB	Cliff top
				11, 21			···F
	Honckenya peploides		9364	,	2010	MEB	
		Small	942645	83		MEB	By road
		Large	942646	55		MEB	Back of beach
			942646	71		MEB	Back of beach
		Small	942647	44		MEB	Foot of cliffs
_		Large	942647	32		MEB	Back of beach
	Hordeum murinum		9364			MEB,	
						BSBI	
			942642	84	2010	MEB	Yard
			942644	28		MEB	
			942645	11, 15		MEB	Pathside
	Juncus ambiguus		944640	, 10		MEB	Eye Water, mouth of
	Juncus gerardii		940650			MEB	Hairy Ness
	[Malva moschata]		942645	15		MEB	Banking, introduction
	Malva neglecta	Large	942644	37		MEB	Native or naturalised
	Myosotis ramosissima	Two	948644	14		MEB	Eyemouth Industrial Estate

Polystichum setiferum	One	942635	29	2008	MEB	Netherbyres, Eye Water near, north
						bank
Puccinellia distans	Small	940650	06	2010	MEB	Det. Dr T A Cope, in largely
subsp. borealis						vegetation-free amphitheatre on
						promentary with slight accumulation
						of sand and stones over bare rock
						where plants grow, 20m altitude
Puccinellia maritima		940650		1994	MEB	Hairy Ness
[Rosa pimpinellifolia]		938647	84	2010	MEB	Planted
		943637		2010	MEB	Planted
Sherardia arvensis	Two	948644	14	2001	MEB	Eyemouth Industrial Estate
Spergularia media		938650	90, 91	2010	MEB	
		939650	11,	2010	MEB	
			21, 95			
		940650	05,06	2010	MEB	By rock pools in amphitheatre on
						promentary
Triglochin maritimum		945640		1994	MEB	Eye Water, mouth of
Veronica polita	One	937647	62	2010	MEB	Pathside
[Viburnum opulus]		9464		1994	MEB	Planted
		943637	62	2010	MEB	Planted here and more widely

Selected axiophytes: Agrimonia eupatoria, 9364, Anthyllis vulneraria, 9364, 942647, Berula erecta, 939630, Carex otrubae, 943645, 946646, Helianthemum nummularium, 9464, Knautia arvensis, 945634, Lamium amplexicaule, 948644, Lamium confertum, 940641, 948644, Lamium hybridum, 948644, 949644, Saxifraga granulata, 939630, Solanum dulcamara, 944637, Stellaria pallida, 942645

Other axiophytes: Allium ursinum, Armeria maritima, Brachypodium sylvaticum, Carex flacca, Carex pulicaris, Cochlearia officinalis, Dactylorhiza purpurella, Helictotrichon pratense, Hyacinthoides nonscripta, Hypericum hirsutum, Koeleria macrantha, Leontodon hispidus, Linum catharticum, Mercurialis perennis, Ononis repens, Phyllitis scolopendrium, Polystichum aculeatum, Ranunculus bulbosus, Rhinanthus minor, Silene uniflora, Thymus polytrichus, Trifolium medium

Intrusive neophytes: Allium paradoxum, Buddleja davidii, Centranthus ruber, Crocosmia x crocosmiiflora, Fallopia japonica, Heracleum mantegazzianum, Hippophae rhamnoides, Hyacinthoides x massartiana, Rosa rugosa, Sedum album, Symphoricarpos albus

Former rare or scarce species: *Allium oleraceum*, 9463, 1831, Rev A Baird, in woods at Netherbyres, [*Artemisia absinthium*], 9464, 1836, A A Carr, introduction, [*Convolvulus arvensis*], 9463, 1893, W Shaw, Gunsgreen Hill, *Daucus carota subsp. carota*, 9464, 1942, Miss E Logan Home, *Glaux maritima*, 9464, 1836, Mr Duncan, sides of Eye near its mouth, [*Hyoscyamus niger*], 9464, 1834, G Henderson, introduction, *Hypericum humifusum*, 9463, 1829, Rev A Baird, Netherbyres, near, *Minuartia verna*, 9464, 1834, A A Carr, Eyemouth Fort, north of, *Neottia nidus-avis*, 9463, 1829, Rev A Baird, Netherbyres, [*Nuphar lutea*], 9463, 1853, Dr G Johnston, Netherbyres, pond at, *Potentilla tabernaemontani*, 9363, 1866, T Renton, Netherbyres Mill, *Thalictrum flavum*, 9463, 1829, Rev A Baird, Netherbyres, *Torilis nodosa*, 9463, 1893, W Shaw, 9464, 1871, W Shaw, waste places, *Trifolium arvense*, 9463, 1829, Rev A Baird, banks of Eye opposite Netherbyres, *Valerianella locusta*, 9463, 1853, Dr G Johnston, Eye near Netherbyres, 9464, 1942, Miss E Logan Home

16. Killiedraught Bay, 9364, 9465, Habitat fine ♥♥♥

Sea braes

S	Rare or scarce species	Popul ⁿ	GR-NT	10m	Date	Rec ^{der}	Comment
	Atriplex laciniata		935648		2000	MEB	
			936646		1994	MEB	
	Cakile maritima	One	936647	74	2010	MEB	
	Elytrigia juncea	Small	935647	83	2010	MEB	Back of beach
	Gymnadenia conopsea		935647		1994	MEB	
	Honckenya peploides	5 cells	935647		2010	MEB	
			936647		2010	MEB	
	Listera ovata	Fifteen	935646	89	2010	MEB	
		7 cells	935647		2010	MEB	

Selected axiophytes: *Carlina vulgaris*, 935647, *Orchis mascula*, 935647, 936647, 937648, *Polygala vulgaris*, 935646, *Primula veris*, 934648, 935646, 935647, 936647, *Saxifraga granulata*, 934648, 935646, 936647, *Vicia sylvatica*, 9364

Other axiophytes: Carex pulicaris, Hypericum hirsutum, Leontodon hispidus, Rhinanthus minor, Trifolium medium

Intrusive neophytes: Allium paradoxum, Buddleja davidii, Hyacinthoides x massartiana, Rosa rugosa, large thicket

17. Fleurs Dean, Linkim Kip, 9165, 9264, 9265, Habitat fine in part ♥♥♥

Dean with base-rich grassland and scrub, sea braes

S	Rare or scarce species	Popul ⁿ	GR-NT	10m	Date	Rec ^{der}	Comment
	Elytrigia juncea		931653		1994	MEB	Callercove Point
	Gymnadenia conopsea	One	923653	54	2010	MEB	
	Honckenya peploides	Large	923655	72	2010	MEB	
			924654	77	2010	MEB	
	Polypodium interjectum	Small	930652		1994	MEB	Linkim Kip

Selected axiophytes: Agrimonia eupatoria, 928652, Anthyllis vulneraria, 924654, Carlina vulgaris, 924654, Ligusticum scoticum, 928653, 931652, Orchis mascula, 923653, 924654, 925654, Pinguicula vulgaris, 923653, Primula veris, 923653, 923654, 924654, 924654, 925654, 926654, 927653, 928651, 928652, 929651, 929652, 930651, 931651, 932650, 932651, 932652, Vicia sylvatica, 924654, 928652, 929651, 930653, 931651, 932652

Other axiophytes: Anemone nemorosa, Brachypodium sylvaticum, Briza media, Bromopsis ramosa, Carex flacca, Carex pulicaris, Dactylorhiza fuchsii, Festuca gigantea, Geum rivale, Helictotrichon pratense, Hypericum hirsutum, Leontodon hispidus, Linum catharticum, Mercurialis perennis, Ononis repens, Phyllitis scolopendrium, Rhinanthus minor, Stellaria holostea, Thymus polytrichus

Intrusive neophytes: Allium paradoxum, Crocosmia x crocosmiiflora, Heracleum mantegazzianum

Former rare or scarce species: *Allium vineale*, 922654, 1960, Dr F H Perring, BSBI party led by, *Cynoglossum officinale*, 925655, 1956, G Grahame, Linkim, south of, *Gymnadenia conopsea subsp. densiflora*, 9265, 1960, AGL [*subsp.* not checked more recently], *Silaum silaus*, 9264, 1893, W Shaw, road to Coldingham, *Torilis nodosa*, 9264, 1871, W Shaw, Hallydown, waste places

18. Linkim Shore, Yellow Craig, 9265, 9266, 9365, Habitat fine in part ♥♥♥ Sandy beach and grassland, base-rich flushes, rocky foreshore

	Rare or scarce species	Popul ⁿ	GR-NT	10m		Rec ^{der}	Comment
	Atriplex littoralis		9266		2006	1 1	Muscott
						ENHS	
	Cakile maritima		9265		2006	1 1	Muscott
						ENHS	
	Carex distans		920662	27,	2010	MEB	
_				47,94			
_			920662	37		MEB	
_			921658	70		MEB	
			921659	82, 84		MEB	
			921660	56, 59		MEB	
		5 cells	921661			MEB	
			921661	41		MEB	
			921662	31		MEB	
	~		922659		2010	1	Muscott
	Carex extensa		920662	94		MEB	
_	~		921659	84		MEB	
_	Crambe maritima	One	921660	65		MEB	Not flowering 2010, flowered 2009
	Eleocharis		921658	50	2010	MEB	
	quinqueflora		001 (50	00.00	2010	1 (55	
_	Glaux maritima		921658	89, 98		MEB	
_			921658	97		DGL	
			921659	43,	2010	MEB	
_		4 11	001660	80, 96	2010) (ED	
_		4 cells	921660	07		MEB	
_	** 1 1 1 1	4 11	922658	07		MEB	
-	Honckenya peploides	4 cells	921657	1.4		MEB	
_	7 7	Large	929652	14		MEB	
+	Juncus gerardii		920662	76, 94		MEB	
+			921658	98		MEB	
_			921659	80,96		MEB	
+			921660	59		MEB	
+			921661	56		MEB	
+			921662	32		MEB	
_			922658	07		MEB	
+	x •		922659	60	2010		Muscott
	Leymus arenarius		921656		2007		Crowther
+	Muogotia namogiagima	Two	022655	95	2010	ENHS	
-	Myosotis ramosissima		922655	93		MEB MEB	On ont hills
+	Puccinellia maritima	Two	923655	04			On ant hills
-	Puccinellia maritima Puccinellia maritima	Small	921662 922659		2010	MEB	Muscott
-	Spergularia maritima	Sman	922639	89		MEB	Muscou
+	spergularia media			09			
+			921662			MEB	Mussott
+	Trialachin maritim		922659	80.06	2010		Muscott
+	Triglochin maritimum		921659	80,96		MEB	
+			921660	58		MEB	
+			921662	07		MEB	
+			922658	07		MEB	Magaatt
	Valerianella locusta	One	922659 922655	53	2010 2007		Muscott Crowther
		1 100	1017655		- // W V /		

Valerianella locusta	923655	05	2001	MEB	
Vicia lathyroides	9265		1994	MEB	

Selected axiophytes: Anthyllis vulneraria, 9266, Carex otrubae, 920662, 921658, 921659, 921661, 921662, 922659, Ceratocapnos claviculata, 921661, Helianthemum nummularium, 921660, Ligusticum scoticum, 921663, Parnassia palustris, 920662, Pinguicula vulgaris, 920663, 921658, 921663, Saxifraga granulata, 922655, 923655, Stellaria pallida, 923655

Other axiophytes: Armeria maritima, Brachypodium sylvaticum, Briza media, Carex flacca, Carex pulicaris, Carex viridula subsp. brachyrrhyncha, Cochlearia officinalis, Crepis paludosa, Dactylorhiza fuchsii, Dactylorhiza purpurella, Eupatorium cannabinum, Helictotrichon pratense, Hyacinthoides non-scripta, Hypericum hirsutum, Iris pseudacorus, Koeleria macrantha, Leontodon hispidus, Lychnis flos-cuculi, Mercurialis perennis, Ononis repens, Ranunculus bulbosus, Rhinanthus minor, Silene uniflora, Stellaria holostea, Thymus polytrichus, Triglochin palustre

Intrusive neophytes: Doronicum pardalianches

Former rare or scarce species: *Astragalus danicus*, 9265, 1956, AGL, *Carex arenaria*, 9265, 1956, AGL, *Carex pendula*, 9266, 1910, Rev J J M L Aiken, Milldown, marshy headland, *Daucus carota subsp. carota*, 9265, 1922, Rev J J M L Aiken, *Elytrigia juncea*, 923656, 1981, MEB, *Glaucium flavum*, 9265, 1963, DGL, 921663, 1949, G Grahame, Yellow Craig

19. Chester Hill, 9560, Habitat good in part ♥♥

Base-rich crumbling cliffs, grassland

S	Rare or scarce species	Popul ⁿ	GR-NT	10m	Date	Rec ^{der}	Comment
	Arabis hirsuta	16	952602	86, 92	2010	MEB	Crumbling rock face
		Five	953601	39, 58	2010	MEB	Crumbling rock face
		One	953602	11	2010	MEB	Crumbling rock face

Selected axiophytes: Orchis mascula, 952602, 953601, 953602, Primula veris, 952602, 953601, 953602, Saxifraga granulata, 952602, 953601, 953602, 954601, Vicia sylvatica, 952602, 953601, 953602, Viola lutea, 952602

Other axiophytes: Aira caryophyllea, Carex caryophyllea, Carex flacca, Conopodium majus, Koeleria macrantha, Leontodon hispidus, Linum catharticum, Ranunculus bulbosus, Thymus polytrichus

20. Burnmouth, south, 9560, 9660, Habitat good in part VV

Cliffs, sea braes, ruderal

S	Rare or scarce species	Popul ⁿ	GR-NT	10m	Date	Rec ^{der}	Comment
	[Artemisia absinthium]		958608		1998	RMcB	McBeath
	Atriplex laciniata		958609	32	2010	MEB	
	Coronopus squamatus		957609	85	2004	MEB, PFB	Burnmouth Harbour
	Fumaria purpurea	Small	955609	26	2010	MEB	Foot of wall near railway
	Hypericum x desetangsii		961602	65, 91	2010	MEB	Laneside
*	Listera ovata	Two	957609		2005	JTM, AM	Mercer
	Rubus caesius		957609	76, 94	2004	MEB, PFB	
		Large	961605	42	2004	MEB, PFB	
*	Viola canina	One	956609	84	2010	MEB	

Selected axiophytes: Anthyllis vulneraria, 9560, Equisetum telmateia, 9660, 959606, 960605, 961605, Silene vulgaris, 9560, Vicia sylvatica, 958609, 964605

Other axiophytes: Brachypodium sylvaticum, Cochlearia officinalis, Eupatorium cannabinum, Hyacinthoides non-scripta, Hypericum hirsutum, Leontodon hispidus, Ononis repens, Origanum vulgare, Stellaria holostea

Intrusive neophytes: Buddleja davidii, Centranthus ruber

Former rare or scarce species: *Cakile maritima*, 9660, 1979, MEB, *Fumaria densiflora*, Modest, 962602, 1979, N F Stewart, Railway line, *Lactuca virosa*, 9560, 1853, Dr G Johnston, *Schoenus nigricans*, 9660, 1853, Dr G Johnston, Ross, ravine above, *Trifolium arvense*, 9660, 1979, MEB, *Viola hirta*, 9660, 1829, Dr G Johnston, Ross, ravine above

21. Burnmouth, north, 9561, Habitat excellent in part ♥♥♥♥

Base-rich crumbling cliffs, sea braes

S	Rare or scarce species	Popul ⁿ	GR-NT	10m	Date	Rec ^{der}	Comment
*	Arabis hirsuta	Four	957617	06	2010	MEB	Probably an outlier of a colony on
							cliffs above
	[Artemisia absinthium]		956610	92	2000	MEB	
	Cakile maritima	One	957613	82	2010	MEB	Back of beach
*	Catapodium marinum		957615		1999	MEB	
*	Catapodium rigidum		956610	97	2001	MEB	
*			957615	39	2001	MEB	
*		Small	957615	52	2010	MEB	
*		Small	957615	68	2010	MEB	
	Cerastium arvense	50x50cm	956611	48	2010	MEB	Bank above path
*	Geranium sanguineum	Eight	957612	41,	2010	MEB	Bank edge above lane
				52, 53			
*		32	957613	81	2010	MEB	Steep slope
*		20	957613	98	2010	MEB	Slippage on slope
*		Six	957614	61, 90	2010	MEB	Slippage on slope
*		One	957615	65	2010	MEB	Steep slope
	Hordeum murinum		9561		1994	MEB	
*	Listera ovata		9561		2005	JTM,	Mercer
						AM	
	[Malva moschata]		957610	01	2010	MEB	Near house, introduced
*	Myosotis ramosissima		956611	99	2010	MEB	
*			956612	81,	2010	MEB	Scattered but disrupted by rabbits
				90, 91			
*			957612	03, 12	2010	MEB	
*	Rubus caesius		954610	99	2010	MEB	Bank by road
*			956611	80	2010	MEB	
*			956618	90	2010	MEB	
*			957617	05	2010	MEB	
*	Sanguisorba minor		956610	48	2010	MEB	Above road
	subsp. minor						
*		5 cells	956610		2010	MEB	
*		4 cells	956611		2010	MEB	
*		5 cells	957611		2010	MEB	
*			957612	30, 53	2010	MEB	
*		One	957613	81	2010	MEB	
	[Smyrnium olusatrum]		957611		2005	JTM,	Mercer, by path to Partanhall
						AM	[presumed introduction, MEB]
*	Spergularia media	Small	957617	35	2010	MEB	

*	Thalictrum minus	Small	956617	92	2001	MEB	
*		Two	957616	44	2010	MEB	
*	Trifolium arvense		9561		2005	JTM, AM	Mercer
*	Trifolium fragiferum	Small	957617	22	2010	MEB	Behind boulder beach
*	Triglochin maritimum	10x5m	957617	35	2010	MEB	By rock pool
*	Valerianella locusta		956611	99	2010	MEB	
*			956612	81, 90, 91	2010	MEB	Scattered but disrupted by rabbits
*		Large	957614	40	2010	MEB	
*			957615	40	2010	MEB	
*			957611	21	2001	MEB	
*	Viola canina	One	957615	64	2010	MEB	On firm rock in eroding slope
*			958617		1990	FGH	Hardy
*	Viola hirta	Small	956610	68	2010	MEB	Below lane
*		24	957611	06,	2010	MEB	Above lane
-	T 7. 1	0	057(15	16, 17	2010	MED	
*	Viola x intersita	One	957615	82	2010	MEB	

Selected axiophytes: Anthyllis vulneraria, 956619, 957615, 957616, Carlina vulgaris, 956610, 956611, 956617, 956619, 957611, 957612, 957613, 957615, 957616, 957617, Equisetum telmateia, 9561, Helianthemum nummularium, 956610, 956612, 957610, 957611, 957612, 957613, 957615, Knautia arvensis, 957610, Ligusticum scoticum, 956618, 957617, Orchis mascula, 956617, 956618, 957614, 957615, 957616, 957617, Polygala vulgaris, 956617, 956619, 957611, 957615, 957616, 957616, 957617, Primula veris, 955610, 956610, 956617, 956618, 956619, 957614, 957615, 957616, 957617, Saxifraga granulata, 956612, 956618, 956618, 957614, 957615, 957616, 957614, 957615, 957616, 957614, 957615, 957616, 957614, 957615, 957616, 957614, 957615, 957616, 957614, 957615, 957616, 957614, 957615, 957616, 957614, 957615, 957616, 957614, 957615, 957616, 957614, 957615, 957616, 957614, 957615, 957616, 957614, 957615, 957616, 957614, 957615, 957616, 957614, 957615, 957616, 957614, 957615, 957616, 957614, 957615, 957614, 957615, 957616, 957614, 957615, 957614, 957615, 957616, 957614, 957615, 957615, 957614, 957615, 957615, 957614, 957615, 957615, 957615, 957615, 957614, 957615, 957615, 957615, 957614, 957615, 957615, 957615, 957614, 957615, 957615, 957615, 957614, 957615, 957615, 957614, 957615, 957615, 957615, 957614, 957615, 957615, 957615, 957615, 957615, 957615, 957615, 957614, 957615, 957615, 957615, 957615, 957615, 957615, 957614, 957615, 957615, 957615, 957615, 957614, 957615, 957615, 957615, 957615, 957615, 957615, 957614, 957615, 957615, 957615, 957615, 957616, 957615, 957614, 957615, 957615, 957615, 957615, 957615, 957615, 957615, 957615, 957615, 957615, 957615, 957615, 957615, 957615

Other axiophytes: Aira caryophyllea, Allium ursinum, Armeria maritima, Brachypodium sylvaticum, Briza media, Carex flacca, Cochlearia officinalis, Dactylorhiza purpurella, Eupatorium cannabinum, Helictotrichon pratense, Hypericum hirsutum, Iris pseudacorus, Leontodon hispidus [includes a small population of a diminutive form, previously mistaken for L. saxatilis, at 956610, 956611, 957611], Linum catharticum, Ononis repens, Origanum vulgare, Ranunculus bulbosus, Silene uniflora, Stellaria holostea, Thymus polytrichus, Trifolium medium. [There are large populations of two forms of Viola riviniana, the normal form with a pale spur and glabrous leaves and a second form with a dark spur and hairy leaves]

Intrusive neophytes: Allium paradoxum, Centranthus ruber, massive colonies, Cotoneaster horizontalis, C. integrifolius and C. simonsii, massive colonies, Hyacinthoides x massartiana, Rosa rugosa, Sedum album Former rare or scarce species: Allium vineale, 9561, 1960, AGL, Astragalus danicus, 9561, 1979, MEB, Astragalus glycyphyllos, 9561, 1831, A A Carr, ravine above Ross (lost by 1861 to railway construction), Carduus nutans, 9561, 1960, AGL, Cerastium semidecandrum, 9561, 1979, COB, Gentianella campestris, 9561, 1853, Dr G Johnston, coast at intervals north from Burnmouth, Gymnadenia conopsea, 9561, 1963, AGL, [Hyoscyamus niger], 9561, 1886, Rev G Macfarlane, introduction, Hypericum humifusum, 9561, 1960, AGL, Rosa pimpinellifolia, 9561, 1886, Rev G Macfarlane, Scleranthus annuus, 9561, 1960, AGL, behind school

22. Fancove Head, 9562, Habitat moderately good ♥

Cliff tops

S	Rare or scarce species	Popul ⁿ	GR-NT	10m	Date	Rec ^{der}	Comment
*	Catapodium marinum	Modest	952625	57	2010	MEB	Top of eroding slope
*	[Convolvulus arvensis]		956621		1993	DP	Patterson
*	Geranium pusillum		956621		1997	JM	Muscott

Selected axiophytes: Anthyllis vulneraria, 953626, Carlina vulgaris, 952626, 953626, Helianthemum nummularium, 952625, 953626, Orchis mascula, 953626, 955622, Primula veris, 952626, 953625, 953626, 955620, 955624, Saxifraga granulata, 953626, Vicia sylvatica, 952626

Other axiophytes: Aira caryophyllea, Armeria maritima, Brachypodium sylvaticum, Cochlearia officinalis, Dactylorhiza purpurella, Helictotrichon pratense, Koeleria macrantha, Linum catharticum, Ononis repens, Silene uniflora, Thymus polytrichus, Valeriana officinalis

Former rare or scarce species: *Catapodium marinum*, small colony, 955626, 1981, MEB, Eroding rock ledges on sea cliffs, 956620, 1979, MEB, large colony, 956623, 1981, MEB, *Catapodium rigidum*, 9562, 1979, COB, *Sagina apetala subsp. apetala*, 9562, 1960, AGL, *Viola tricolor subsp. tricolor*, 9562, 1956, AGL, Fancove Head, whins near

23. Gunsgreen, 9464, 9563, 9564, Habitat excellent in part VVV

Cliff tops, sea braes, base-rich flushes, harbour wall, ruderal

S	Rare or scarce species	Popul ⁿ	GR-NT	10m	Date	Rec ^{der}	Comment
*	Astragalus danicus		949644	54, 78	2005	MEB	
*	U	Small	949645	83	2010	MEB	
*			950644	78,	2005	MEB	
				86, 88			
*			952642	60	2005	MEB	
*			952643	22,	2005	MEB	
				23, 32			
*		Large	953640	86, 95	2005	MEB	Path
*			954635	58, 69	2005	MEB,	
						PFB	
*			954636	40,	2008	MEB	
				51, 69			
*			954637	45	2005	MEB,	
						PFB	
*			954638	80,	2005	MEB,	
				82, 93		PFB	
*			955633	00,	2005	MEB,	
				10, 11		PFB	
*	Carex distans		948646	75	2010	MEB,	
						PFB	
*			949646	44, 70	2010	MEB,	
						PFB	
*			950644	57	2010	MEB,	
						PFB	
*	Carex distans		951644	25, 55	2010	MEB,	
						PFB	
*			953640	18	2010	MEB,	
<u> </u>						PFB	
*			954638	57	2010	MEB,	
		4 11	0.54.600			PFB	
*		4 cells	954639		2010	MEB,	
_	~ .		0.47.64.7		0010	PFB	
*	Catapodium marinum		947645	47,	2010	MEB,	Sea wall
			0.40.64.6	52, 53	2010	PFB	D.1.11
*			948646	33	2010	MEB,	Pathside
*			0.40.5.4.5	07	2010	PFB	
*			948646	85	2010	MEB,	Coastal rocks
		50	051540	04.01	0010	PFB	
*	Centaurium erythraea	50	951643	84, 94	2010	MEB,	At top of slope by tiny path down
			0.47.5.1.5	12	0010	PFB	slope
	[Convolvulus arvensis]		947646	43	2010	MEB,	Against harbour wall
						PFB	

	Coronopus squamatus		949644	21	2010	MEB, PFB	Dumped soil
		Small	949646	22	2010		Pathside
	[Daucus carota subsp. carota]	Small	947644	67	2010	MEB, PFB	Sown on bank
	[Echium vulgare]		947644	66	2010	MEB, PFB	Sown on bank
*	Euphrasia tetraquetra	Small	949645	77	2010	MEB, PFB	
	Fumaria purpurea	Small	948646	54	2010	MEB	Disturbed ground
		Small	949644	31	2010	MEB	Spoil heap
*	Glaux maritima		949646	33, 44	2010	MEB, PFB	
*	Juncus gerardii		948646	75	2010	MEB, PFB	
*			949646	43	2010	MEB, PFB	
*			953640	66	2010	MEB, PFB	
*	Rorippa nasturtium- aquaticum		9564		1994		
*	Schoenus nigricans		954638	18, 58	2010	MEB, PFB	
*		7 cells	954639		2010	MEB, PFB	On spectacular rim of wet rocks
*	Scilla verna	Large	950644	86	2010	MEB, PFB	
*		Large	951644	60		MEB	
*		5 cells	952643		2010	PFB	
*	Seriphidium maritimum	3x3m	953640	27	2010	MEB, PFB	At foot of rocks
*	Spergularia media		949646	43		MEB, PFB	
*			954640	16		MEB, PFB	Quite high on rocks
*	Thalictrum minus	Small	949644	68	2010	MEB, PFB	Rock ledges
*		4 cells	950644			MEB, PFB	On slope
*	Triglochin maritimum		9563		1993		Patterson
*	Vicia sativa subsp. segetalis	-	949644	32		MEB	By car park
*	T7· J ·	Large	950640	60		MEB	
*	Viola canina	20	949644	63, 74		MEB	
		6 cells, 1,000	950644			MEB	
*		Two	954638	74		MEB, PFB	
*	Viola tricolor subsp. tricolor		953632	91		MEB, PFB	
*		4 cells	954631			MEB, PFB	
*			954632	67		MEB, PFB	

*	Viola x intersita	Modest	949644	43	2010	MEB	
*	Viola x intersita	Nine	954634	47, 74	2005	MEB,	Cliff top with Calluna nearby
						PFB	
*		One	954635	30	2005	MEB,	Close to patch of Calluna
						PFB	

Selected axiophytes: Agrimonia eupatoria, 9564, 949644, Anthyllis vulneraria, 9464, 953640, Carduus tenuiflorus, 947645, Carduus tenuiflorus, 949645, Carex otrubae, 953640, Helianthemum nummularium, 9564, 949644, 954636, Ligusticum scoticum, 948646, 949646, 951643, 951644, 952642, 953640, 954639, 954640, 954641, Orchis mascula, 949645, Polygala vulgaris, 9564, Primula veris, 950644, Vicia sylvatica, 947645

Other axiophytes: Armeria maritima, Carex flacca, Cochlearia officinalis, Dactylorhiza purpurella, Eupatorium cannabinum, Koeleria macrantha, Ononis repens, Silene uniflora, Thymus polytrichus, Triglochin palustre, Valeriana officinalis

Intrusive neophytes: Allium paradoxum, Crocosmia x crocosmiiflora, Rosa rugosa, Sedum album

Former rare or scarce species: *Sagina nodosa*, 9563, 1893, W Shaw, *Samolus valerandi*, 9563, 1924, Rev J J M L Aiken, *Trifolium fragiferum*, 9563, 1893, W Shaw, *Triglochin maritimum*, 9564, 1942, WFS Berwickshire County Botanical Record

24. Sundry arable habitats NT96, Habitat fragmentary

Rare or scarce species	Popul ⁿ	GR-NT	10m	Date	Rec ^{der}	Comment
Anthriscus caucalis	One	906681	84	2010	MEB	Millars Moss, near, cereal margin
	Large	907684	88, 97	2010	MEB	Millars Moss, near, cereal margin
	5 cells	908684		2010	MEB	Millars Moss, near, cereal margin
	One	914674	50	2005	MEB	Northfield, one at edge of strawberry field
	Large	915675		2005	LWG	Northfield, winter rape field, around margin of
	24 cells, 200	916676		2005	MEB	Northfield, winter rape field, around margin of
Centaurea cyanus		914665	82	2010	MEB	St Vedas Hotel, near, bank under development, ex garden seed bank
Chrysanthemum segetum	Large	915625		1994	MEB	Feuarsmoor Plantation, dumped soil
Coronopus squamatus		927653		1994	MEB	Hallydown Shore, above
	Modest	952639		1994	MEB	Gunsgreenhill, in a number of places over these fields
	100	963600		2001	MEB, LWG	Lamberton Holdings
Fumaria bastardii	One	910627	16	2010	MEB	Mileknowe Plantation, dump by pond
Fumaria officinalis subsp. wirtgenii		911662		2010	MEB	Milldown Burn, near, stubble
		914665	82	2010	MEB	St Vedas Hotel, near, bank under development, ex garden seed bank
		915662	40	2010	MEB	Milldown, building site
		915663	38	2010	MEB	Milldown, near, disturbed ground in lane
	Small	916667	09	2010	MEB	Coldingham Bay, near, wheat field
Fumaria purpurea	500	934644		2000	MEB	Barefoots, near, oil seed rape, also in hedge bank
	12	949624		2000	MEB	Gunsgreen, south of, in oil seed rape

	One	950621	2000	MEB	Fancove Head, near, in oil seed rape
Persicaria lapathifolia		945635	1994	MEB	Netherbyres
Stachys arvensis		924653	1994	MEB	Fleurs Dean, near
		957619	1997	JM	Muscott, Breeches Rock, near

Selected axiophytes: *Anagallis arvensis*, 9162, Ayton Litlle Dean, near, 9562, Burnmouth towards Hurker's Haven, fields, 906637, Whitfield North Wood, 909634, Longueville, 954611, Burnmouth Hill, 955611, Burnmouth, 957613, Burnmouth braes, near, *Lamium amplexicaule*, 9063, North Wood, 9167, St Abbs coast, 9265, Linkim Shore, 9362, Ayton Mains, 928645, Hallydown, near, 933643, Eyemouth, by, 949624, Gunsgreen, south of, 952608, East Flemington, 953608, Flemington Inn, opposite, 953627, Blaikie Heugh, near, 956617, Burnmouth braes, near, *Lamium confertum*, 909634, Longueville, 910683, Northfield. near, 914674, Northfield, St Abbs, 916675, St Abbs, Northfield Farm, 928645, Hallydown, near, 930648, Hallydown, 932649, Killiedraught Bay, 933643, Eyemouth, by, 954607, Burnmouth, *Lamium hybridum*, 9063, North Wood, 906656, Coldingham, 927630, Linthill, near, 927653, Hallydown Shore, 928645, Hallydown, near, 932649, Killiedraught Bay, 933643, Eyemouth, by, 938626, Old Linthill, 949624, Gunsgreen, south of, 952608, East Flemington, 953627, Blaikie Heugh, near, 956616, Burnmouth, 956617, Burnmouth braes, near

Former rare or scarce species: *Aethusa cynapium*, 9167, 1855, Prof J H Balfour, St Abbs, *Anagallis arvensis subsp. foemina*, 9167, 1896, R H Dunn, St Abbs, 9463, 1865, J Hardy, Highlaws, Eyemouth, *Anthriscus caucalis*, 9166, 1942, Miss E Logan Home, Coldingham Shore, *Centaurea cyanus*, 9461, 1893, W Shaw, Fairnieside, *Chrysanthemum segetum*, 9167, 1829, Dr G Johnston, St Abbs Head, fields near, 9264, 1967, Mrs E O Pate, Hallydown, near, 9461, 1893, W Shaw, Fairnieside, 9464, 1829, Rev A Baird, Gunsgreen, 9561, 1979, COB, Burnmouth, *Euphorbia exigua*, 9165, 1893, W Shaw, Fleurs, Coldingham, 9463, 1871, W Shaw, Gunsgreen Hill, *Fumaria densiflora*, 945635, 1981, MEB, Netherbyres, field of mixed vegetables, *Fumaria officinalis subsp. wirtgenii*, 953608, 1986, MEB, Flemington Inn, opposite, *Papaver argemone*, 9463, 1960, AGL, Gunsgreen Hill, fields, 9561, 1965, Mrs E O Pate, Burnmouth, *Ranunculus sardous*, 9065, 1874, Dr J R Scott, Coldingham, near, 9464, 1942, Miss E Logan Home, Eyemouth, *Scandix pecten-veneris*, 9167, 1895, R H Dunn, St Abbs, 9660, 1960, AGL, Burnmouth, arable field above Ross, *Stachys arvensis*, 9362, 1868, J Hardy, Ale Water, near, in a field where the soil is gravelly, 9463, 1893, W Shaw, Gunsgreen, near, *Valerianella dentata*, 9061, 1871, W Shaw, East Reston, cornfields, 9264, 1871, W Shaw, Hallydown, cornfields, 9361, 1893, T Renton, Ayton, near, 9462, 1871, W Shaw, Redhall

25. Sundry NT96, Habitat fragmentary

S	Rare or scarce species	Popul ⁿ	GR-NT	10m	Date	Rec ^{der}	Comment
	Vicia sativa subsp.		950616	83	2005	MEB	Roadside, near turning to Fainieside
	segetalis						

Selected axiophytes: [Prunus padus], 910667, Coldingham and St Abbs, road between, planted

Former rare or scarce species: *Catapodium rigidum*, 9460, 1869, Dr C Stuart, Flemington, near, *Galium mollugo*, 9461, 1992, MEB, A1 north of Burnmouth, 9461, 1985, MEB, A1, Chesterbank, roadside, *[Hyoscyamus niger]*, 9461, 1836, E Colville, Fairnieside, near, introduction, *Polystichum setiferum*, 914636, 1976, R McBeath, Iane near Alemill, *Sagina nodosa*, 9064, 1874, Dr C Stuart, Bee Edge, near

Table of Populations of Rare or Scarce Species

Notes

- 1. Sites excluding sundry. The number of sites with an extant population of the taxon listed
- 2. Sites including sundry. Populations in arable land or otherwise outwith sites are added
- 3. Sites excluding planted, sown and casual. The more obvious introductions are excluded, but not populations that could be naturalised introductions
- 4. **SSSI sites.** The number of sites with an extant population of the taxon listed that falls within a SSSI. This is not the same as the number of SSSIs as not all site boundaries match SSSI boundaries
- 5. **Status.** In addition to recognised archaeophytes, including many arable weeds, there are other taxa that may not be native. These include several British native or archaeophyte species that appear to have colonised Berwickshire naturally in the last twenty years: these are listed as colonists. Some taxa have naturalised populations as well as native or archaeophyte populations: these are not indicated separately. There are some taxa with uncertain status.

Vascular Plants

Sites excluding sundry	Sites including sundry	Sites excluding planted, sown and casual	SSSI sites	Rare or scarce species	Status
4	8	8		Aethusa cynapium	Archaeophyte
2	2	2	1	Alchemilla glaucescens	
1	1	1		Allium scorodoprasum	Archaeophyte?
7	7	7		Allium vineale	Archaeophyte?
3	3	3	1	Ammophila arenaria	
1	1	1		Anagallis tenella	
5	5	5		Antennaria dioica	
1	3	3	1	Anthriscus caucalis	
3	3	3		Apium inundatum	
1	1	1		Apium nodiflorum	
4	4	4	2	Arabis hirsuta	
5	5	5		Artemisia absinthium	Archaeophyte
1	1	1	1	Aster tripolium	Colonist
10	10	10	7	Astragalus danicus	
2	2	2	1	Astragalus glycyphyllos	
8	8	8	3	Atriplex laciniata	
2	9	9		Atriplex littoralis	Colonist
5	5	5		Ballota nigra	Archaeophyte
1	1	1		Beta vulgaris subsp. maritima	Colonist
2	2	2	1	Bidens cernua	
5	5	5	3	Blysmus compressus	
1	1	1	1	Blysmus rufus	
5	6	6	1	Botrychium lunaria	
	1	1		Bromus commutatus	Colonist
	1	1		Bromus secalinus	Colonist
7	7	7	2	Cakile maritima	

1	2	2		Carduus nutans	
2	2	2		Carex arenaria	
1	1	1		Carex diandra	
13	13	13	2	Carex dioica	
7	7	7	4		
3	3	3		Carex divulsa subsp. leersii	
3	3	3	1	Carex extensa	
7	7	7	2	Carex laevigata	
1	1	1	1		
1	1	1	1	Carex limosa	
1	1	1		Carex muricata subsp. lamprocarpa	
6	7	7		(C. muricata subsp. pairae)	
2	4	4		Carex pallescens	
7	8	7	2	Carex pendula	
14	14	14	5		
10	13	13	4		
10	15	15	1	Catabrosa aquatica	
6	6	6	5		
4	4	4	4	1	
3	8	4	4	Centaurea cyanus	Archaeophyte
9	9	9	5	Centaurium erythraea	Archaeophyte
12	12	12	5	· · · · · · · · · · · · · · · · · · ·	
12	12	12	5	Cerastium arvense Cerastium semidecandrum	
7	8	8			Anchasanhyta
	0	0		Chelidonium majus	Archaeophyte
2	8	5		Chrysanthemum segetum (Glebionis	Anchasonhuta
2	2	5	1	segetum) Cicuta virosa	Archaeophyte
			-		
1	1	1	1	Circaea x intermedia	
10	11	11		Cirsium heterophyllum	
6	6	6 3	1	1 0	
<u> </u>	<u> </u>	<u> </u>	1	Cochlearia officinalis subsp. scotica	
	17	17	1	Convallaria majalis	Auchesenheite
15	4	4	2	Convolvulus arvensis	Archaeophyte
4	4	4	3		
4	5	5		Coronopus squamatus (Lepidium	Anchasonhuta
4		5		coronopus) Crambe maritima	Archaeophyte Colonist
1	1	1			Colonist
1	1	1		Crepis mollis	
1	1	1 2		Cryptogramma crispa	
1	2	2		Cynoglossum officinale	
12	12	12	3	Dactylorhiza incarnata subsp.	
12	12	12	3	incarnata	
	1	4	2	Dactylorhiza incarnata subsp.	
4	4	4	2	pulchella	
8	5	1	1	Daucus carota subsp. carota	
	8	8	1	Dianthus deltoides	
6		8	1	Diphasiastrum alpinum	
14	15	15		Drosera rotundifolia	
14	16	11	3	0	
17	17	17	3		
6	6	6	2		
1	1	1		Elytrigia x laxa	
8	8	8		Epilobium roseum	
5	5	5		Equisetum x litorale	
8	8	8	2	Eriophorum latifolium	

11	14	14	2	Erodium cicutarium	
1	1	1	1	Erophila majuscula	
8	9	6		Euonymus europaeus	
16	16	16		Euphrasia micrantha	
10	18	18		Euphrasia scottica	
2	2	2	1	Euphrasia tetraquetra	
1	1	1		Festuca ovina subsp. ophioliticola	Taxonomy in flux
5	5	5		Filago minima	
7	7	7	2	Filago vulgaris	
,	5	5		Fumaria bastardii	Archaeophyte
2	2	2		Fumaria capreolata	
1	7	7		Fumaria densiflora	Archaeophyte
5	13	13		Fumaria officinalis subsp. wirtgenii	Archaeophyte
4	11	11		Fumaria purpurea	
6	6	6	5	· · ·	
5	10	8		Galium mollugo	
12	12	12	5	Galium palustre subsp. elongatum	
1	1	1	1	Galium sterneri	
12	12	12	1		
1	1	1	-	Geranium columbinum	
10	11	11	1	Geranium lucidum	Neophyte?
15	16	16		Geranium pusillum	
2	2	2	1		
3	3	3		Glaucium flavum	
5	5	5	2	Glaux maritima	
				Gymnadenia conopsea subsp.	
11	11	11	3		
2	3	3		Hippuris vulgaris	
11	11	11	4	Honckenya peploides	
8	9	9	1	Hordeum murinum	Archaeophyte
1	1	1		Huperzia selago	Colonist
5	7	7	2		
				Hypericum maculatum subsp.	
	2	2		obtusiusculum	Casual?
19	19	19	3	Hypericum x desetangsii	
2	4	4	1	Juncus ambiguus (J. ranarius)	
6	6	6	3	Juncus gerardii	
10	11	11		Lactuca virosa	
12	12	12	3	Lathraea squamaria	
1	1	1		Lathyrus sylvestris	
3	3	3	1	Lemna trisulca	
1	1	1		Leontodon saxatilis	Neophyte?
5	5	5	2	Leymus arenarius	
1	1	1		Linnaea borealis	
8	9	9		Listera cordata (Neottia cordata)	
15	15	15	3	Listera ovata (Neottia ovata)	
2	2	2		Littorella uniflora	
23	26	26		Lycopodium clavatum	
4	5	5	1	Lythrum portula	
21	23	19	2	Malva moschata	Archaeophyte
11	11	10		Malva neglecta	Archaeophyte
4	4	4	2		
13	13	13	3	5	
	-	-			
6 5	75	75	1	Mentha arvensis Milium effusum	

2	2	2	2	Minuartia verna	
1	<u> </u>	1	<u> </u>		
1	1	1	1	Molinia caerulea subsp. arundinacea	
17	10	10	2	Montia fontana subsp.	
17	18	18	2	chondrosperma	
4	4	4		Montia fontana subsp. variabilis	
14	14	14	3	Mycelis muralis	Archaeophyte
17	17	17	6	Myosotis ramosissima	
3	3	3	1	Nuphar lutea	
2	4	4		Ophioglossum vulgatum	
				Papaver dubium subsp. lecoqii (P.	
2	5	5		lecoqii)	Archaeophyte
8	19	19	6	Persicaria lapathifolia	
3	3	3	1	Phegopteris connectilis	
3	3	2	1	Plantago media	
2	2	2	2	Platanthera bifolia	
1	1	1		Poa angustifolia	Neophyte?
6	6	6	3	Polypodium interjectum	
9	9	8		Polystichum setiferum	
3	3	3		Potamogeton alpinus	
2	2	2	1	Potamogeton filiformis	
8	8	8		Potamogeton lucens	
3	3	3	0	Potamogeton obtusifolius	
15	16	16	0	Potamogeton pusillus	
5	5	5		Potamogeton x bottnicus	
1		1			
-	-			Potamogeton x nitens	
6	6	6		Potamogeton x olivaceus	
15	15	15	15	Potamogeton x salicifolius	
1	1	1		Potentilla anglica	
2	2	2		Potentilla x mixta	
3	3	3		Puccinellia distans subsp. borealis	
5	5	5	2	Puccinellia maritima	
13	13	13		Pyrola minor	
12	12	12	5	Ranunculus auricomus	
6	6	6	6		
2	2	2	1	Ranunculus lingua	
8	9	9	1	Ranunculus peltatus	
	1	1		Ranunculus sardous	Archaeophyte
6	6	6	6	Ranunculus x kelchoensis	
3	3	3	1	Rorippa islandica	
				Rorippa nasturtium-aquaticum	
10	10	10	5		
20	24	17	2		
10	11	11	5		
2	2	2		Rubus chamaemorus	
2	2	2	1	Rubus saxatilis	
9	9	9		Rumex conglomeratus	
1	2	2		Rumex maritimus	
9	9	9	4		
9	9	9		Sagina nodosa	
1	1	1	1	Sagina subulata	
1	1	0	1	Salix caprea subsp. sphacelata	
3	3	3	2	Salix cupred subsp. sphacetatu Salix myrsinifolia	
4	4	4	1		
4	4	4	1	 .	
2	2	2	2	Sanguisorba minor subsp. minor (Poterium sanguisorba subsp.	
<i>L</i>	L	L	Z	11 oterium sanguisorba subsp.	

1,551	227	227	154		
1,331	1,501	1,444		Total Populations	
4	4	4	2	Viola x intersita	
6	11	11	1	Viola hirta Viola tricolor subsp. tricolor	
4	4	4		Viola kirta	
8	2 8	8	6	Viola arvensis x tuted Viola canina	
2	16 2	2	3	Vicia sativa subsp. segetalis Viola arvensis x lutea	Archaeophyte
1 9	1	1	3	Vicia orobus	Archesonheits
8	8	8	3	Vicia lathyroides	
12	15	4		Viburnum opulus Vicia Lathunoi dog	
6	6	6		Veronica x lackschewitzii	
11	14	14	4	Veronica polita	Archaeophyte
17	17	17	6	Veronica catenata	
9	9	9		Valerianella locusta	
10	10	10	7	Vaccinium oxycoccos	
1	2	2		Ulex gallii	
6	7	7	3	1	
6	6	6	3	Triglochin maritimum (T. maritima)	
14	14	14	3	Trifolium striatum	
1	1	1	1	Trifolium fragiferum	
11	11	11	5	Trifolium arvense	
2	2	2		Trientalis europaea	
3	3	3	2	cespitosum (T. cespitosum)	
				Trichophorum cespitosum subsp.	
5	6	6	4	nothosubsp. foersteri (T. x foersteri)	
	_		-	Trichophorum cespitosum	
1	2	2	1	Torilis nodosa	
8	8	8		Thalictrum minus	
1	1	1		Stellaria palustris	
2	2	2	1	Stellaria neglecta	Status unknown
1	3	1		officinalis)	
				Stachys officinalis (Betonica	
	2	2	_	Stachys arvensis	Archaeophyte
14	19	19		Spergularia rubra	
8	8	8		Spergularia media	
13	13	13		Sparganium emersum	
1	1	1	1	Sorbus rupicola	
1	1	0	1	Smum snuus Smyrnium olusatrum	Archaeophyte
2	3	3	1	Silaum silaus	
10	16	16	$\frac{3}{2}$	Sherardia arvensis	
3	3	3	3	maritima)	
11	11	11	4	Selaginella selaginoides Seriphidium maritimum (Artemisia	
10	10 11	10	1		
9 10	9	<u> </u>	9	Sedum rosea Sedum villosum	
1	1	1		Scutellaria galericulata	
14	15	15	1	Scleranthus annuus	
1	1	1	1	Scilla verna	
2	2	2	1	Schoenus nigricans	
1	1	1		Schoenoplectus tabernaemontani	
7	7	7	4	Schoenoplectus lacustris	
		2		Scabiosa columbaria	

Charophytes

Sites excluding sundry	Sites including sundry	Sites excluding planted, sown and casual	SSSI sites	Rare or scarce species	Status
9	10	10	2	Chara globularis/virgata agg.	
1	1	1		Chara vulgaris	
6	8	8	1	Nitella flexilis/opaca agg.	
1	1	1	1	Tolypella glomerata	
17	20	20	4	Total Populations	
4	4	4	3	Species Count	

Table of Monad (1km square) frequency of Axiophytes and Intrusive Neophytes in the period 1987-2010 (based on a sample survey)

Selected Axiophytes

40	Agrimonia eupatoria
21	Anagallis arvensis
32	Anthyllis vulneraria
8	Asplenium marinum
33	Berula erecta
23	Callitriche hermaphroditica
49	Campanula latifolia
22	Carduus tenuiflorus
18	Carex acuta
30	Carex curta (C. canescens)
16	Carex otrubae
33	Carex paniculata
19	Carex riparia
10	Carlina vulgaris
39	Ceratocapnos claviculata
22	Chenopodium bonus-henricus
60	Chrysosplenium alternifolium
10	Cystopteris fragilis
28	Elymus caninus
33	Equisetum sylvaticum
13	Equisetum telmateia
12	Festuca filiformis
58	Galeopsis speciosa
84	Geranium sylvaticum
18	Gymnocarpium dryopteris
79	Helianthemum nummularium
29	Hydrocotyle vulgaris
44	Juniperus communis subsp. communis
33	Knautia arvensis
73	Lamium amplexicaule
70	Lamium confertum

Other Axiophytes

92	Achillea ptarmica
54	Adoxa moschatellina
45	Aira caryophyllea
119	Ajuga reptans
65	Alchemilla filicaulis subsp. vestita
27	Alisma plantago-aquatica
88	Allium ursinum
92	Anemone nemorosa
29	Armeria maritima
106	Brachypodium sylvaticum
102	Briza media

33	Lamium hybridum
13	Ligusticum scoticum
29	Menyanthes trifoliata
20	Narthecium ossifragum
30	Orchis mascula
32	Parnassia palustris
24	Pedicularis palustris
43	Pinguicula vulgaris
17	Polygala vulgaris
33	Populus tremula (some planted)
22	Potamogeton pectinatus
19	Potamogeton perfoliatus
29	Primula veris
61	Prunus padus (some planted)
15	Ranunculus fluitans
17	Ranunculus trichophyllus
29	Rosa rubiginosa (some planted)
30	Salix pentandra (some planted)
31	Salix repens
69	Saxifraga granulata
23	Silene vulgaris
15	Solanum dulcamara
32	Solidago virgaurea
36	Stellaria nemorum
23	Stellaria pallida
26	Vaccinium vitis-idaea
18	Vicia sylvatica
32	Viola lutea
12	Zannichellia palustris

48	Bromopsis ramosa
42	Callitriche hamulata
65	Cardamine amara
35	Carex acutiformis
56	Carex caryophyllea
124	Carex disticha
137	Carex flacca
34	Carex hostiana
65	Carex pulicaris
	Carex viridula subsp. brachyrrhyncha
45	(C. lepidocarpa)

33	Cochlearia officinalis
	Conopodium majus
	Crepis paludosa
56	
	Dactylorhiza maculata
	Dactylorhiza purpurella
	Dryopteris carthusiana
	Erica tetralix
	Eupatorium cannabinum
	Festuca gigantea (Schedonorus
31	giganteus)
	Festuca pratensis (Schedonorus
55	pratensis)
45	Galium odoratum
111	Galium uliginosum
	Geum rivale
	Helictotrichon pratense (Avenula
50	pratensis)
	Helictotrichon pubescens (Avenula
25	pubescens)
72	Hyacinthoides non-scripta
56	Hypericum hirsutum
118	Iris pseudacorus
38	Isolepis setacea
41	Koeleria macrantha
70	Leontodon hispidus
	Linum catharticum
101	Luzula pilosa

Intrusive Neophytes

79	Allium paradoxum
22	Buddleja davidii
17	Centranthus ruber
1	Cotoneaster integrifolius (Burnmouth)
3	Crassula helmsii
14	Crocosmia x crocosmiiflora
55	Doronicum pardalianches
40	Fallopia japonica
10	Glyceria maxima

123	Lychnis flos-cuculi (Silene flos-cuculi)
65	Lysimachia nemorum
111	Mercurialis perennis
51	Ononis repens
52	Oreopteris limbosperma
35	Origanum vulgare
	Phyllitis scolopendrium (Asplenium
64	scolopendrium)
62	Polystichum aculeatum
98	Potentilla palustris
	Potentilla palustris (Comarum
46	palustre)
31	Ranunculus aquatilis
53	Ranunculus bulbosus
47	Rhinanthus minor
29	Sanicula europaea
	Scirpus sylvaticus
	Senecio aquaticus
	Silene uniflora
	Stellaria holostea
	Thymus polytrichus
	Trifolium medium
72	
	Valeriana dioica
	Valeriana officinalis
61	Veronica montana
63	
30	Vulpia bromoides

49	Heracleum mantegazzianum
9	Hippophae rhamnoides
55	Hyacinthoides x massartiana
46	Impatiens glandulifera
61	Rhododendron ponticum
18	Rosa rugosa
26	Sedum album
58	Symphoricarpos albus

Table of Extinct Species

Note

Status. In addition to recognised archaeophytes, including many arable weeds, there are other taxa in the following list of extinctions that may not have been native. These include several British native or archaeophyte species that appear to have colonised Berwickshire naturally but never to have become fully established: these are listed as casuals. Some taxa listed as extinct natives in the CRPR are now thought likely to have been introductions: these are listed as neophytes. There are some taxa with uncertain status, including possible errors of identification: these are listed as dubious or annotated as a query (?).

Last					
Record	Taxon	Status			
1853	Allium oleraceum				
1886	Anacamptis pyramidalis				
1896	Anagallis arvensis subsp. foemina Archaeophy				
1886	Arctostaphylos uva-ursi				
	Arenaria serpyllifolia subsp. leptoclados				
1993	(A. leptoclados)				
1977	Atriplex x taschereaui	Casual			
1922	Baldellia ranunculoides				
1960	Bromus hordeaceus subsp. thominei	Dubious			
1915	Carex aquatilis				
1878	Carex muricata subsp. muricata	Neophyte?			
1916	Carex spicata				
1853	Cladium mariscus				
1874	Clinopodium acinos	Casual			
1947	Coeloglossum viride				
1892	Diphasiastrum complanatum				
1828	Drosera anglica				
1853	Eleocharis multicaulis				
1875	Eleogiton fluitans				
1982	Epipactis helleborine				
1836	Epipactis palustris				
1836	Equisetum hyemale				
1957	Euphorbia exigua	Archaeophyte			
1907	Euphrasia rostkoviana (E. officinalis)				
1839	Festuca vivipara				
1893	Filipendula vulgaris	Neophyte?			
1866	Galeopsis angustifolia	Archaeophyte			
1961	Genista tinctoria				
1836	Gentianella amarella	Dubious			
1968	Gentianella campestris				
1989	Gnaphalium sylvaticum				
1993	Goodyera repens				
	Gymnadenia conopsea subsp. densiflora				
1960	(G. densiflora)				
1885	Hordelymus europaeus				
1956	Hyoscyamus niger	Archaeophyte			
1902	Lepidium campestre	Archaeophyte			
1867	Lotus glaber (L. tenuis)	Casual?			
1946	Medicago minima	Casual			
1983	Melica nutans				

1853	Mentha pulegium	Casual
1913	Mertensia maritima	
1985	Neottia nidus-avis	
1881	Nymphoides peltata	Neophyte
1838	Oenanthe aquatica	
1942	Orchis morio (Anacamptis morio)	
1902	Osmunda regalis	
1965	Papaver argemone	Archaeophyte
1984	Parapholis strigosa	Casual
1873	Platanthera chlorantha	
1916	Potamogeton coloratus	
1906	Potamogeton gramineus	
1973	Potamogeton x cooperi	
1959	Potentilla argentea	
1866	Potentilla tabernaemontani	
1867	Pseudorchis albida	
1853	Pulicaria dysenterica	
1913	Pyrola media	
1878	Radiola linoides	
1966	Ranunculus arvensis	Archaeophyte
1954	Ranunculus baudotii	Casual
1989	Ranunculus circinatus	
1880	Rosa micrantha	Planted
1960	Rumex palustris	Casual
1902	Rumex pseudoalpinus (R. alpinus)	Archaeophyte
1960	Salsola kali	Casual
1956	Sambucus ebulus	Archaeophyte
1924	Samolus valerandi	
1978	Sanguisorba officinalis	
1900	Saxifraga hirculus	
1960	Scandix pecten-veneris	Archaeophyte
1969	Senecio erucifolius	
1971	Silene noctiflora	Archaeophyte
1931	Sison amomum	Casual
1902	Sium latifolium	Dubious
1982	Sparganium natans	
1940	Suaeda maritima	Casual
1831	Symphytum officinale	Dubious
1877	Teesdalia nudicaulis	
1836	Thalictrum flavum	
1960	Trifolium scabrum	
1853	Utricularia intermedia sens. lat.	
1974	Utricularia minor	
1902	Utricularia vulgaris sens. lat.	
1916	Valerianella dentata	Archaeophyte

Table of Sites of Special Scientific Interest (SSSIs), Special Areas of Conservation (SACs) and Scottish Wildlife Trust Reserves

SSSIs and SACs (indicated by an asterisk * in the site accounts)

Abbey St Bathans Woods - Brush Wood and Godscroft Wood 7363, 7463, Bankend Wood 7562, Shannabank wood 7562, 7662, Butterwell Wood 7661, 7761, Retreat Wood 7760, Wild Wood 7760, Elba 7860, Aikyside Wood Junipers 7960, Aikyside Wood 7961 Airhouse Wood 4753 Bemersyde Moss 6032, 6132, 6133 Burnmouth Coast - Ramfaulds 9564, Scout Point 9563, Fancove Head 9562, Burnmouth Braes 9561, Burnmouth Harbour 9560, Ross 9660, Hilton Bay 9659, Lamberton Shiels, below 9658, 9758, Lamberton, English Border below 9757, Lamberton Undercliff 9757, 9758 Coldingham Loch 8968 Crook Burn East, Dyeshaugh 6958, 6959 Drone Moss 8466, 8467 Gaitheugh (Gateheugh) – Leaderfoot 5734, Gledswood 5834, Gaitheugh (Gateheugh) 5933, 5934, Bemersyde, below 5833 Gordon Moss 6342 Greenlaw Moor – Dogden Moss 6749, 6849, 6949, Greenlaw Kaims 6850, 6950, 7050, 7051, Fangrist Burn 6949, 7049, Greenlaw Moor 7048, 7049, 7148, 7149, 7150, 7151, 7248, Hule Moss 7149, Kyles Hill 7249, 7250, 7251 The Hirsel - Dundock Wood 8039, 8040, 8139, 8140, Hirsel Lake 8240, The Hirsel, Leet Water at 8141, 8240, 8241 Langtonlees Cleugh 7352, 7452 Long Moss, Coldingham Common 8568 Lurgie Loch 6739 Pease Bay Coast - Ramsheugh Bay 7772, Cove 7871, Pease Bay (part) 7971 Pease Dean – Pease Dean, lower 7970, Pease Dean, upper 7969 St Abbs to Fastcastle - Midden Craig 8370, Rammel Cove 8470, Telegraph Hill 8570, Fast Castle 8670, Dowlaw Dean 8670, Lumsdaine Shore 8770, 8769, Westerside Dean 8869, Earnsheugh 8969, Petticowick 9068, 9069, St Abbs Head 9169, Kirk Hill 9168, Mire Loch 9168, Starney Bay 9167 **Tweed River** (the SAC, which is wider than the SSSI) – River Tweed, Whiteadder Water, Blackadder Water, Leet Water, Eden Water, Leader Water. (Does not include some burns such as Fangrist Burn 6948 outwith Greenlaw Moor SSSI. Does not include Eye and Ale Waters which are a separate catchment)

SWT Reserves not SSSIs (indicated by an cross † in the site accounts)

Duns Castle (reserve by agreement) – Witches Hill 7754, St Mary's Glade 7755, Hen Poo 7754, Colonel's Walk 7755, Mill Dam 7855 **Pease Dean** (part outwith SSSI owned by SWT) – Tower Dean 7869, 7870, 7970

Explanatory Note

The monad (1km) GRs for the main sections of each site are listed above, but some marginal monads are omitted

Errors in the Berwickshire Vice-county Rare Plant Register 2004

Sites of Botanical Interest

The table of Good Sites, page 171, omits Pease Bay 7970.

Historical Records

Further research has added to and refined the historical localities and status of a number of species. The most significant changes are:

- *Carex punctata*, the 1882 record for Burnmouth, Berwickshire 9561 relates to Bournemouth, Dorset.
- Dactylorhiza incarnata, some of the historical records relate to D. purpurella, in particular the record for Mire Loch, St Abbs Head 9168
- *Ribes spicatum*, the two records as a planted introduction probably relate to *R. alpinum*.
- Rosa spinosissima (R. pimpinellifolia), the record for St Abbs Head 9168 is an error and the record for St Abbs Coast 9167 relates to an introduction.

The table of Extinct Species, page 13, gives a false impression of the number of native extinctions. Several species listed are now considered to have been former casuals, archaeophytes or neophytes and several others have now been refound or have recolonised. A revised table is included in this site register.

Spelling Mistakes

- > For Festuca ovina ssp. opioliticola read Festuca ovina ssp. ophioliticola
- > For Hordelymus europeus read Hordelymus europaeus
- For Sison amonom read Sison amomom

Circulation of this provisional edition of the Site Register

Botanical Society of the British Isles

- Vice-county Recorder for Berwickshire and contributing botanists
- Vice-county Recorder for Roxburghshire and Selkirkshire
- Vice-county Recorder for Peeblesshire
- Vice-county Recorder for North Northumberland
- Scottish Officer
- Head of Research and Development
- Chairman of BSBI Plant Unit
- Shrewsbury Library

Berwickshire Naturalists' Club Library

Borders Forest Trust

National Trust for Scotland, St Abbs Head NNR

Natural History Society of Northumbria

Royal Botanic Garden Edinburgh

Scottish Borders Council Planning Department

Scottish Natural Heritage

- Scottish Borders Regional Office
- Inverness Headquarters

Scottish Wildlife Trust

- Berwickshire Support Group
- Edinburgh Headquarters

The Wildlife Information Centre (Lothians and Borders Biological Record Centre)

Tweed Forum

Index of Sites

Hectad - NT	Reference	Rating	Site (secondary names in italics)
86	36	0	Abbey Burn
76	11	0	Abbey Hill
55	2	1	Addinston Hill, wet meadow north of
76	26	3	Aikyside Wood
45	20 7		Airhouse Wood and Quarry
4 5 86	35		Ale Water Bridge
80 85	<u> </u>		Allanbank
8 5			Allanton
		, i	
85	16	1	
75	01	0	Bluestoneford
75			Almaheart, Primrose Hill
	21	-	Anton's Hill
86	8		Atton Dean
	16	-	Auchencrow
76			Avenue Wood, White Gate Wood
95			Ayton Hill
96			Ayton, Ayton Castle, Eye Water
76	18	3	Bankend Wood
64	28	0	Bellitaw Craigs
53	10	1	Bemersyde Hill, Scott's View
63	5	3	Bemersyde Moss
66	4	0	Berrybank Wood, Whiteadder below
			(VC 81 part, also VC 82)
85	12	0	Billie Burn
73	5	0	Birgham
73	4	1	Birgham Haugh
73	6	2	
84	3	2	
74	23	2	
74	20	1	
85	18	1	Bite-about Wood
53	8	2	Black Hill
85	8		Blackadder Mount
	23		Blackburn Fox Covert
76			Blackburnrig Dean
76	1		Blackford Rig, Philip Burn
74	8	0	
85		-	Blanerne
63			Blinkbonny
03 94	1		•
94 84	19		Blount Bank, Blount Island Blount Bank
04 85	19 16		
			Bluestoneford
54 64	12		Blythe Water Bonomouto's Covert
64 54	13		Bonarparte's Covert
54	10	1	Boon Bridge

65	1	1 Boondreigh Burn, upper section
54	11	2 Boondreigh Water, Dod Mill
76	28	1 Bowshiel Dean
87	10	3 Brander Heugh
86	7	0 Broad Bog
96	11	2 Broadhaven Bay
86	11	0 Brockholes Dean
86	5	0 Brockholes Wood
63	8	1 Brotherstone Hill
63	9	1 Brotherstone Moss (VC 81 part,
		also VC 80)
55	13	4 Brunta Burn
76	17	2 Brush Wood, Godscroft Wood
86	1	0 Bunkle Edge, Drakemire, Fawcett
		Wood
85	4	1 Bunkle Wood
96	21	4 Burnmouth, north
96	20	2 Burnmouth, south
86	31	0 Buskin Burn
63	7	2 Butchercote Craigs
76	31	0 Butterdean Wood, Blackburnrig
		Dean
76	21	2 Butterwell Wood
65	5	1 Byrecleugh
74	26	0 Cairns Mill
74	19	0 Caldra
55	1	1 Carfraemill, Leader Water near
83	1	1 Carham, Tweed opposite
54	7	1 Carolside, north section
53	1	1 Carolside, south section
95	21	5 Catcairn Bushes
76	2	0 Catch Hill
85	19	1 Causewaybank Sandpit
95	13	1 Cawderstanes
54	8	1 Chapel on Leader
84	14	0 Charley's Brae
74	15	0 Charterhall Aerodrome
74	14	0 Charterhall House, Charterhall Wood
96	19	2 Chester Hill
85	17	0 Chirnside
85	10	0 Chirnsidebridge
95	10	2 Clarabad Wood
75	1	2 Cleckinshaw
45	1	2 Clints Hill
75	15	0 Cockburn Law
75	18	2 Cockburn Mill
77	2	0 Cockburnspath
96	6	2 Coldingham Bay
86	19	4 Coldingham Common
86	39	4 Coldingham Loch
96	3	0 Coldingham, east section,
		Coldingham Law

86	37	0 Coldingham, west section
84	13	
		0 Coldstream, east section
83	4	0 Coldstream, Leet Water at
83	7	0 Coldstream, west section
64	5	0 Corsbie Bog
64	10	2 Corsbie Fen
77	5	2 Cove, Cove Harbour
63	12	0 Covehouse Burn
86	22	0 Coveyhaugh, Lemington Dean
53	3	1 Cowdenknowes
85	9	0 Craigswalls Wood
66	6	0 Cranshaws
56	1	2 Crib Law, north section
55	4	1 Crib Law, south section
55	13	4 Cromwells, Brunta Burn
75	4	2 Crook Burn, Dyeshaugh, east
		section
65	18	2 Crook Burn, Dyeshaugh, west
00	10	section
76	16	1 Crooked Bank, Laughing Law
66	1	0 Crow Cleugh, Duddy Bank
74	25	0 Crown Gorse
74		
		0 Cumledge
63	4	0 Dalcove, Tweedside near
75	7	1 Dirrington Great Law, east section
65	15	1 Dirrington Great Law, west section
54	11	2 Dod Mill
64	24	5 Dogden Moss, east section
65	11	5 Dogden Moss, north edge
65 64	11 23	5 Dogden Moss, north edge5 Dogden Moss, west section
65 64 87	11 23 9	5 Dogden Moss, north edge
65 64 87	11 23	5 Dogden Moss, north edge5 Dogden Moss, west section
65 64 87	11 23 9	 5 Dogden Moss, north edge 5 Dogden Moss, west section 3 Dowlaw Dean 4 Dowlaw Moss 0 Drakemire
65 64 87 86	11 23 9 15	 5 Dogden Moss, north edge 5 Dogden Moss, west section 3 Dowlaw Dean 4 Dowlaw Moss
65 64 87 86 86	11 23 9 15 1	 5 Dogden Moss, north edge 5 Dogden Moss, west section 3 Dowlaw Dean 4 Dowlaw Moss 0 Drakemire
65 64 87 86 86 96	11 23 9 15 1 5	 5 Dogden Moss, north edge 5 Dogden Moss, west section 3 Dowlaw Dean 4 Dowlaw Moss 0 Drakemire 0 Drill Plantation
 65 64 87 86 86 96 86 	11 23 9 15 1 5 14	 5 Dogden Moss, north edge 5 Dogden Moss, west section 3 Dowlaw Dean 4 Dowlaw Moss 0 Drakemire 0 Drill Plantation 3 Drone Moss 0 Dronshiel, east section
 65 64 87 86 86 96 86 75 	11 23 9 15 1 5 14 3	 5 Dogden Moss, north edge 5 Dogden Moss, west section 3 Dowlaw Dean 4 Dowlaw Moss 0 Drakemire 0 Drill Plantation 3 Drone Moss
 65 64 87 86 96 86 75 65 	11 23 9 15 1 5 14 3 17	 5 Dogden Moss, north edge 5 Dogden Moss, west section 3 Dowlaw Dean 4 Dowlaw Moss 0 Drakemire 0 Drill Plantation 3 Drone Moss 0 Dronshiel, east section 0 Dronshiel, west section 0 Drummonds-hall
 65 64 87 86 96 86 75 65 54 53 	11 23 9 15 1 5 14 3 17 5	 5 Dogden Moss, north edge 5 Dogden Moss, west section 3 Dowlaw Dean 4 Dowlaw Moss 0 Drakemire 0 Drill Plantation 3 Drone Moss 0 Dronshiel, east section 0 Dronshiel, west section 0 Drummonds-hall 0 Dryburgh
 65 64 87 86 96 86 75 65 54 53 66 	11 23 9 15 1 5 14 3 17 5 9 1	 5 Dogden Moss, north edge 5 Dogden Moss, west section 3 Dowlaw Dean 4 Dowlaw Moss 0 Drakemire 0 Drill Plantation 3 Drone Moss 0 Dronshiel, east section 0 Dronshiel, west section 0 Drummonds-hall 0 Dryburgh 0 Duddy Bank
 65 64 87 86 96 86 75 65 54 53 66 83 	11 23 9 15 1 5 14 3 17 5 9 1 3	 5 Dogden Moss, north edge 5 Dogden Moss, west section 3 Dowlaw Dean 4 Dowlaw Moss 0 Drakemire 0 Drill Plantation 3 Drone Moss 0 Dronshiel, east section 0 Dronshiel, west section 0 Drummonds-hall 0 Dryburgh 0 Duddy Bank 0 Dundock Wood
 65 64 87 86 86 96 86 75 65 54 53 66 83 76 	11 23 9 15 1 5 14 3 17 5 9 1 3 4	 5 Dogden Moss, north edge 5 Dogden Moss, west section 3 Dowlaw Dean 4 Dowlaw Moss 0 Drakemire 0 Drill Plantation 3 Drone Moss 0 Dronshiel, east section 0 Dronshiel, west section 0 Dronshiel, west section 0 Dryburgh 0 Duddy Bank 0 Dundock Wood 0 Dunglass Common
 65 64 87 86 96 86 75 65 54 53 66 83 	11 23 9 15 1 5 14 3 17 5 9 1 3	 5 Dogden Moss, north edge 5 Dogden Moss, west section 3 Dowlaw Dean 4 Dowlaw Moss 0 Drakemire 0 Drill Plantation 3 Drone Moss 0 Dronshiel, east section 0 Dronshiel, west section 0 Dronshiel, west section 0 Dryburgh 0 Duddy Bank 0 Dundock Wood 0 Dunglass Common 2 Dunglass Dean (VC 81 part, also
 65 64 87 86 86 75 65 54 53 66 83 76 77 	11 23 9 15 1 5 14 3 17 5 9 1 3 4 1	 5 Dogden Moss, north edge 5 Dogden Moss, west section 3 Dowlaw Dean 4 Dowlaw Moss 0 Drakemire 0 Drill Plantation 3 Drone Moss 0 Dronshiel, east section 0 Dronshiel, west section 0 Dronshiel, west section 0 Dryburgh 0 Duddy Bank 0 Dundock Wood 0 Dunglass Common 2 Dunglass Dean (VC 81 part, also VC 82)
 65 64 87 86 86 75 65 54 53 66 83 76 77 77 	11 23 9 15 1 5 14 3 17 5 9 1 3 4 1 3 4 1 3 3	 5 Dogden Moss, north edge 5 Dogden Moss, west section 3 Dowlaw Dean 4 Dowlaw Moss 0 Drakemire 0 Drill Plantation 3 Drone Moss 0 Dronshiel, east section 0 Dronshiel, west section 0 Dronshiel, west section 0 Dryburgh 0 Duddy Bank 0 Dundock Wood 0 Dunglass Common 2 Dunglass Dean (VC 81 part, also VC 82) 0 Dunglass Dean, near foot
 65 64 87 86 86 75 65 54 53 66 83 76 77 75 	11 23 9 15 1 5 14 3 17 5 9 1 3 4 1 3 4 1 1 3 4 1 1 1 3 4 1 1 1 3 1 1 1 1 1 1 1 1 1 1	 5 Dogden Moss, north edge 5 Dogden Moss, west section 3 Dowlaw Dean 4 Dowlaw Moss 0 Drakemire 0 Drill Plantation 3 Drone Moss 0 Dronshiel, east section 0 Dronshiel, west section 0 Dronshiel, west section 0 Dryburgh 0 Duddy Bank 0 Dundock Wood 0 Dunglass Common 2 Dunglass Dean (VC 81 part, also VC 82) 0 Dunglass Dean, near foot 0 Duns
 65 64 87 86 96 86 75 65 54 53 66 83 76 77 75 75 75 	11 23 9 15 14 3 17 5 9 1 3 4 1 3 4 1 1 3 4 1 1 1 3 4 1 1 1 3 1 1 1 1 1 1 1 1 1 1	 5 Dogden Moss, north edge 5 Dogden Moss, west section 3 Dowlaw Dean 4 Dowlaw Moss 0 Drakemire 0 Drill Plantation 3 Drone Moss 0 Dronshiel, east section 0 Dronshiel, west section 0 Dronshiel, west section 0 Dryburgh 0 Duddy Bank 0 Dundock Wood 0 Dunglass Common 2 Dunglass Dean (VC 81 part, also VC 82) 0 Dunglass Dean, near foot 0 Duns 2 Duns Castle
 65 64 87 86 86 75 65 54 53 66 83 76 77 75 76 	11 23 9 15 14 3 17 5 9 1 3 4 1 3 19 17 3	 5 Dogden Moss, north edge 5 Dogden Moss, west section 3 Dowlaw Dean 4 Dowlaw Moss 0 Drakemire 0 Drill Plantation 3 Drone Moss 0 Dronshiel, east section 0 Dronshiel, west section 0 Dryburgh 0 Duddy Bank 0 Dundock Wood 0 Dunglass Common 2 Dunglass Dean (VC 81 part, also VC 82) 0 Duns 2 Duns Castle 0 Dunter Law
65 64 87 86 96 86 75 65 54 53 66 83 76 77 75 76 65	11 23 9 15 14 3 17 5 14 3 17 5 9 1 3 4 1 3 4 1 3 4 1 1 3 4 1 1 3 4 1 1 3 4 1 1 3 1 1 1 3 4 1 1 1 5 1 1 1 5 1 1 1 5 1 1 1 5 1 1 1 5 1 1 1 5 1 1 1 5 1 1 1 5 1 1 1 1 5 1 1 1 1 1 1 1 1 1 1	 5 Dogden Moss, north edge 5 Dogden Moss, west section 3 Dowlaw Dean 4 Dowlaw Moss 0 Drakemire 0 Drill Plantation 3 Drone Moss 0 Dronshiel, east section 0 Dronshiel, west section 0 Dryburgh 0 Duddy Bank 0 Dundock Wood 0 Dunglass Common 2 Dunglass Dean (VC 81 part, also VC 82) 0 Dunglass Dean, near foot 0 Duns 2 Duns Castle 0 Dunter Law 2 Dye Water Cleughs
 65 64 87 86 86 75 65 54 53 66 83 76 77 75 76 	11 23 9 15 14 3 17 5 14 3 17 5 9 1 3 4 1 3 4 1 3 4 1 1 3 4 1 1 3 4 1 1 3 4 1 1 3 1 1 1 3 4 1 1 1 5 1 1 1 5 1 1 1 5 1 1 1 5 1 1 1 5 1 1 1 5 1 1 1 5 1 1 1 5 1 1 1 1 5 1 1 1 1 1 1 1 1 1 1	 5 Dogden Moss, north edge 5 Dogden Moss, west section 3 Dowlaw Dean 4 Dowlaw Moss 0 Drakemire 0 Drill Plantation 3 Drone Moss 0 Dronshiel, east section 0 Dronshiel, west section 0 Dronshiel, west section 0 Dryburgh 0 Duddy Bank 0 Dundock Wood 0 Dunglass Common 2 Dunglass Dean (VC 81 part, also VC 82) 0 Dunglass Dean, near foot 0 Duns 2 Duns Castle 0 Dunter Law 2 Dye Water Cleughs 1 Dye Water, Rathburne to
 65 64 87 86 96 86 75 65 53 66 83 76 77 75 76 65 65 	11 23 9 15 1 5 14 3 17 5 9 1 3 4 1 3 4 1 3 19 17 3 2 10	 5 Dogden Moss, north edge 5 Dogden Moss, west section 3 Dowlaw Dean 4 Dowlaw Moss 0 Drakemire 0 Drill Plantation 3 Drone Moss 0 Dronshiel, east section 0 Dronshiel, west section 0 Dronshiel, west section 0 Dryburgh 0 Duddy Bank 0 Dundock Wood 0 Dunglass Common 2 Dunglass Dean (VC 81 part, also VC 82) 0 Dunglass Dean, near foot 0 Duns 2 Duns Castle 0 Dunter Law 2 Dye Water Cleughs 1 Dye Water, Rathburne to Wrunklaw
65 64 87 86 86 96 75 65 53 66 83 76 77 75 76 65 65 55	11 23 9 15 14 3 17 5 9 1 3 4 1 3 4 1 3 19 17 3 2 10 12	 5 Dogden Moss, north edge 5 Dogden Moss, west section 3 Dowlaw Dean 4 Dowlaw Moss 0 Drakemire 0 Drill Plantation 3 Drone Moss 0 Dronshiel, east section 0 Dronshiel, east section 0 Dronshiel, west section 0 Dryburgh 0 Duddy Bank 0 Dundock Wood 0 Dunglass Common 2 Dunglass Dean (VC 81 part, also VC 82) 0 Dunglass Dean, near foot 0 Duns 2 Duns Castle 0 Dunter Law 2 Dye Water Cleughs 1 Dye Water, Rathburne to Wrunklaw 0 Dye Water, upper section
65 64 87 86 86 96 75 65 54 53 66 83 76 77 75 76 65 53 55 53	11 23 9 15 14 3 17 5 14 3 17 5 9 1 3 4 1 3 4 1 1 3 4 1 1 1 3 4 1 1 1 3 4 1 1 1 1 1 5 1 1 1 1 5 1 1 1 5 1 1 1 5 1 1 1 5 1 1 1 5 1 1 1 5 1 1 1 5 1 1 1 5 1 1 1 1 5 1 1 1 1 1 1 1 1 1 1	 5 Dogden Moss, north edge 5 Dogden Moss, west section 3 Dowlaw Dean 4 Dowlaw Moss 0 Drakemire 0 Drill Plantation 3 Drone Moss 0 Dronshiel, east section 0 Dronshiel, west section 0 Dryburgh 0 Duddy Bank 0 Dundock Wood 0 Dunglass Common 2 Dunglass Dean (VC 81 part, also VC 82) 0 Dunglass Dean, near foot 0 Duns 2 Duns Castle 0 Dunter Law 2 Dye Water, Rathburne to Wrunklaw 0 Dye Water, upper section 0 Earlston
65 64 87 86 86 96 75 65 54 53 66 83 76 77 75 75 65 53 55 53 55 53	11 23 9 15 1 5 14 3 17 5 9 1 3 4 1 3 4 1 3 4 1 1 3 4 1 1 3 4 1 1 3 4 1 1 3 4 1 1 3 4 1 1 3 1 1 1 3 4 1 1 1 3 4 1 1 1 3 4 1 1 1 3 4 1 1 1 3 4 1 1 1 1 1 1 1 1 1 1	 5 Dogden Moss, north edge 5 Dogden Moss, west section 3 Dowlaw Dean 4 Dowlaw Moss 0 Drakemire 0 Drill Plantation 3 Drone Moss 0 Dronshiel, east section 0 Dronshiel, west section 0 Dryburgh 0 Durdock Wood 0 Dunglass Common 2 Dunglass Dean (VC 81 part, also VC 82) 0 Dunglass Dean, near foot 0 Duns 2 Duns Castle 0 Dunter Law 2 Dye Water Cleughs 1 Dye Water, Rathburne to Wrunklaw 0 Dye Water, upper section 0 Earlston 1 Earnscleugh Water
65 64 87 86 86 96 75 54 53 66 83 76 77 75 76 65 53 55 53 55	11 23 9 15 14 3 17 5 14 3 17 5 9 1 3 4 1 3 4 1 1 3 4 1 1 1 3 4 1 1 1 3 4 1 1 1 1 1 5 1 1 1 1 5 1 1 1 5 1 1 1 5 1 1 1 5 1 1 1 5 1 1 1 5 1 1 1 5 1 1 1 5 1 1 1 1 5 1 1 1 1 1 1 1 1 1 1	 5 Dogden Moss, north edge 5 Dogden Moss, west section 3 Dowlaw Dean 4 Dowlaw Moss 0 Drakemire 0 Drill Plantation 3 Drone Moss 0 Dronshiel, east section 0 Dronshiel, west section 0 Dryburgh 0 Durdock Wood 0 Dunglass Common 2 Dunglass Dean (VC 81 part, also VC 82) 0 Dunglass Dean, near foot 0 Duns 2 Duns Castle 0 Dunter Law 2 Dye Water Cleughs 1 Dye Water, nupper section 0 Earlston 1 Earnscleugh Water

74	17	0	Eccles
74	18	0	Eccles Pools
	16	0	Eden Water
76			Edgar's Cleugh
54			Edgarhope Wood, Drummonds-hall
9 5			Edington Hill Covert
85			Edington Mill
83 76			Edmond's Dean, Bowshiel Dean
95 05			Edrington Castle, Cawderstanes
95			Edrington House
85			Edrom, Blanerne
76			Elba Wood
	15	_	Ellerburn Wood
-	2	-	Everett Moss
	8	_	Ewelairs
96	15		Eyemouth, Eyemouth Fort, Hairy
			Ness
96	22		Fancove Head
64	32	4	Fangrist Burn
64	1	0	Fans
87	8	4	Fast Castle
86	1	0	Fawcett Wood
74	25	0	Fernyrig, Paxton Wood, Crown
			Gorse
96	5	0	Feuarsmoor, Mileknowe and Drill
			Plantations, Longueville
83	2		Fireburnmill, Tweed near
94	3		Fishwick Mains, riverside below,
	e	U	St Thomas's Island
65	4	0	Flass Old Wood
96	17		Fleurs Dean, Linkim Kip
74	7		Flourishwalls Burn
	19		Fogo, Caldra
75	5		Foul Burn Bridge
95	15		Foulden
95 95			Foulden Braes
95 95	3 5		Foulden Dean
76	12		Frampath Burn
94 52	2		Frockham Brae, Horndean
53	6		Gaitheugh (Gateheugh)
75	13		Gavinton
63	17		Girrick, Blinkbonny
53	5		Gledswood
76	32		Glen Fin
76	17		Godscroft Wood
64	8	3	Gordon Bogs, central section,
			Gordon Moss SSSI
64	9	1	Gordon Bogs, central section,
			outwith SSSI
64	11	1	Gordon Bogs, east section, north of
			Lightfield
64	1	0	Gordon Bogs, west section, Fans
64	18		Gordon Community Woodland,
	-		north of old railway
64	17	1	Gordon Community Woodland,
-		-	south of old railway
			······································

64	14	1	Gordon Meadow
64	27	0	Gore Bridge, Middlemoor
86	23	1	Grange Plantation
86	2	1	Grantshouse
86	12	0	Green Wood, Houndwood
86	10		Greenburn Plantation
76	8	0	Greenhope Wood
64	31		Greenlaw Dean, main section
74	6		Greenlaw Dean Pond
75	1	2	Greenlaw Kaims and Burns, east
			section (Cleckinshaw)
65	14	2	Greenlaw Kaims and Burns, west
00		-	section
86	29	0	Greenlaw Knowe (Knowle)
74	7		Greenlaw Moor, Flourishwalls
<i>.</i>	,	-	Burn, Hule Moss, Kyles Hill
75	6	1	Greenlaw Moor, Kyles Hill, north
10	U	-	section
74	5	0	Greenlaw, Greenlaw Dean, lower
/ -	5	U	section
96	23	1	Gunsgreen
95	16		Habchester Fort, Ayton Hill
95 95	7		Hag Wood
<i>9</i> 6	15		Hairy Ness
53	13		Halidean Mill Moss
64	22		Halliburton, Blackadder Water
04	<u> </u>	4	
75	0	Δ	near Hordona Hill
	9 3		Hardens Hill
			Harecleugh Forest
64	15		Hareford Burn
64 (2	25		Hareheugh Craigs (part NT63)
63	21		Hareheugh Craigs (see NT64)
64	26	2	
\mathbf{C}	~~	•	(part NT63)
63	22	2	Hareheugh Craigs, craig near (see
	1.4	0	NT64)
75	14		Harelaw Craigs
86	13		Harly Darlies
45	4		Hartside
45	2		Hartside Forestry
74	13		Hassington Wood
45	10		Headshaw Burn
45	8		Headshaw Haugh
75	10		Hells Cleugh
75	12		Hen Toe Bog (part NT76)
76	10		Hen Toe Bog (see NT75)
76	14		Hen Toe Bridge
76	30		Heriot Water
64	20		Hexpathdean, lower section
64	21		Hexpathdean, upper section
95	21		Hilton Bay
66	3	0	Hinds Cleugh
84	7		Hirsel Lake
84	9		Hirsel Law, crossroads near
84	8		Hirsel Woods
84	6	1	Hirsel, The

75	22	2 Hoardweel
76	6	1 Hoprigshiels Wood
94	2	1 Horndean
74	24	1 Horse Bog
65	8	3 Horseupcleugh
86	12	0 Houndwood
86	18	0 Houndwood House
66	7	0 Howbog
86	17	0 Howburn
75	16	0 Howe Burn, lower section
74	12	1 Howe Burn, upper section
86	6	1 Howpark Burn
74	7	2 Hule Moss
74	2	1 Hume Castle
74	3	2 Hume Craigs, east section
64	29	0 /
74	1	3 Hume Mill
64	4	0 Huntly Wood
95	2	0 Hutton
95	6	0 Hutton Bridge
64	7	0 Jordanlaw Moss
54	6	0 Kedslie
85	6	0 Kelloe Bridge
85	8	1 Kelloe, Blackadder Mount,
		Allanbank
55	3	1 Kelphope Burn
75	2	0 Kettleshiel Burn
96	16	3 Killiedraught Bay
66	2	3 Killmade Burn, Rough Cleugh (VC
		81 part, also VC 82)
85	1	0 Kimmerghame
75	6	1 Kyles Hill, north section
74	7	2 Kyles Hill, south section
84	18	1 Ladykirk House, near
84	19	3 Ladykirk, Blount Bank
74	9	0 Lambden Burn
95	18	3 Lamberton Moor
95	19	0 Lamberton Shiels
95	21	5 Lamberton Shiels, shore below,
		Hilton Bay, Catcairn Bushes
95	22	0 Lamberton Toll
95	20	3 Lamberton Undercliff
95	14	1 Lambsmill Burn, Edrington House
56	1	2 Lammerlaw Burn, Crib Law,
	• •	north section
76	29	0 Landsend Wood
86	7	0 Langstruther Bog
75	11	0 Langton Edge
75	8	4 Langtonlees
87	5	3 Lansey Bank, Midden Craig
54	3	0 Lauder
54	2	2 Lauder Burn
54	1	1 Lauder Common, east section,
		Muircleugh
44	1	1 Lauder Common, west section
76	16	1 Laughing Law

305

85	20	1 Lazybeds Plantation
53	2	1 Leaderfoot to above Redpath,
		Leader Water
83	6	0 Lees Haugh
83	5	0 Lees, The
	14	0 Legerwood Pond
74	22	0 Leitholm
	22	0 Lemington Dean
	14	0 Lennel, Charley's Brae
64	12	1 Lightfield Moor, south of
-		Lightfield
96	17	3 Linkim Kip
	18	3 Linkim Shore, Yellow Craig
96		1 Linthill, Ale Water near, Little
		Dean
74	11	1 Lintmill Bridge
84	1	1 Lithtillum Loch
84	2	0 Lithtillum Wood
96	13	
	5	2 Little Dod, Eye Water below
56	3	
	10	5
63		2 Little Thairn
73	2	0 Lochton, River Tweed
	- 19	4 Long Moss, Coldingham Common
65		0 Longformacus
65	16	0 Longformacus Strip
45	6	5 Longmuir Moss (VC 81 part, also
10	v	VC 83)
96	5	0 Longueville
	21	
	27	
	20	
86	24	0 Lumsdaine Moor
63	19	0 Lurgie Craigs
63	18	3 Lurgie Loch
63	3	0 Magalenehall, Tweedside near
85	2	0 Manderston
74	12	1 Marchmont, Howe Burn, upper
		section
85	3	0 Marden
64	19	0 Meikle Harelaw
56	3	0 Meikle Says Law, Little Says Law
63	14	1 Mellerstain Policies, Eden Water
63	1	1 Mertoun Bridge, Tweedside west
		of
63	2	0 Mertoun House, Tweedside near
87	5	3 Midden Craig
64	27	0 Middlemoor
85	5	0 Middlestots Pond
96	5	0 Mileknowe Plantation
96	4	1 Millar's Moss
84	17	1 Milne Graden
63	13	1 Mincie Moss
95	17	0 Mordington House
	-	0

			•		
84	12	0	Morningbank		

76	13	0 Mountjoy Wood
45	9	0 Mountmill Burn
85	6	0 Mouth Bridge, Kelloe Bridge
63	15	2 Muckle Thairn, Little Thairn
54	1	1 Muircleugh
63	20	0 Nenthorn Bridge, Stichill Bridge
63	16	0 Nenthorn House
73	1	2 Newton Don
84	15	0 Newton Quarry
85	11	1 Ninewells
75	23	0 Nisbet Hill
96	7	1 Northfield
65	7	1 Nuns' Bank
87	1	1 Old Cambus Quarry
86	4	1 Old Cambus Townhead
86	9	0 Old Cambus Wood
96	14	1 Old Linthill, Ale Water, Eye Water
85	14	0 Old Pistol Plantation
45	11	0 Oxton
95	11	0 Paxton
95	9	2 Paxton House
74	25	0 Paxton Wood
77	8	2 Pease Bay, Ewelairs
77	7	0 Pease Dean, escarpment and burn
		foot grassland
77	6	3 Pease Dean, lower section, Tower
		Dean, lower section
76	33	4 Pease Dean, upper section,
		Penmanshiel Wood
86	7	0 Penmanshiel Moor, Langstruther
		Bog, Broad Bog
86	9	0 Penmanshiel Moss, Old Cambus
		Wood
96	10	5 Petticowick
54	15	2 Pickie Moss
86	23	1 Press Castle, Grange Plantation
75	25	0 Preston
75	20	1 Preston Bridge
54	13	1 Pyatshaw Meadow, by Brunta
		Burn, Blythe Water
76	29	0 Quixwood Moor, Landsend Wood,
		Eye Water
63	11	0 Racecourse Plantation
87	6	3 Rammel Cove
77	4	3 Ramsheugh Bay, Reed Point
65	10	1 Rathburne, Dye Water
65	12	2 Rathburne, Watch Water
45	5	2 Raughty Burn
86	3	1 Redclues Cleugh
87	4	3 Redheugh
53	7	0 Redpath Dean
53	12	3 Redpath Moss (part NT63)
63	10	3 Redpath Moss (see NT53)
53	2	1 Redpath, Leader Water
77	4	3 Reed Point
86	25	0 Reston

86	34	0	Reston Sand Quarry
76	22	3	Retreat Wood
56	2	0	Rotten Cleugh
66	2	3	Rough Cleugh
84	4	2	Rough Haugh, Wylie Cleugh
86	28	3	Rough Heugh
76	7	0	Roughside Wood
74	10	0	Rowchester House
64	30	2	Rumbleton Burn (part NT74)
74	4	1	Rumbleton Burn (see NT64)
53	10	1,	Scott's View
76	9	0	Scrogie Wood
55	10	0	Seenes Law
76	19	3	Shannabank Wood
64	6	1	Sheriffmoor Plantation
87	3	3	Siccar Point
86	26		Silverwells
86	30	0	Silverwells Dean
74	16	1	Sisterpath
66	7	0	Smiddyhill, Howbog
55	5		Soonhope Burn, lower section
55	6		Soonhope Burn, upper section
64	3		Spottiswoode Loch
73	3		Springhill, River Tweed
96	10		St Abbs Head NNR, Petticowick
96	9		St Abbs Head NNR, St Abbs Head
96	8		St Abbs Head NNR, Starney Bay
96	7		St Abbs Village, Northfield
66	5		St Agnes, Whiteadder near
87	2		St Helen's Church, below
94	3		St Thomas's Island
63	20		Stichill Bridge
84	11		Swinton
84	5		Swinton House
87	7		Telegraph Hill
84	6		The Hirsel
83	5		The Lees
54	4	0 '	Thirlestane Castle

45	3	3	Threeburnford, nameless burn
			near
95	12	2	Tibbie Fowler's Glen, Witches
			Cleugh
76	34	3	Tower Dean, upper section
65	7	1	Trottingshaw, Nuns' Bank
84	16	1	Tweedmill
95	8	2	Union Bridge
96	1	0	Victoria Bridge, Eye Water
65	9	1	Watch Water Reservoir
65	12	2	Watch Water, Rathburne to
			Watch Water Reservoir
65	6		Watch Water, upper section
96	11		West in Thirle, Broadhaven Bay
86	38	-	West Loch
56	4	2	Wester Black Burn
86	32	1	Westerside
86	33	2	Westerside Dean
55	7		Whalplaw Burn, lower section
55	8		Whalplaw Burn, upper section
55	11		Wheel Burn, Blythe Water
95	1		Whinfield Airfield, east section
	21		Whinfield Airfield, west section
	25	-	White Gate Wood
85	16	1	Whitehall
96	2		Whitfield Wood, Ale Water
44	2		Whitlaw, above
63	6		Whitrig Bog
54	9	1	Whitslaid
85	13	0	Whitsome
76	23		Wild Wood
86	6	1	Winding Burn, Howpark Burn
95	12		Witches Cleugh
74	8	0	Woodheads Strip, Blaeberry
			Plantation
65	10	-	Wrunklaw
84	4		Wylie Cleugh
96	18	3	Yellow Craig

Index of Hectads

GR	Hectad	Мар	Descr -iption	Site Register
NT44	Whitlaw	16	39	39
NT45	Oxton	17	40	42
NT46	Kelphope Rig	-	47	-
NT53	Earlston	18	47	49
NT54	Lauder	19	57	59
NT55	Carfraemill	20	65	67
NT56	Meikle Says Law	21	74	75
NT63	Mertoun	22	78	81
NT64	Gordon	23	91	96
NT65	Longformacus	24	113	116
NT66	Cranshaws	25	125	126
NT73	Birgham	26	129	130
NT74	Greenlaw	27	134	137
NT75	Duns	28	146	149
NT76	Abbey St Bathans	29	160	163
NT77	Cockburnspath	30	175	177
NT83	Coldstream	31	184	186
NT84	Swinton	32	191	194
NT85	Chirnside	33	206	209
NT86	Grantshouse	34	218	222
NT87	Dowlaw	35	237	239
NT94	Fishwick	36	245	245
NT95	Paxton	37	248	252
NT96	Eyemouth	38	263	268